

CRAWFORDSVILLE DISTRICT PUB LIB  
3 8721 82600 7756

ASSESSOR'S PLAT BOOK  
1932  
*Brown.* Twp.  
MONTGOMERY COUNTY

RL  
912.77248  
Ass  
1932

Last Name	First Name	Page Number
Aetna Life Ins Co		10, 12, 72, 74, 92, 94, 98, 100, 102, 112
Allen	John C	42
Allen	Kate J	18
Armstrong	A L	26
Ashby	Eugene C	2
Bacon	Lou T	98
Baker	Albert	76
Baker	Clarence & Rebecca	100
Ball	Thomas Z & Myrtle M	108
Bankers Trust Co		92
Barr	Emma F	98
Bayless	Anna Gertrude	42
Bayless	Inez	42
Bayless	L H	14
Bayless	Nelson & Margaret	42
Bean	Basil	112
Beeson	John F	28
Beeson	John F & Winnie D	28, 30
Beeson	John H	42
Blake	Gilbert & T J	36, 86
Blaydes	Roy & Mildred E	98
Bowers	Carl E & Icy F	48
Boyd	Romolus	52, 54
Boyland	Catherine E Est	42
Boyland	Dora	42
Boyland	Jessie	42
Branson	Enoch A	50
Branson	Minerva & Wilbur	42
Brawn	Henriette	98
Bridges	Margaret	66
Brooks	Elnor F	42
Brooks	George S & Fern O	106
Brown	Columbus	42
Brown	Milton & James	42
Brown	William J	104
Browning	George T	2
Brown's Valley Bank		42
Brush	Annie E	58, 64
Budd	Fannie S	50
Burford	J M & Charlotte B	92
Burnam	Lenard G	88
Buroff	Rufus D	56
Busenbark	Frank	52
Busenbark	Lilie	2
Busenbark	Robert C	2
Busenbark	William W	4
Caldwell	William C & Miriam E	70
Campbell	Chas W	100, 104, 106
Canine	A M & Robert L	84
Canine	Edwin N	34, 36
Canine	George W	14
Canine	Mertie	10
Canine	Ollie R & Cinderella L	112
Canine	Tude	16, 84
Canine	Tude & M E	16
Canine	William Russell, Kenneth Fee, Mayme L	10
Carrington	Myrtle E	42
Carrington	Nancy E	42
Carroll	John A & Ladoska L	8, 10
Chamness	Nannie	44
Chevront	Chas E & Sarah C	30
Childers	Leland G	110
Clark	Maggie M	2
Claypool	Melvel L	74, 114
Clore	Doran & Wife	104
Clore	Lucinda	88
Clouser	Forest J & Rosa M	18
Connor	F & M A	38, 96
Coons	Francis J & Nancy E	2
Coons	Harry	10
Coons	Harry & Dorphy S	10
Coons	Harry A & Dorpha S	88

Cornell	Benj & Bertha E	42
Cotton	William & Martha J	98
Crutchfield	Harry A	38
Crutchfield	J R & M E	38
Davis	Harry	6
Davis	Harry T	4
Davis	Harry T & Mary G	6, 8
Davis	Jennie Life Est	44
Davis	Margery	28, 30
Davis	Thomas J	42
Deer	Albert M	34
Deer	George W	64, 66, 86, 88, 94, 96
Deer	Stephen E & Frances	42, 44
Deitrick	Wm A Hrs	110, 112
Dewey	Davis S	34
Dickens	A L & Edna B	10, 16
Dillman	Garrie L	86
Doyle	Farmer	2
Doyle	J E	4
Dryer	Chas A	78, 80
Durham	Sarah	92
Easterday	Samuel & Jennie	16
Eggers	Bertha	14, 16
English	Burton	52, 54
Etter	L B	90, 92
Evans	Alfred C	106
Evans	Henry	70
Fairfield	Sarah Ann	30
Farmers, Merchants, & Clements Trust Co		2
Farrier	Arird	104
Ferrell	Martha A	42
Fisher	Christopher C	8
Fisher	Josephine Et Al	114
Flannigan	Henry A & Comiola F	72
Foster	Harry L & Et Al	38
Foster	J H & M	42
Foster	James T Estate	38
Foster	Susan M	38
Foxworthy	Daniel G	46
Frame	Ethel	6
Franklin	Cecil D & Sophia E	44
Fudge	Harvey Foster & Gladys Fisher F	96
Fullenwider	H N	58
Fullenwider	Samuel W & M E	104, 106
Fullenwider	Wm G	40
Fullenwider	Wm Glenn	58
Fulwider	Walter A	90
Galey	Fassie	42
Galey	Homer M	42
Galey	James H	68, 70
Galey	Nellie	42
Garland Dell Mineral Springs Ass.		78, 80, 82, 84, 88
Gilliland	John W	106
Glenn	William T	86
Glover	Robert J	108
Goff	Dewey	54
Goff	John W	50
Goff	Laura E	50
Gohl	Violetta Olive	30
Gooding	Ephie	2
Goodwin	Zona G	54
Gott	William T	86
Grimes	James A	20
Grimes	Samuel G & Ora	44
Hall	T Y	6
Hall	William J & Mary E	14, 16
Hallet	H P	76, 82
Hardee	James & Elizabeth	42
Hardee	Leroy V & Ethel R	42
Harding	William S	14
Harris	Mary A	44
Hartle	Orrin L	34
Hasselman	Frank G	74, 76, 82, 84

Hasselmann	Lawrence S	74
Henry	Ephriam	36
Heslar	Chas S	104
Hester	Ethel	54
Hester	Floyd L	98
Hester	Frank W	54
Hester	John H & Ida J	50
Hiatt	Anna A	26
Hicks	Samuel & Elizabeth	18
Highbank	Merton	106
Himes	George M	50
Hite	James O & Anna	24
Hite	Joseph	22
Hite	Joseph & Abigail	26, 28
Hodgkin	Chas V & Martha J	40
Hodgkin	Edward F & Myrtle	38
Hodgkin	Robert H	90
Hostetler	Elizabeth	62, 108
Hostetler	R C	60
Hume	Chas & John Samuel	80
Hunt	John E & Alice	30
Hunt	Samuel	30, 32
Irons	Elmer A & Jennie E	38
Jacks	Bruce	106
Jackson	George A	10, 42
Jarvis	Claude & Leona	64
Jarvis	Edith	96
Jarvis	Eliz & M	106
Jarvis	William	62
Jarvis	William M	108
Jefferies	Chas A	42
Johnson	Alice E	48
Johnson	Edna	4
Johnson	Louise M	22
Johnson	Mary S, Frank, & Mattie B	26
Jolly	Belford A	54
Jolly	Carl E	54
Jolly	Ross B	54
Jones	Oliver M	54
Kenaston	George F	102
Kent	Oscar E & Ailsa F	50, 72
Kidd	William H & Flossie	44
Kirkpatrick	Wesley O	104
Kleiser	Louisa	62
Knoll	Henry F & Kitty J	8
Kolling	Ott	106
Kritz	Chas S	64
LaFollette	George Rushton	98, 108
Lakeview Hospital Assoc of Danville		14
Lamson	Earl E	98
Lamson	Jennie	98
Landers	Chris	26
Laughlin	Logan	40, 42, 58
Lawrence	Edward	18
Lawrence	Mary Fern	18
Leavensworth	Clarence E & Anna C	112
Lee	John F	98
Lee	W L & Anna M	8
Leighty	Everett, Walter, & Ivan	72
Leins	Albert	12, 14, 74
Leland	F & Pearl B	22
Loman	George H	36
Loman	George H & M	36
Longnecker	W E & Ida	18
Loudermill	Hubert C & Ferrol D	108
Louisville Joint Stock & Land Bank		6, 20, 98, 108
Lucas	Nannie	34, 36
Lydick	Claude M & Wife	46
Lydick	Laura B	56
Lydick	W C	46
Maris	James D	14, 16
Mason	Frank B	20
Mason	Walter B	96

McAllister	Bertha	108
McCabe	Chas M	16
McCarthy	G Henry	98
McClellan	Ernest S & Lulu B	20
McGaughey	Arthur	40
McGaughey	Ernest G	50, 52
McGaughey	H G & Martha	62
McGaughey	Walter	56, 58
McMains	Jesse & Sarah	106
Mikels	Chas W	42
Miles	Andy	98
Miles	Andy & Mary L	98
Miles	Grant	8, 110
Miles	Harry & Hazel	6
Miles	Henry V & Marie	108
Miles	Homer & Clara Mae	12
Miles	James S & Sallie	22
Miles	Ruben H	42
Miller	Hervey	20
Miller	Robert E & Zela I	44, 54
Milligan	Chas A & E T	60
Milligan	Chas A & E T & John V S	64, 108
Milligan	Elva	28
Milligan	George	84
Milligan	J M & Ruby A	98
Milligan	John V S	64, 108
Milligan	William & Eva	60
Milligan	Wm & Eva	98, 108
Mitchell	Jesse	92
Monroe	Zura E & Jessie	36
Moody	Frances B	42
Moore	Harriet	80, 82
Moore	R L	82
Mooreland	Mary C	66
Moser	Mary M	94
Moser	Osmer G	60, 62
Motter	Eva P	42
Munns	Mabel C	70, 72
Murphy	James	54
Myers	Edward D & Lena	14
Neier	Chas V	44
Niren	John S & Sarah E	48
O'Conner	M & M N	18
Oldshue	John L	96, 98
Oldshue	John L & Mary W	96, 98
Owens	Isaac & Lou	110
Patton	Clyde A	44
Patton	Harry K & Julia F	32
Patton	Josiah & Fern	46
Paxton	Mary	110
Payne	Elsie Catherine	44
Peck	Laura B & William E	40
Peck	William E	40, 58
Penn	Lafayette	24, 26
Penn	Walter	56
Penn	Walter & Ruth	56
Perkins	Carl H	56
Peterman	C C	14, 74, 84
Petty	Zua S Miller	40, 44
Phillips	Lewis S	58, 64
Pierce	Henry S	112
Pierce	Lizzie May	10, 112
Pitts	George Edgar	56, 58, 64, 66
Pointer	Paris & Dean	70
Porter	Stephen	10, 12
Porter	Stephen W & Una	14
Priebe	August	14, 16
Priebe	Samuel	14
Prudential Ins Co of A		72
Quinby	Emma J	2
Rankin	Ellen D	14, 36
Rankin	Jos D & Ellen D	108
Redden	Anna	30, 32

Reeves	Andrew N	22, 28
Reeves	H C	48
Reeves	Lena M	48
Reynolds	David A	34
Reynolds	John W	34, 44
Rice	Albert	20
Rice	Emma G	106
Rice	John H	106
Rice	Thomas W	110, 114
Rivers	Otto	70
Robertson	Thos A	106
Robinson	Homer T & Lottie E	104
Rogers	Charlie V	44
Rogers	Elmer J & Katie B	8
Rogers	Fred & B F	10
Rudy	Florence M	66
Rush	Churchill C & Eliz	2
Rush	Elizabeth	112
Rusk	Carl A	44, 54
Rusk	John H & P	44, 54
Rusk	John T & Monna M	16
Russell	Mandy	2
Russellville	Bank	64
Saylor	F M	24, 26, 28
Saylor	F M & America	48
Saylor	Hubert	26
Saylor	Solmon & Pearl P	46
Saylor	Walter	26, 28, 48
Scott	Abraham L	112
Seitz	Henry & R	98
Sennett	William T	68
Servies	Emma F	50
Seyhold	Maurice & Mary	68
Shannon	Donald A & John F	72
Shannon	Nellie Et Al	72
Simms	Lulu	98
Simms	Wm A & Lulu	98
Skinner	Mary J D	28, 30
Skinner	Rebecca A D	28, 30
Slavens	Stella May	108
Smith	Alfred	110
Smith	Chas E	50
Smith	Howard	66
Smith	Walter	50, 52
Spencer	Earl E & B Shirley	46, 48, 50, 52
Spencer	Mary Drew & Wilbur A	38, 96
Srader	Morton E	70
Starnes	Mont V	44
Starnes	Versie S	44
Steel	Elsie M	24
Steel	Frank M & Elsie M	24
Stines	Leslie J & Mattie	20
Straughan	Robert S	72
Straughan	Robert S & Mary	72
Summers	Harry A & Russell O	68
Sutherlin	Pearl	44
Sutherlin	Pearl I	64, 66
Swindler	Albert	44, 46
Swindler	Mary E	24
Symmes	Sam D	14
Tash	Albert & Anna L	14
Taylor	Chas W & Mary E	44
Taylor	Walter & Myrtle E	44
Taylor	Walter C	46
The Connecticut Mutual Life Ins Co		100
The Federal Land Bank of Louisville		100
The Mutual Benefit Life Ins Co		32, 54, 88, 94
Thompson	A E & E	16
Thompson	Frank B	60
Todd	Carl Et Al	44
Todd	George W	32
Todd	Henry T	44
Trout	Roy B & Ottie	98

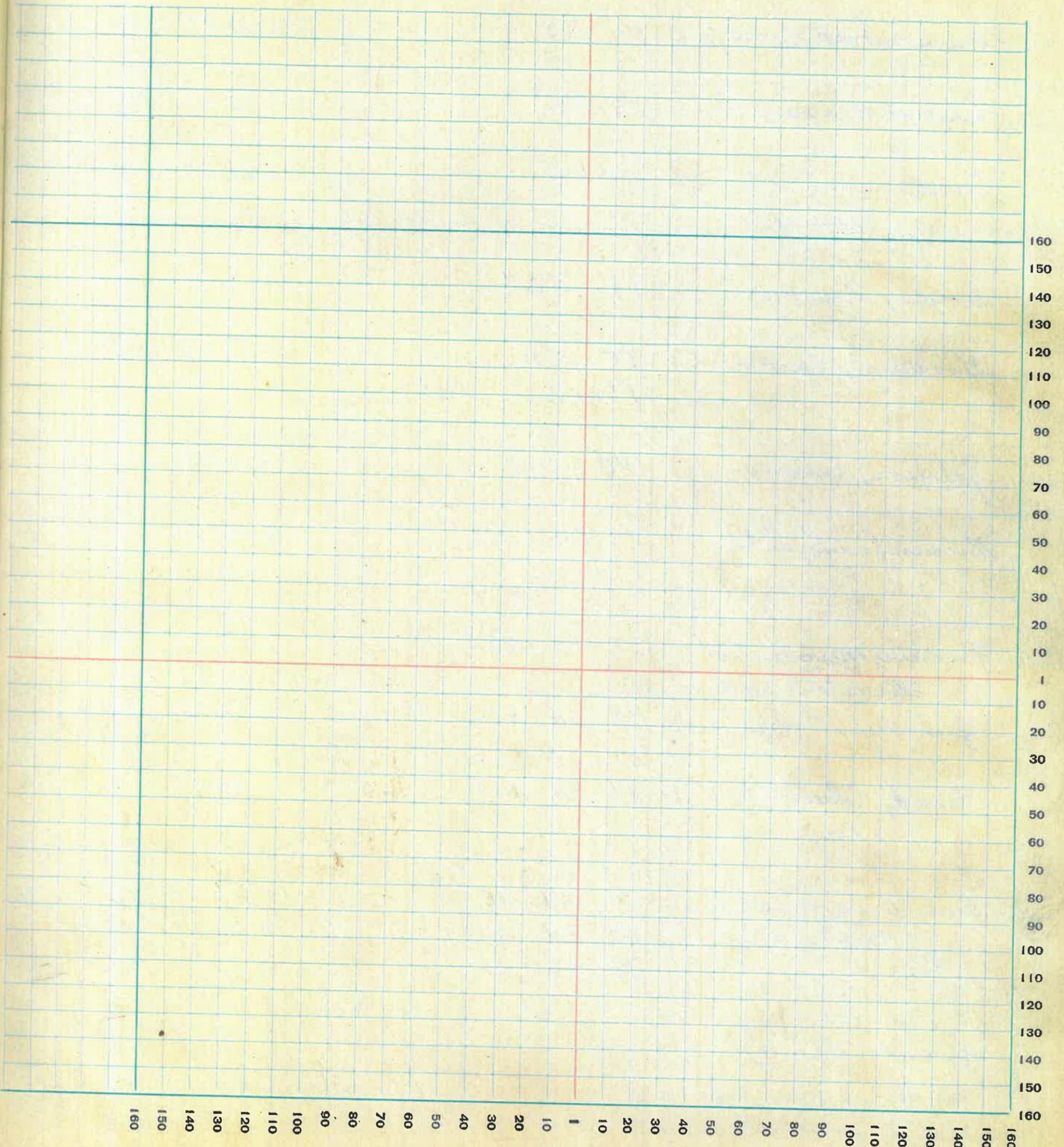
VanCleave	Anna M	22, 24
VanCleave	Basil & Anna E	2
VanCleave	Effie, Alma, Lina, & Alice	4
VanCleave	James A	24
VanCleave	Laura J	40
VanCleave	Mary & Roy J	26
Vancleave	Matilda E	44
Voris	Samuel	6
Watson	Nina J	110, 112
Whelchel	Raymond, Paul, & Kittie	34, 36
White	Andrew P	60
White	David E	6
Whitecotton	William & Lizzie	16
Whitehead	William & Grace	58
Whitson	Raymond L	106
Whittington	James L	12, 14
Whittington	Lucy Ellen	12, 110
Wilkinson	Blanche	44
Wilkinson	Emmons F	56, 58
Wilson	Bery & Hazel	18
Zackery	Harmon A & Cordelia	106

SECTION No. \_\_\_\_\_

Congressional Township No. \_\_\_\_\_, R. \_\_\_\_\_

*Brown 75-*

SCALE: Forty rods to an inch, or ten rods to a space, Congress Land, which is one mile square for a section.  
Number of acres in this section, according to United States Survey, \_\_\_\_\_





# MONTGOMERY COUNTY, INDIANA, 1932

 Assessor's Plat-Book for Brown

Township No. \_\_\_\_\_

PT. WAYNE FIG. CO. PT. WAYNE, IND.

NAMES OF OWNERS	Number on Plat	DESCRIPTION	Section	Township	Range	Acres	Hundredths	Value of Lands	Value of Improvements	Value of Lands and Improvements
Ashby, Eugene C.	1	Pt EH NE <sup>4</sup>	1	17	5	25	60	150	210	
Browning, George J.	2	Pt SH				88	4000	1150	5150	
Busenbark, Robert C.	3	Pt NH				198	09	7900	1500	9400
Clark, Maggie M.	4	Pt NE <sup>4</sup>				3	26	190	450	640
Coons, Francis J. & Nancy E.	5	Pt EH				56	85	2600	900	3500
Doyle, Frances	6	Pt SW <sup>4</sup>				67	2600	670	3270	
Gooding, Ephie	7	Pt SH Pt WH SW <sup>4</sup>				38	89	1670	1300	2970
						30	930		930	
Johnson, Edna	8	Pt SW <sup>4</sup>				52	1980	670	2650	
Bisenbark, Lillie Mary	9	Pt EH NE <sup>4</sup>				2	05	110		110
Farmers, Merchants & Clemente Trust Co.	10	Pt EH NE <sup>4</sup>				32	67	80	450	530
Quinley, Emma J.	11	Pt EH NE <sup>4</sup>				25	80	520	600	
Rush, Churchill C. & Eliz.	12	Pt EH NE <sup>4</sup>				25	80	450	530	
Van Cleave, Basil & Anna E.	13	Pt WH NE <sup>4</sup> Pt EH NE <sup>4</sup> Pt EH NE <sup>4</sup>				18	69	1350	400	1750
						6	60			
						3				
Russell, Maudy	14					18	10	20	30	



# MONTGOMERY COUNTY, INDIANA, 1932

Assessor's Plat-Book for Brown Township No. \_\_\_\_\_

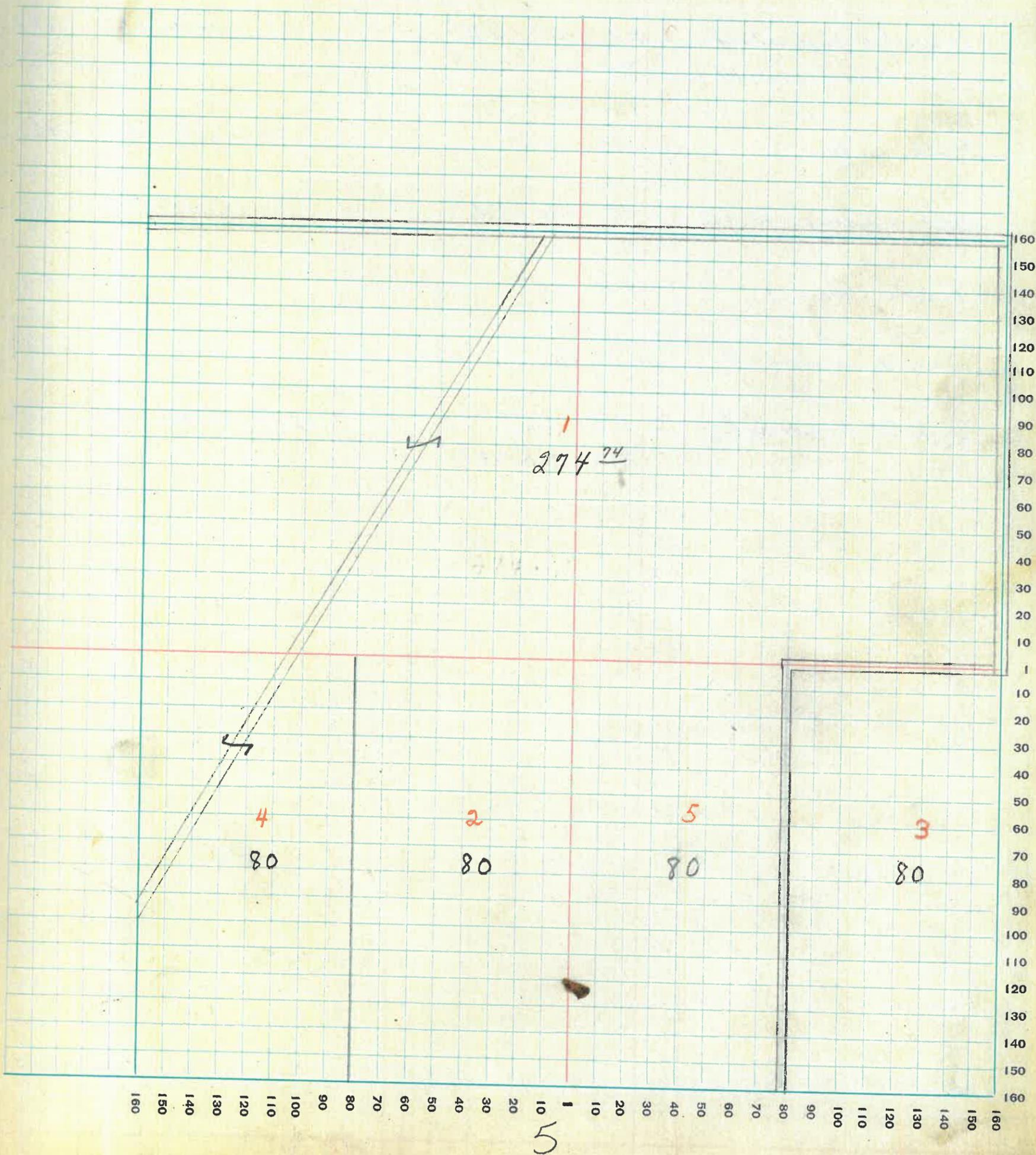
PT. WAYNE FIG. CO. PT. WAYNE, IND.

NAMES OF OWNERS	Number on Plat	DESCRIPTION	Section	Township	Range	Acres	Hundredths	Value of Lands	Value of Improvements	Value of Lands and Improvements
Busenbark, William W.	1	Pt NH	2	17	5	274	72	11540	1200	12740
Doyle, J. E.	2	Pt EH SW <sup>4</sup>				80		3360	800	4160
		Pt								
Johnson, Edna	3	Pt EH SE <sup>4</sup>				80		3200	220	3420
Davis, Harry J.	4	WH SW <sup>4</sup>				80		3200	400	3600
Van Cleave, Effie, Alma, Lina & Alice	5	WH SE <sup>4</sup>				80		3450	1000	4450

SECTION No. 2

Congressional Township No. 17, R. 5

SCALE: Forty rods to an inch, or ten rods to a space, Congress Land, which is one mile square for a section.  
Number of acres in this section, according to United States Survey, \_\_\_\_\_



# MONTGOMERY COUNTY, INDIANA, 1932

Assessor's Plat-Book for Brown Township No. \_\_\_\_\_

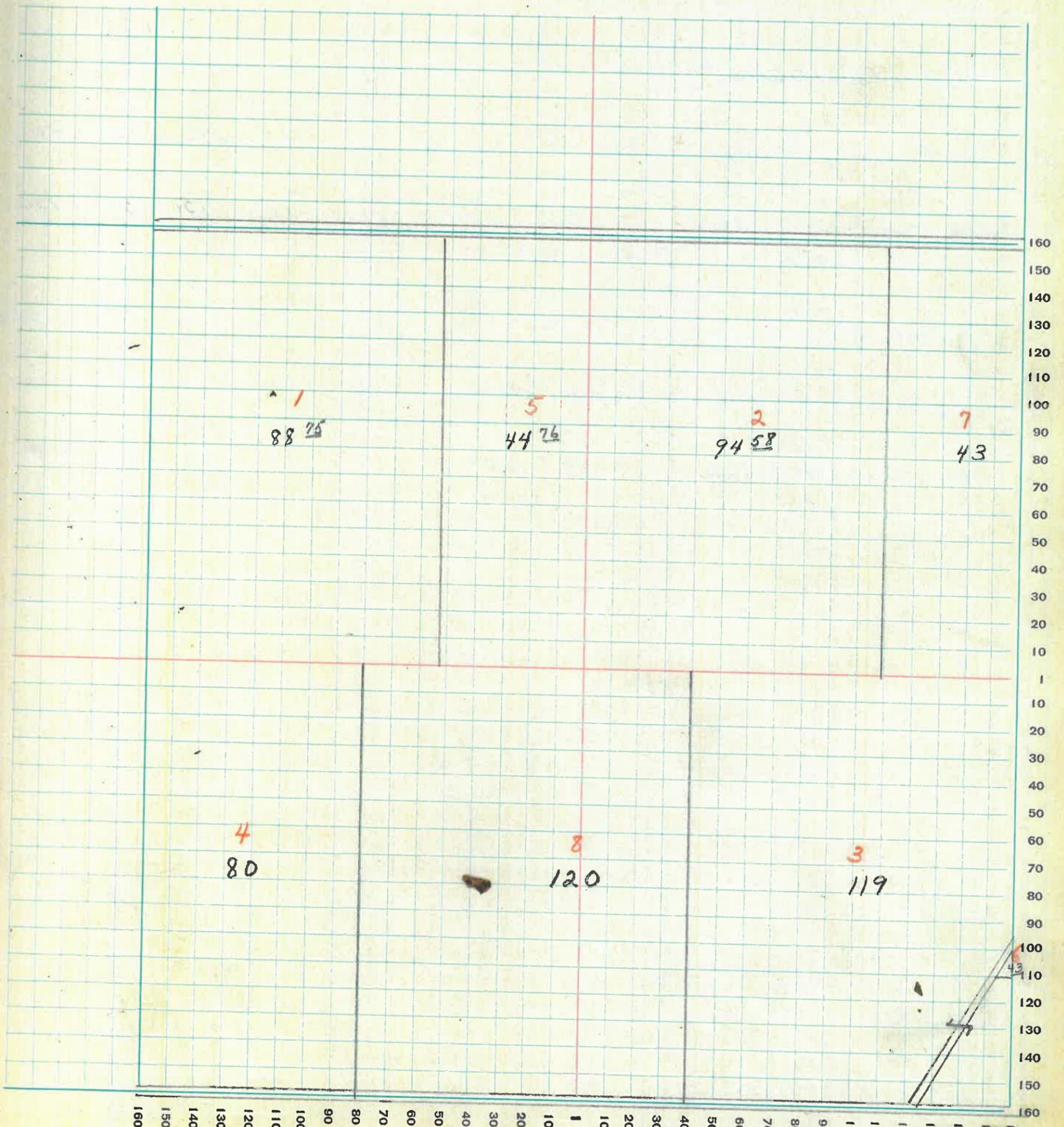
PT. WAYNE PLAT. CO. PT. WAYNE, IND.

NAMES OF OWNERS	Number on Plat	DESCRIPTION	Section	Township	Range	Acres	Hundredths	Value of Lands	Value of Improvements	Value of Lands and Improvements
David, Harry J. + Mary L.	1	Pt NW <sup>4</sup>	3	17	5	88	75	3200	1000	4200
Frame, Ethel	2	Pt NE <sup>4</sup>				94	58	3500	550	4050
Louisville Joint Stock + Land Bank	3	EH SW <sup>4</sup> SW <sup>4</sup> Pt EH SE <sup>4</sup> Pt EH SW <sup>4</sup>				119		4550	650	5200
Hall, J. Y.	4	WH SE <sup>4</sup>				80		2950	450	3400
Miles, Harry + Hazel	5	Pt EH NW <sup>4</sup>				44	76	1650	750	2400
David, Harry	6	EH SE <sup>4</sup>				43	20			20
Voris, Samuel	7	Pt EH NE <sup>4</sup>				43		1800	950	2750
White, David E.	8	EH SW <sup>4</sup> WH WH SE <sup>4</sup>				120		4300	750	5050

SECTION No. 3

Congressional Township No. 12, R. 5

SCALE: Forty rods to an inch, or ten rods to a space, Congress Land, which is one mile square for a section.  
Number of acres in this section, according to United States Survey, \_\_\_\_\_



7

# MONTGOMERY COUNTY, INDIANA, 1932

Assessor's Plat-Book for Brown Township No. \_\_\_\_\_

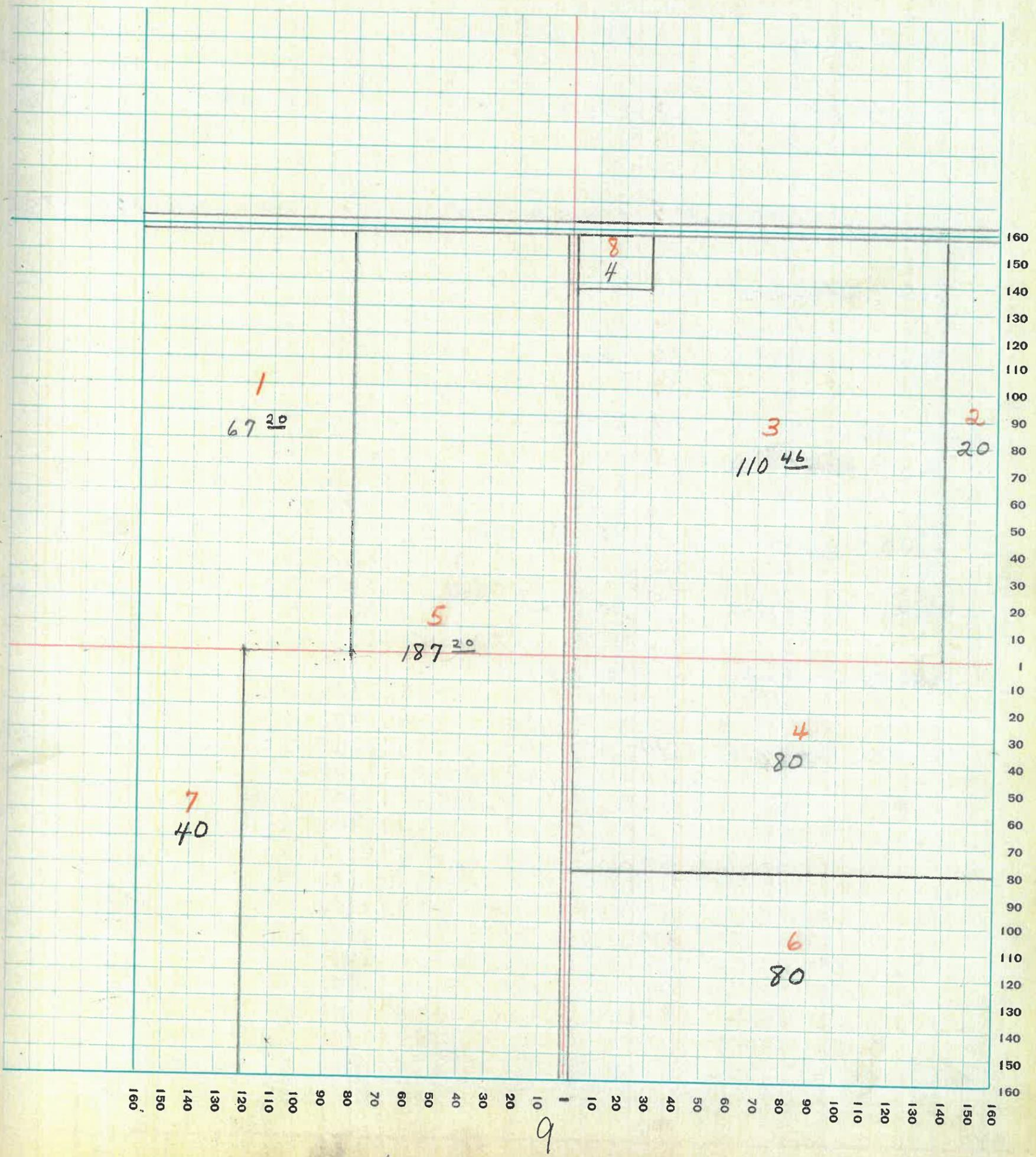
PT. WAYNE FIG. CO. PT. WAYNE, IND.

NAMES OF OWNERS	Number on Plat	DESCRIPTION	Section	Township	Range	Acres	Hundredths	Value of Lands	Value of Improvements	Value of Lands and Improvements
Carroll, John A. + Ladoska L.	1	Pt WH NW <sup>4</sup> Pt EH NE <sup>4</sup>	4	17	5	67	20	970	230	1200
Davis, Harry J. + Mary B.	2	Pt NE <sup>4</sup>				20		650		650
Fisher, Christopher C.	3	Pt NE <sup>4</sup>				110	46	2650	600	3250
Knoll, Henry F. + Kitty J.	4	SH SE <sup>4</sup>				80		2800	700	3500
Lee, W. L. + Anna M. Lee Life Estate	5	Pt WH EH SW <sup>4</sup>				187	20	4658	600	5250
Miles, Grant	6	EH SW <sup>4</sup>				80		2900	750	3650
Rogers, Fred + B. F.	7	Pt WH SW <sup>4</sup>				40		1500	600	2100
Rice, Elmer J. + Katie B.	8	Pt NW <sup>4</sup> NE <sup>4</sup>				4		100	700	800

SECTION No. 4

Congressional Township No. 17, R. 5

SCALE: Forty rods to an inch, or ten rods to a space, Congress Land, which is one mile square for a section.  
Number of acres in this section, according to United States Survey, \_\_\_\_\_





# MONTGOMERY COUNTY, INDIANA, 1932

Assessor's Plat-Book for Brown Township No. \_\_\_\_\_

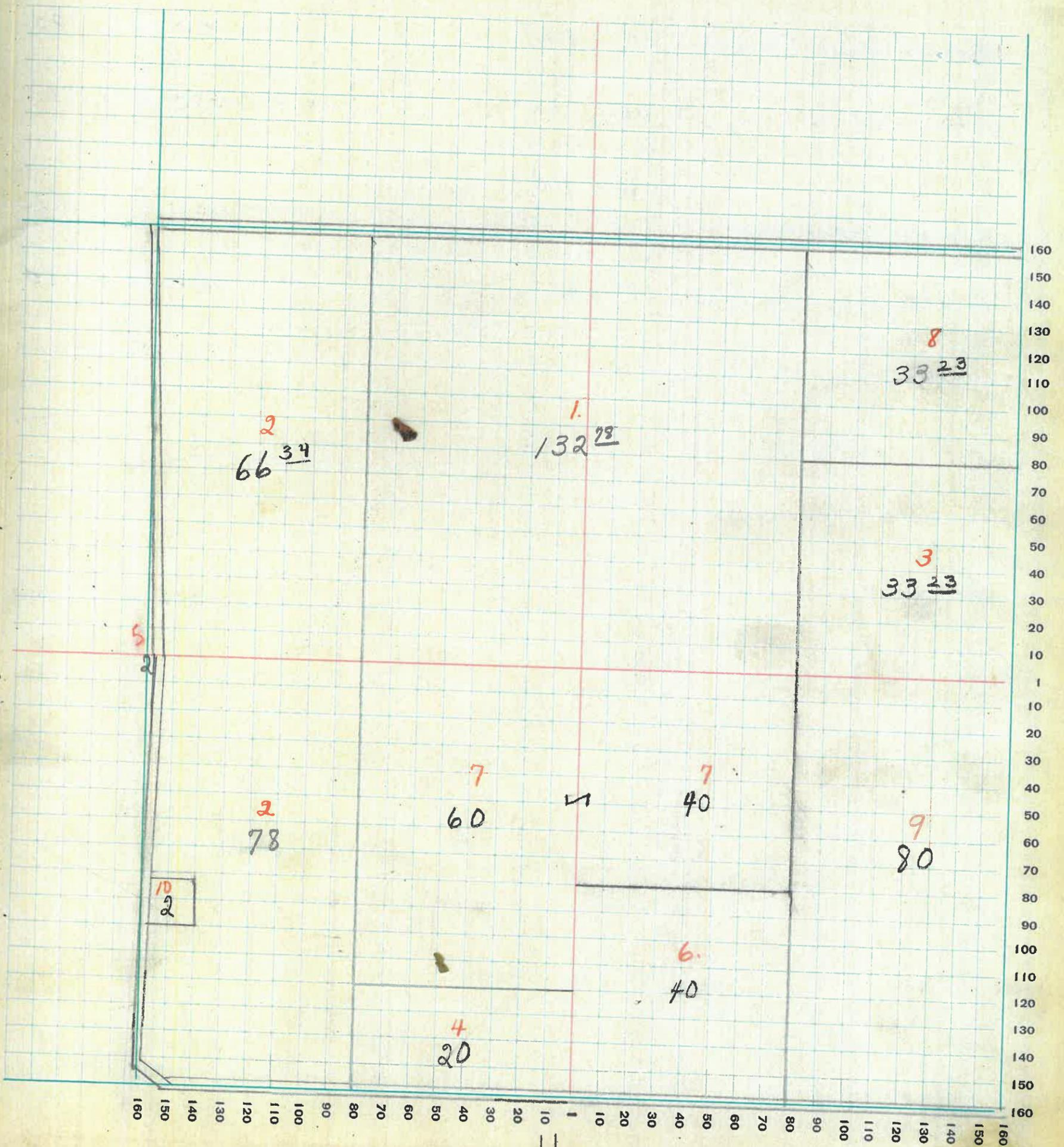
PT. WAYNE PYS. CO. PT. WAYNE, IND.

NAMES OF OWNERS	Number on Plat	DESCRIPTION	Section	Township	Range	Acres	Hundredths	Value of Lands	Value of Improvements	Value of Lands and Improvements
Aetna Life Insurance	1	Pt	5	17	5	132	783260	900	4160	
Coons, Harry & Daphy	2	WH SW <sup>4</sup> Pt				6634	1650	1200	2850	
Coons, Harry		Pt WH SW <sup>4</sup>				78	1780		1780	
Carroll, John A & Ladoska L.	3	Pt EH NE <sup>4</sup>				33	23940		940	
Dickens, A. L. & Edna B.	4	Pt EH SW <sup>4</sup>				20	500	750	1250	
Porter, Stephen	5	Pt WH SW <sup>4</sup>				2	40		40	
Canine, Mertie	6	SW <sup>4</sup> SE <sup>4</sup>				40	1320	1300	2620	
Canine, William Russell, Kenneth & Mamed.	7	Pt SH				100	2900		2900	
Pierce, Lizzie Mary	8	Pt NE <sup>4</sup> NE <sup>4</sup>				33	23600		600	
Rogers, Fred & B. F.	9	EH SE <sup>4</sup>				80	3050	800	3850	
Liberty School		Pt WH SW <sup>4</sup>				21				
Jackson, George A.	10	SW <sup>4</sup>				2	50	150	200	

SECTION No. 5

Congressional Township No. 17, R. 5

SCALE: Forty rods to an inch, or ten rods to a space, Congress Land, which is one mile square for a section.  
Number of acres in this section, according to United States Survey, \_\_\_\_\_



# MONTGOMERY COUNTY, INDIANA, 1932

Assessor's Plat-Book for Brown Township No. \_\_\_\_\_

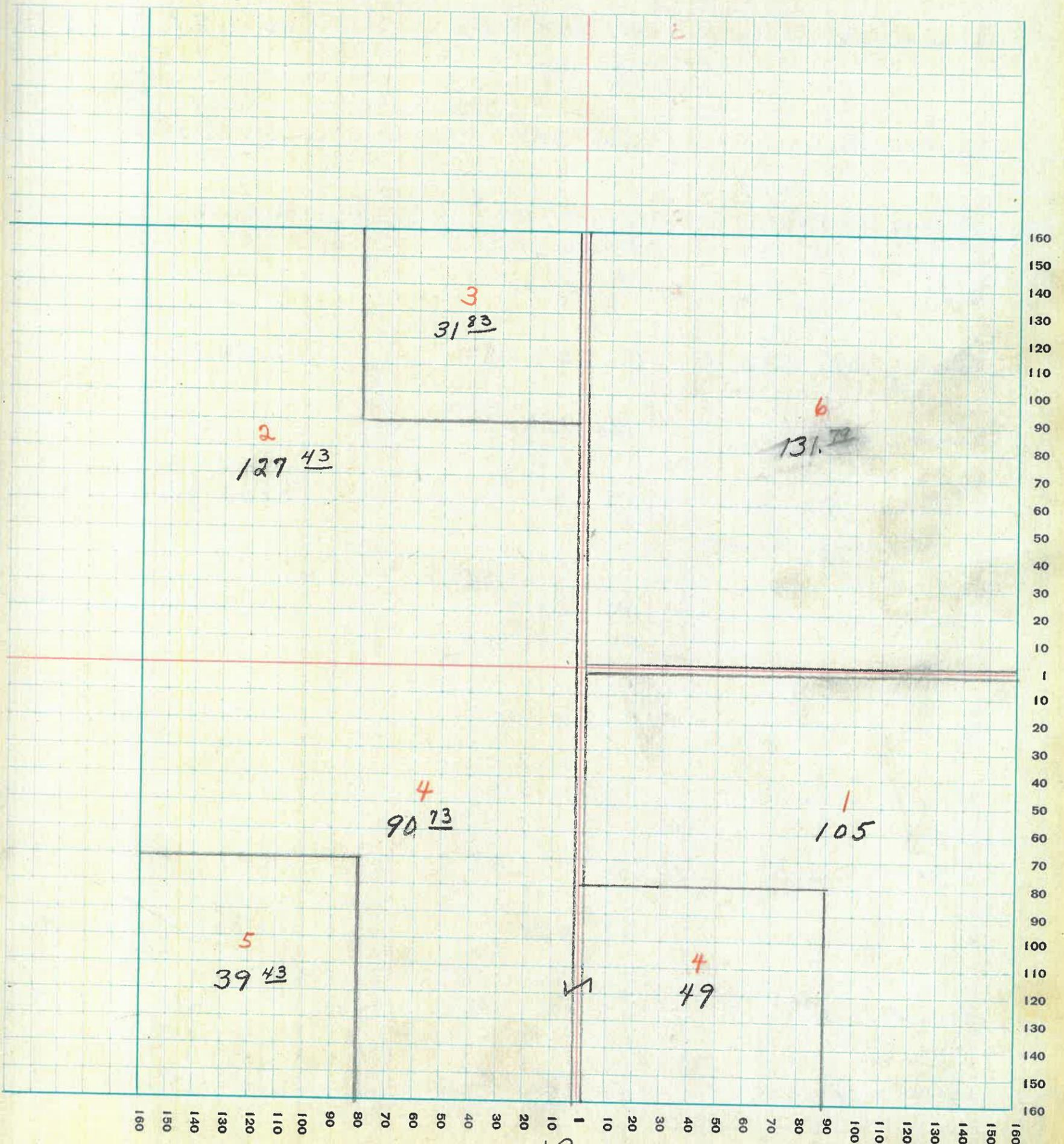
PT. WAYNE FIG. CO. - PT. WAYNE, IND.

NAMES OF OWNERS	Number on Plat	DESCRIPTION	Section	Township	Range	Acres	Hundredths	Value of Lands	Value of Improvements	Value of Lands and Improvements
Porter, Stephen	1	EH SE <sup>4</sup> Pt WH SE <sup>4</sup>	6	17	5	105		1580	450	2030
Aetna Life Insurance	2	Pt WH					127 43	1530	450	1980
Miles, Homer & Clara Mae	3	NE <sup>4</sup> NW <sup>4</sup>					31 83	300	400	700
Leins, Albert	4	SE <sup>4</sup> SW <sup>4</sup> Pt NH SW <sup>4</sup> WH SE <sup>4</sup>					139 73	1400	500	1900
Whittington, James L.	5	SW <sup>4</sup> SW <sup>4</sup>					39 43	120		120
Whittington, Lucy Ellen	6	Pt NE <sup>4</sup>					131 79	2900	600	3500

SECTION No. 6

Congressional Township No. 17, R. 5

SCALE: Forty rods to an inch, or ten rods to a space, Congress Land, which is one mile square for a section.  
Number of acres in this section, according to United States Survey, \_\_\_\_\_



13

# MONTGOMERY COUNTY, INDIANA, 1932

Assessor's Plat-Book for Brown Township No. \_\_\_\_\_

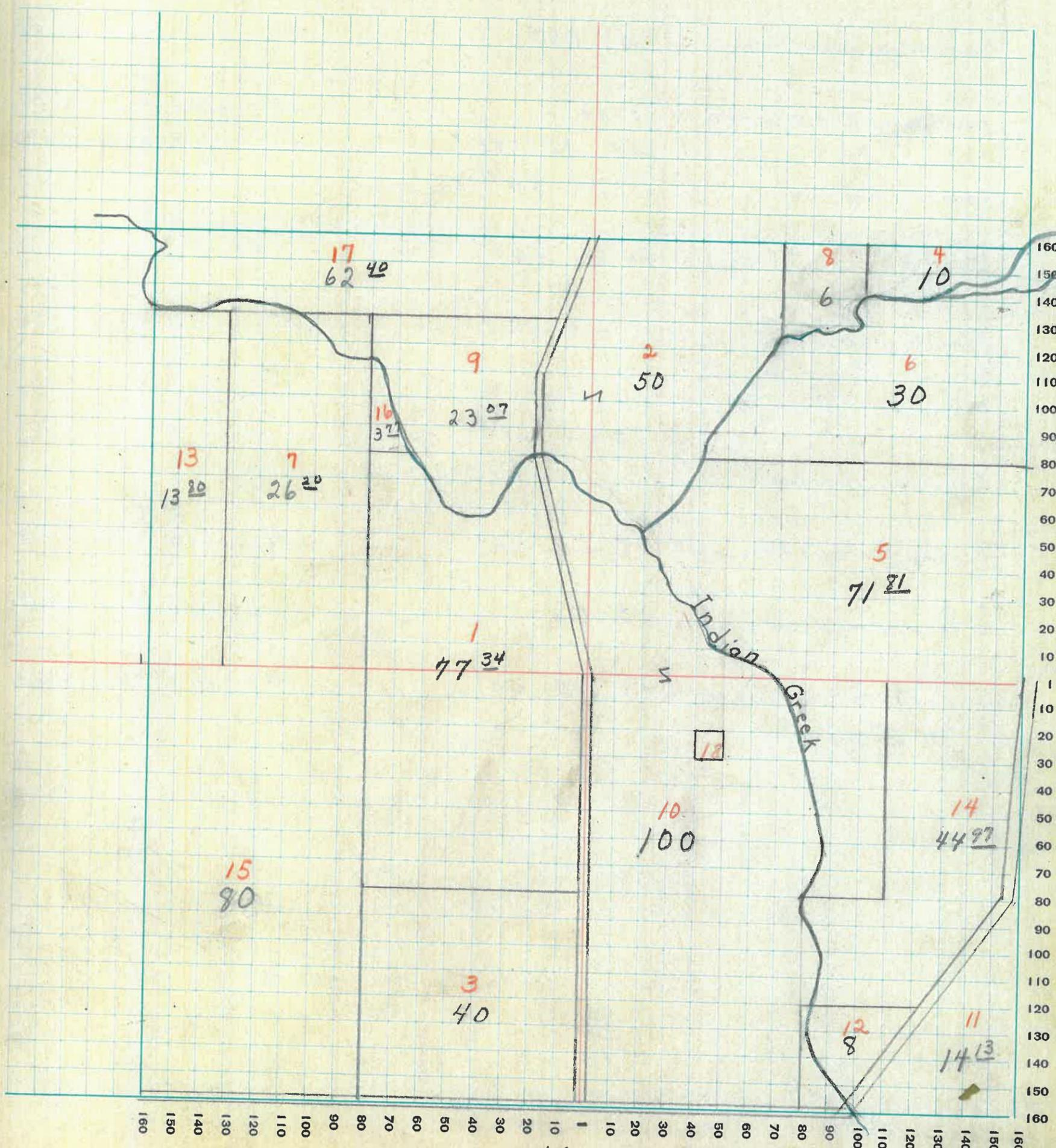
PT. WAYNE REG. CO. FT. WAYNE, IND.

NAMES OF OWNERS	Number on Plat	DESCRIPTION	Section	Township	Range	Acres	Hundredths	Value of Lands	Value of Improvements	Value of Lands and Improvements
Bayless, L. H.	1	Pt	7	17	5	79	34	950	450	1400
Tash, Albert + Anna L.	2	Pt NH				50		150	400	550
Canine, George W.	3	Pt SE <sup>4</sup> SW <sup>4</sup> Pt SH				40		860	300	1160
Porter, Stephen W + Una	4	NW <sup>4</sup> NE <sup>4</sup>				10		40		40
Eggers, Bertha	5	Pt SE <sup>4</sup> NE <sup>4</sup> Pt WH NW <sup>4</sup>				71	81	360	50	410
Hall, William J. + Mary E.	6	Pt NE <sup>4</sup> NE <sup>4</sup>				30		150		150
Harding, William S.	7	Pt SW <sup>4</sup> NW <sup>4</sup>				26	20	80	50	130
Leins, Albert	8	WH NE <sup>4</sup>				6		30		30
Lakeview Hospital Assoc. of Danville	9	Pt NW <sup>4</sup>				23	07	80	50	130
Myers, Edward D. + Lena	10	WH SE <sup>4</sup> Pt EH SE <sup>4</sup>				100		1800	700	2500
Maris, James D.	11	Pt EH SE <sup>4</sup>				14	13	40		40
Priebe, Samuel	12	Pt EH SE <sup>4</sup>				8		30		30
Peterman, C. C.	13	Pt SW <sup>4</sup> NW <sup>4</sup>				13	80	60		60
Priebe, August	14	Pt SW <sup>4</sup>				44	97	230	750	980
Rankin, Ellen D.	15	Pt WH SW <sup>4</sup>				80		1200	650	1850
Symmes, Sam D.	16	Pt SW <sup>4</sup> NW <sup>4</sup>				3	77	30		30
Whittington, James L. Cemetery	17 18	Pt NW <sup>4</sup>				62	40	200		200

SECTION No. 7

Congressional Township No. 17, R. 5

SCALE: Forty rods to an inch, or ten rods to a space, Congress Land, which is one mile square for a section.  
Number of acres in this section, according to United States Survey, \_\_\_\_\_



# MONTGOMERY COUNTY, INDIANA, 1932

Assessor's Plat-Book for Brown Township No. \_\_\_\_\_

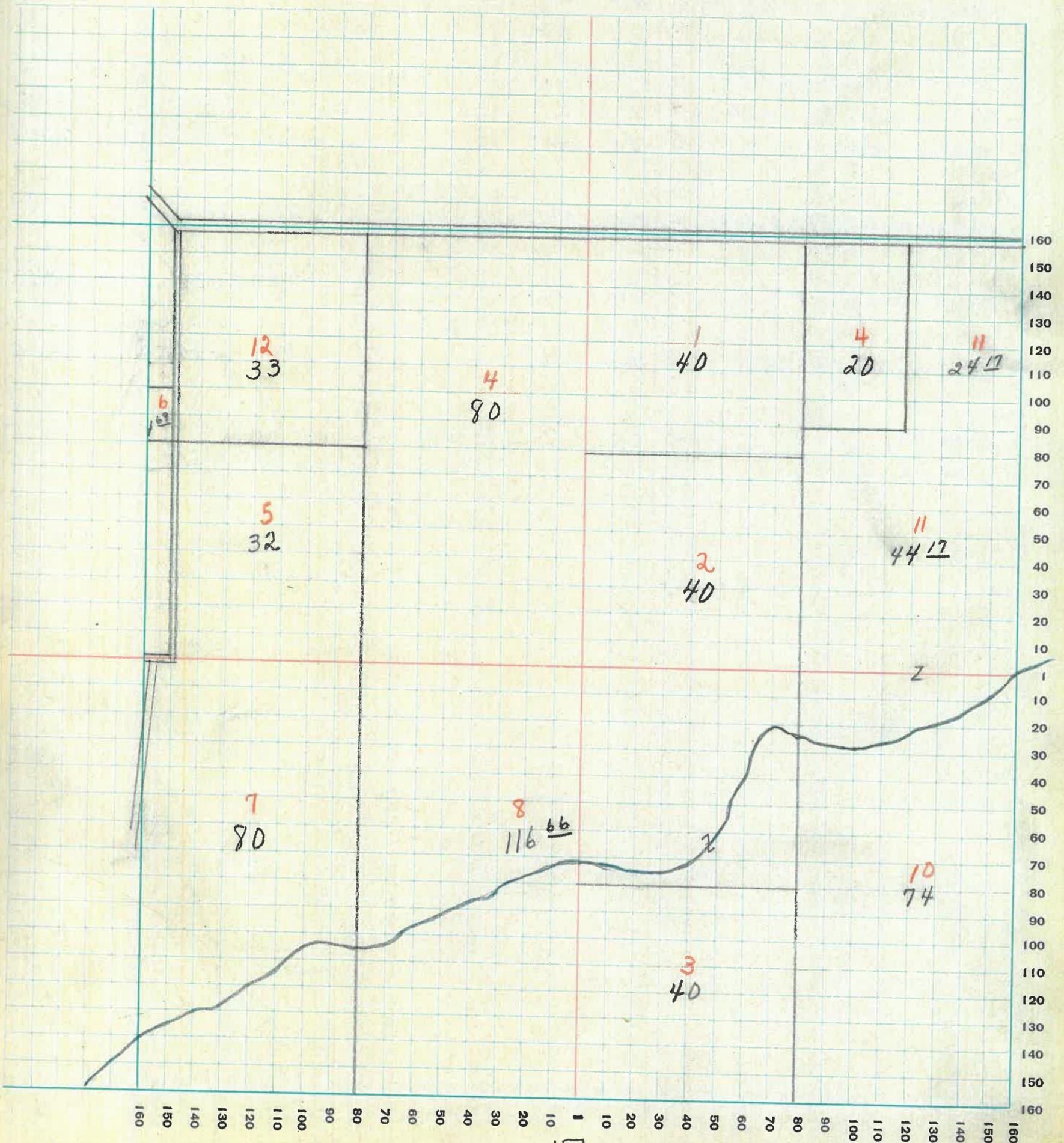
PT. WAYNE PLG. CO. - PT. WAYNE, IND.

NAMES OF OWNERS	Number on Plat	DESCRIPTION	Section	Township	Range	Acres	Hundredths	Value of Lands	Value of Improvements	Value of Lands and Improvements
Canine, Jude + M. E.	1	NW <sup>4</sup> NE <sup>4</sup>	8	17	5	40		1220	200	1420
Canine, Jude	2	SW <sup>4</sup> NE <sup>4</sup>				40		380		380
Easterday, Samuel + Jennie	3	SW <sup>4</sup> SE <sup>4</sup>				40		860	600	1460
Dickens, A. L. + Edna B.	4	Pt NE <sup>4</sup>				80		1580		1580
		WH NE <sup>4</sup> NE <sup>4</sup>				20		550	450	1000
Eggers, Bertha	5	Pt WH NW <sup>4</sup>				32		400		400
Hall, William J. + Mary E.	6	Pt WH NW <sup>4</sup>				169		30	150	180
Maris, James D.	7	Pt WH SW <sup>4</sup>				80		530	20	550
Mc. Cabe, Chas. M.	8	EH SW <sup>4</sup>				116.66		900		900
		Pt NW <sup>4</sup> SE <sup>4</sup>								
Priebe, August	9									
Rusk, John J. + Mamma M.	10	Pt EH SE <sup>4</sup>				74		550	50	600
Thompson, A. E. + E.	11	Pt EH				68.34		1250	950	2200
Whitecotton, William + Lizzie	12	Pt WH EH				33		200	300	500

SECTION No. 8

Congressional Township No. 17, R. 5

SCALE: Forty rods to an inch, or ten rods to a space, Congress Land, which is one mile square for a section.  
Number of acres in this section, according to United States Survey, \_\_\_\_\_





# MONTGOMERY COUNTY, INDIANA, 1932

Assessor's Plat-Book for Brown Township No. \_\_\_\_\_


PT. WAYNE FIG. CO. PT. WAYNE, IND.

NAMES OF OWNERS	Number on Plat	DESCRIPTION	Section	Township	Range	Acres	Hundredths	Value of Lands	Value of Improvements	Value of Lands and Improvements
Clouser, Forest J. + Rosa M.	1	EH NW <sup>4</sup>	9	17	5	80		1730	600	2330
Hicks, Samuel + Elizabeth	2	WH NE <sup>4</sup>				80		1750	900	2650
Lawrence, Mary Fern	3	EH SE <sup>4</sup>				80		2560		2560
Lawrence, Edward	4	Pt SH				80		2500		2500
Allen, Kate J.	5	EH SW <sup>4</sup>				80		2400	900	3300
Longmcker, W.E. + Ida	6	WH NW <sup>4</sup>				80		1950	950	2900
O'Conner, M. + M. N.	7	EH NE <sup>4</sup>				79.66		1700	650	2350
Wilson, Benj + Hazel	8	WH SW <sup>4</sup>				80		1450	200	1650
Cemetery	9									

SECTION No. 9

Congressional Township No. 17, R. 5

SCALE: Forty rods to an inch, or ten rods to a space, Congress Land, which is one mile square for a section.  
Number of acres in this section, according to United States Survey, \_\_\_\_\_



# MONTGOMERY COUNTY, INDIANA, 1932

Assessor's Plat-Book for Brown Township No. \_\_\_\_\_

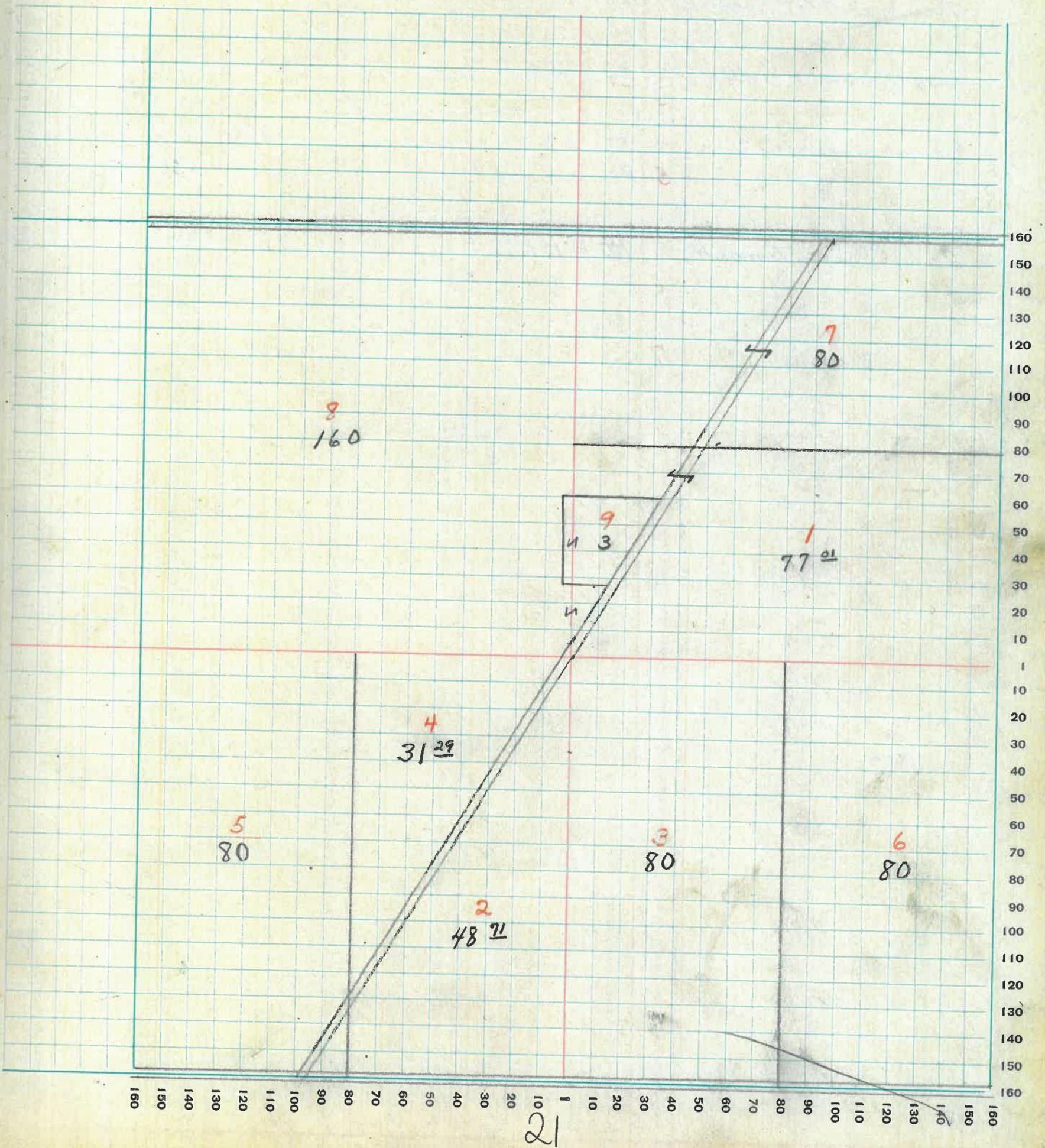
FT. WAYNE PLAT. CO. FT. WAYNE, IND.

NAMES OF OWNERS	Number on Plat	DESCRIPTION	Section	Township	Range	Acres	Hundredths	Value of Lands	Value of Improvements	Value of Lands and Improvements
Stines, Leslie J. & Mattie	1	Pt NE <sup>4</sup>	10	17	5	77	01	2770		2770
Grimes, James A.	2	Pt EH SW <sup>4</sup>				48	71	900	600	1500
Mason, Frank B.	3	WH SE <sup>4</sup>				80		1850	250	2100
Miller, Harvey	4	Pt EH SW <sup>4</sup>				31	29	550	600	1150
Ms. Clellan, Ernest S. & Lulu B.	5	WH SW <sup>4</sup>				80		1900	1050	2950
Rice, Albert	6	Pt SE <sup>4</sup>				80		1950	750	2700
Stines, Leslie J. & Mattie	7	NH NE <sup>4</sup>				80		3300	1000	4300
Louisville Joint Stock & Land Bank	8	Pt NW <sup>4</sup> SE <sup>4</sup> NW <sup>4</sup>				160		3750	750	4500
Cemetery	9					3				

SECTION No. 10

Congressional Township No. 17, R. 5

SCALE: Forty rods to an inch, or ten rods to a space, Congress Land, which is one mile square for a section.  
Number of acres in this section, according to United States Survey, \_\_\_\_\_



# MONTGOMERY COUNTY, INDIANA, 1932

Assessor's Plat-Book for Brown

Township No. \_\_\_\_\_

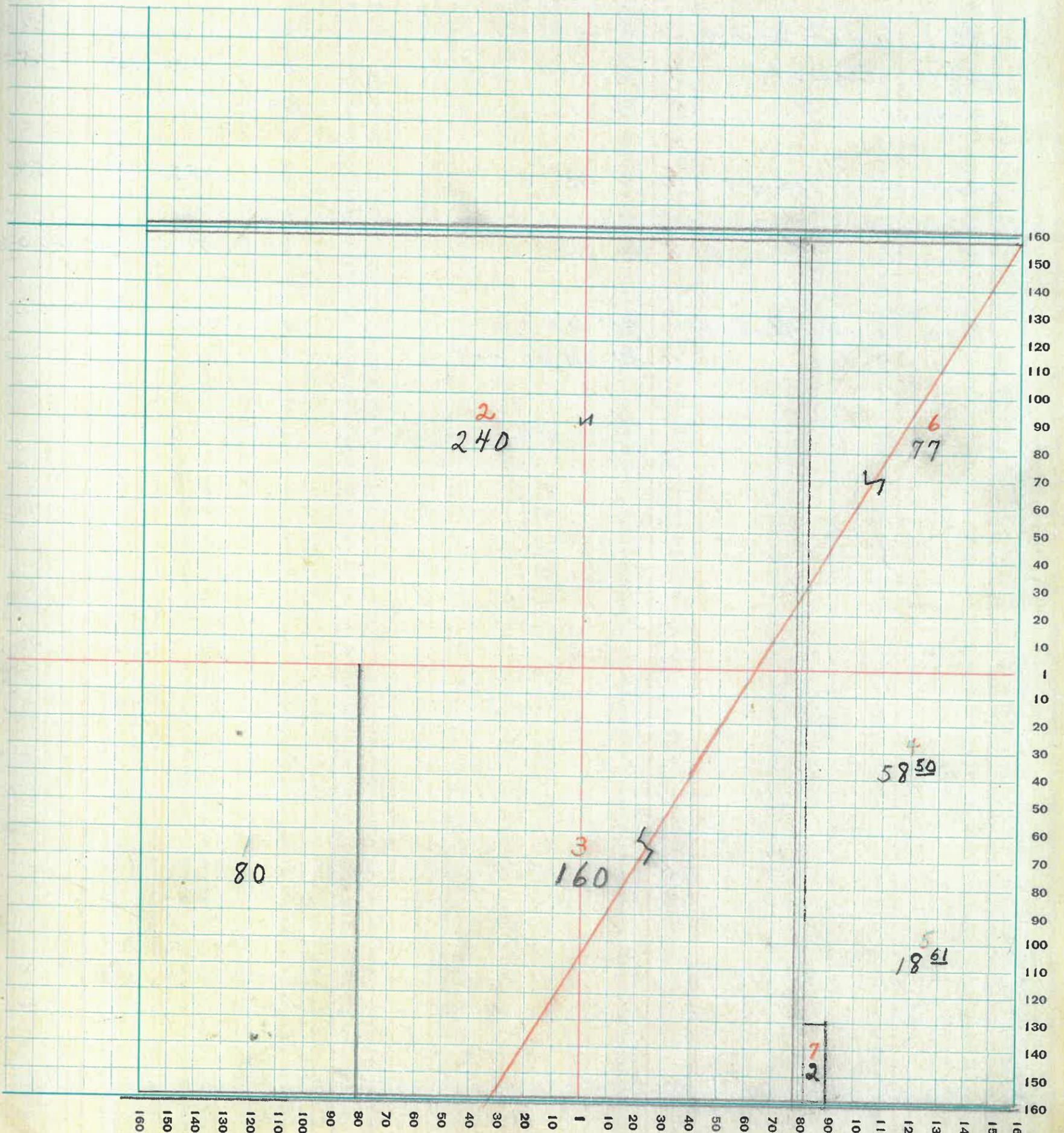
PT. WAYNE REG. CO. PT. WAYNE, IND.

NAMES OF OWNERS	Number on Plat	DESCRIPTION	Section	Township	Range	Acres	Hundredths	Value of Lands	Value of Improvements	Value of Lands and Improvements
Hite, Joseph	1	Pt SH	11	17	5	80		1900		1900
Johnson, Louise M. $\frac{1}{3}$ + Leland F. $\frac{1}{3}$ + Pearl B. $\frac{1}{3}$	2	NW <sup>4</sup> WH NE <sup>4</sup>				240		10550	1450	12000
Miles, James + Sallie	3	Pt SH				160		4000	900	4900
Reese, Andrew N.	4	Pt EH				58	50	2050		2050
	5	Pt EH SE <sup>4</sup>				18	61	550	150	700
Van Cleare, Berta M.	6	Pt NW <sup>4</sup> NW <sup>4</sup> Pt SH EH NE <sup>4</sup>				77		3080		3080
Church	7									

SECTION No. 11

Congressional Township No. 17, R. 5

SCALE: Forty rods to an inch, or ten rods to a space, Congress Land, which is one mile square for a section.  
Number of acres in this section, according to United States Survey, \_\_\_\_\_



23

# MONTGOMERY COUNTY, INDIANA, 1932

Assessor's Plat-Book for Brown Township No. \_\_\_\_\_


PT. WAYNE PLS. CO. PT. WAYNE, IND.

NAMES OF OWNERS	Number on Plat	DESCRIPTION	Section	Township	Range	Acres	Hundredths	Value of Lands	Value of Improvements	Value of Lands and Improvements
Hite, James O & Anna	1	Pt NE <sup>4</sup>	12	17	5	60	322600	500	3100	
Penn, Lafayette	2	SW <sup>4</sup>				160		53521300	6650	
Steel, Frank <sup>m</sup> & Elsie M.	3	Pt SE <sup>4</sup>				45		1250	300	1550
Steel, Elsie M.	4	Pt EH				60		2700	250	2950
Saylor, F. M.	5	NE <sup>4</sup>				40		1800		1800
Swindler, Mary E.	6	Pt WH SE <sup>4</sup>				75		2500	1050	3550
Van Cleave, James A.	7	Pt WH				114		454800	750	5550
Van Cleave, Berta M.	8	NE <sup>4</sup> NE <sup>4</sup> NW <sup>4</sup> Pt SH EH NE <sup>4</sup>				80		3350	1950	5300
						40				

SECTION No. 12

Congressional Township No. 17, R. 5

SCALE: Forty rods to an inch, or ten rods to a space, Congress Land, which is one mile square for a section.  
Number of acres in this section, according to United States Survey, \_\_\_\_\_



25



# MONTGOMERY COUNTY, INDIANA, 1932

Assessor's Plat-Book for Brown Township No.           


PT. WAYNE FIG. CO. PT. WAYNE, IND.

NAMES OF OWNERS	Number on Plat	DESCRIPTION	Section	Township	Range	Acres	Hundredths	Value of Lands	Value of Improvements	Value of Lands and Improvements
Armstrong, A. L.	1	Pt EH NE <sup>4</sup>	13	17	5	4.30	80			80
Hite, Joseph + Abigail	2	Pt WH NW <sup>4</sup>				50	1750	200		1950
Johnson, Mary S, Frank + Mattie B.	3	Pt WH				70	2350	480		2830
Landers, Chris <sup>2</sup> / <sub>3</sub> + Anna A. Hiatt <sup>1</sup> / <sub>3</sub>	4	EH SE <sup>4</sup>				80	2650	650		3300
Saylor, Walter	5	Pt WH NW <sup>4</sup>				9	340			340
Penn, Lafayette	6	Pt WH				49	34	1350		1350
Saylor, F. M.	7	Pt EH NE <sup>4</sup>				75	70	2300		2300
Saylor, F. M.	7	Pt SH				80	3200	1800		5000
		Pt WH								
	7	Pt WH SW <sup>4</sup>				101	67	3780	400	4180
Van Cleave, Mary A. Roy J.	8	SH SE <sup>4</sup> NW <sup>4</sup>				40	1500	700		2200
Saylor, Hubert	9	WH SE <sup>4</sup>				80	3200	400		3600
Cemetery	10									

SECTION No. 13

Congressional Township No. 17, R. 5

SCALE: Forty rods to an inch, or ten rods to a space, Congress Land, which is one mile square for a section.  
Number of acres in this section, according to United States Survey, \_\_\_\_\_



27

# MONTGOMERY COUNTY, INDIANA, 1932

Assessor's Plat-Book for Brown

Township No. \_\_\_\_\_


PT. WAYNE PLS. CO. PT. WAYNE, IND.

NAMES OF OWNERS	Number on Plat	DESCRIPTION	Section	Township	Range	Acres	Hundredths	Value of Lands	Value of Improvements	Value of Lands and Improvements
Beeason, John H.	1	Pt SW <sup>4</sup> SE <sup>4</sup> Pt SE <sup>4</sup> SW <sup>4</sup>	14	17	5	78.50	2700	600	3300	
Beeason, John H. & Winnie D.	2	WH SW <sup>4</sup>				80	2500		2500	
Davis, Margery + Rebecca A. D. Skinner Mary J. D. Skinner	3	<del>Pt WH NW<sup>4</sup></del> <del>Pt WH NW<sup>4</sup></del> Pt WH NE <sup>4</sup> NW <sup>4</sup>				<del>32.50</del> <del>17.50</del> 80 160	7700	220	7920	
Hite Joseph + Abigail	4	Pt EH NE <sup>4</sup>				18	680		680	
Saylor, Walter	5	Pt EH NE <sup>4</sup>				9	350		350	
Reeves, Andrew N.	6	Pt EH NE <sup>4</sup>				32.33	900		900	
Milligan, Elva	7	Pt NW <sup>4</sup> SE <sup>4</sup> Pt NE <sup>4</sup> SW <sup>4</sup>				39.50 40	2450		2450	
Saylor, J. M.	8	Pt EH				100	323800		3800	

SECTION No. 14

Congressional Township No. 17, R. 5

SCALE: Forty rods to an inch, or ten rods to a space, Congress Land, which is one mile square for a section.  
Number of acres in this section, according to United States Survey, \_\_\_\_\_



# MONTGOMERY COUNTY, INDIANA, 1932

Assessor's Plat-Book for Brown Township No. \_\_\_\_\_

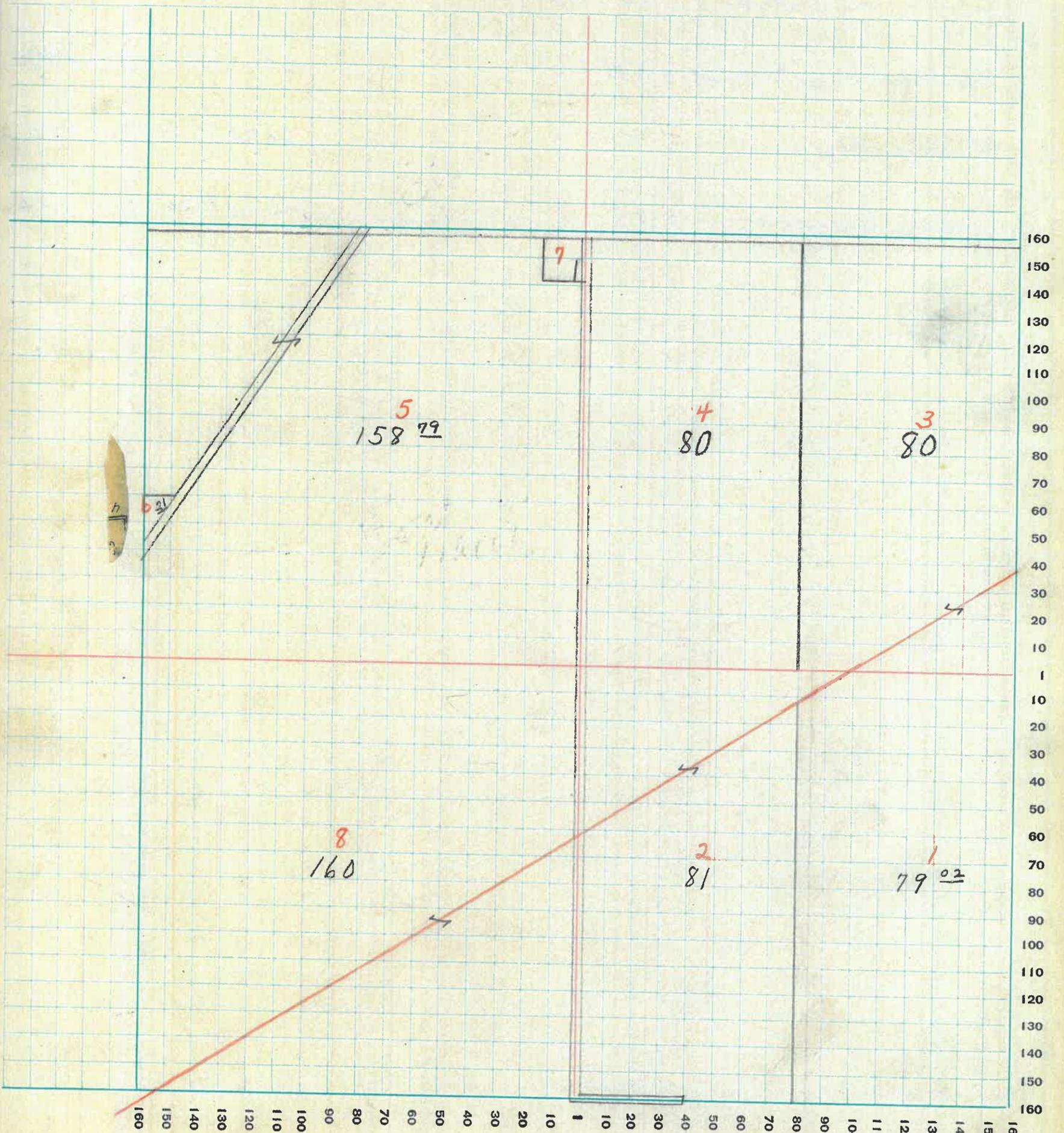
PT. WAYNE FIG. CO. PT. WAYNE, IND.

NAMES OF OWNERS	Number on Plat	DESCRIPTION	Section	Township	Range	Acres	Hundredths	Value of Lands	Value of Improvements	Value of Lands and Improvements
Besson, John F + Winnie D.	1	Pt EH SE <sup>4</sup> Pt EH SE <sup>4</sup>	15	17	5	79	02	2500	300	2800
Chevront, Chas E. + Sarah C.	2	Pt SW <sup>4</sup> Pt EH SE <sup>4</sup>						81	2200	370 2570
Davis, Marguy, + Rebecca a. D. + Mary J. D. Skinner	3	<del>Pt EH NE<sup>4</sup></del> Pt EH NE <sup>4</sup>						<del>190</del> 80	2560	2560
Fairfield, Sarah Ann	4	WH NE <sup>4</sup>						80	2720	550 3270
Lohl, Violetta Olive	5	Pt NW <sup>4</sup>						158	79	4800 970 5770
Hunt, Samuel	6	Pt SH NW <sup>4</sup>						21	21	152 700
Hunt, John E. + Alice	7	Pt NW <sup>4</sup>						1	40	150 190
Redden, Anna	8	SW <sup>4</sup>						160	5100	700 5800

SECTION No. 15

Congressional Township No. 17, R. 5

SCALE: Forty rods to an inch, or ten rods to a space, Congress Land, which is one mile square for a section.  
 Number of acres in this section, according to United States Survey, \_\_\_\_\_



31

# MONTGOMERY COUNTY, INDIANA, 1932

Assessor's Plat-Book for Brown.

Township No. \_\_\_\_\_

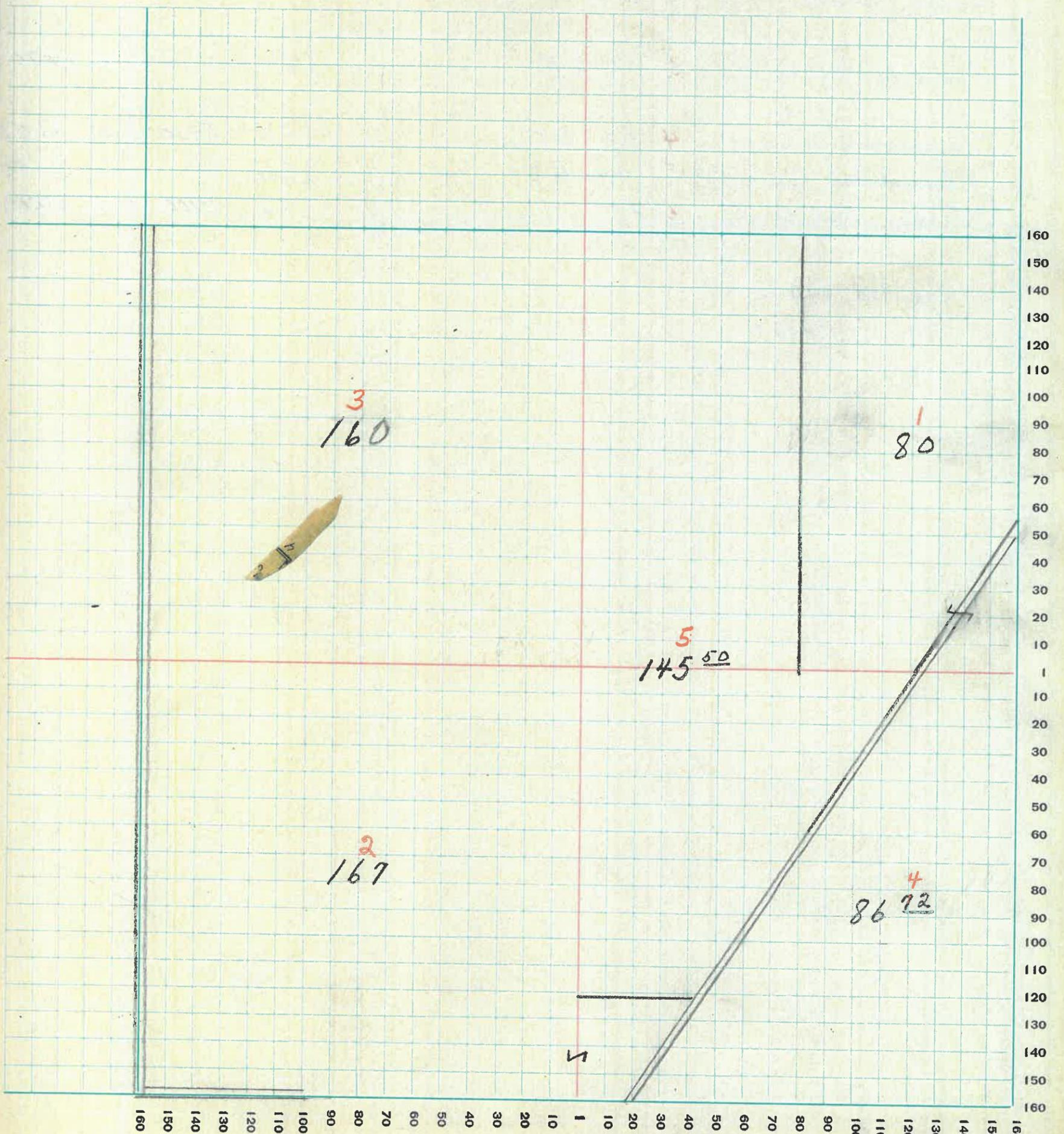
ST. WAYNE FIG. CO. ST. WAYNE, IND.

NAMES OF OWNERS	Number on Plat	DESCRIPTION	Section	Township	Range	Acres	Hundredths	Value of Lands	Value of Improvements	Value of Lands and Improvements
<i>Hunt, Samuel</i>	1	<i>Pt E 1/4 NE 1/4</i>	16	17	5	80		2750	950	3700
<i>Mutual Benefit Life Ins.</i>	2	<i>SW 1/4 Pt SE 1/4</i>						167	6180	1000 7180
<i>Patton, Harry K. &amp; Julia</i>	3	<i>NW 1/4</i>						160	3450	950 4400
<i>Redden, Anna</i>	4	<i>SE 1/4</i>						86	7229	5012.00 4150
<i>Todd, George W.</i>	5	<i>Pt</i>						145	5049	001200 6100

SECTION No. 16

Congressional Township No. 17, R. 5

SCALE: Forty rods to an inch, or ten rods to a space, Congress Land, which is one mile square for a section.  
Number of acres in this section, according to United States Survey, \_\_\_\_\_





# MONTGOMERY COUNTY, INDIANA, 1932

Assessor's Plat-Book for Brown

Township No. \_\_\_\_\_

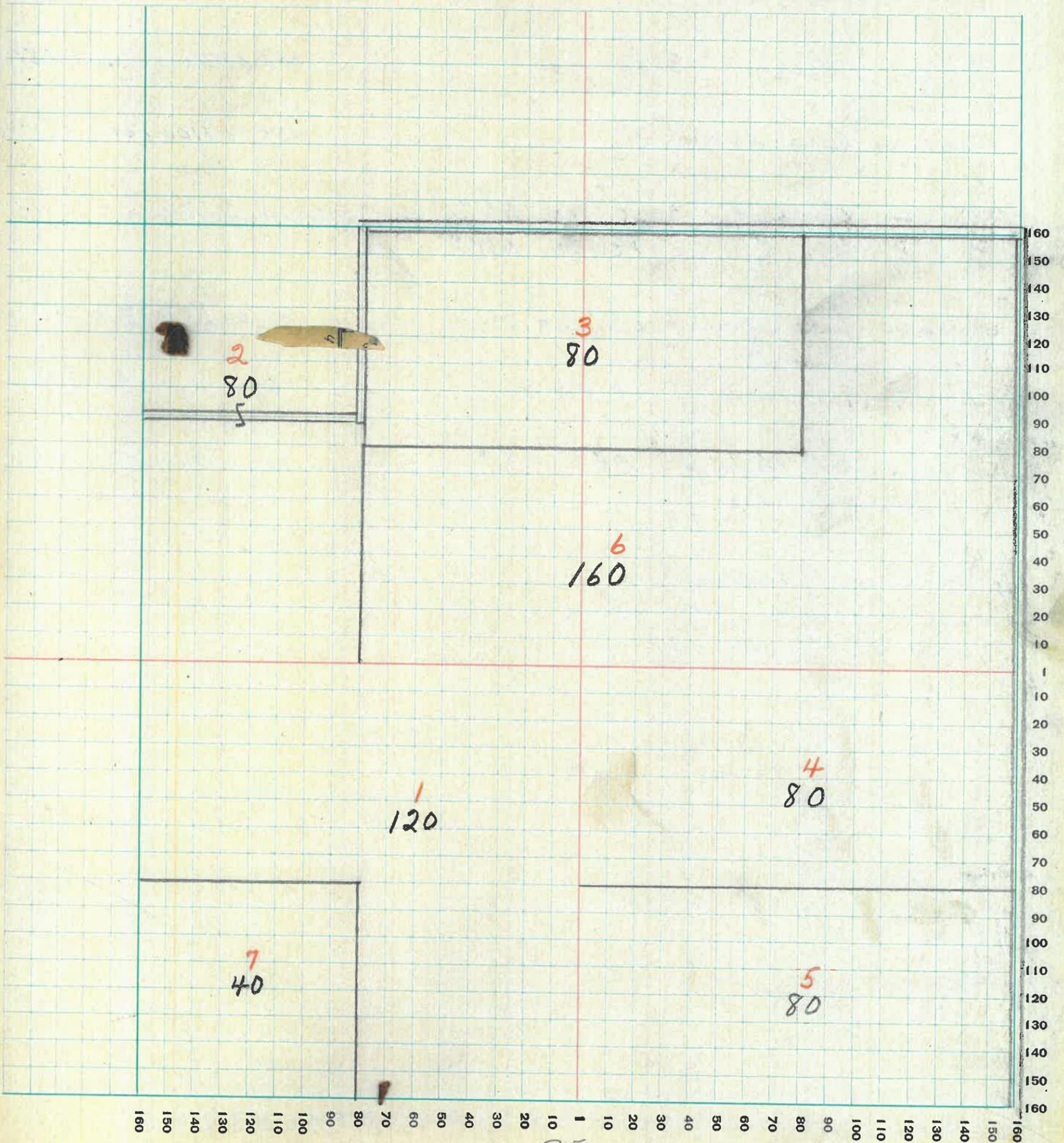
PT. WAYNE FIG. CO. PT. WAYNE, IND.

NAMES OF OWNERS	Number on Plat	DESCRIPTION	Section	Township	Range	Acres	Hundredths	Value of Lands	Value of Improvements	Value of Lands and Improvements
Camrine, Edwin N. + Nannie Lucas	1	Pt SW <sup>4</sup> Pt SW <sup>4</sup>	17	17	5	120		4900	220	5120
Deer, Albert M.	2	WH NW <sup>4</sup>					80	1840	820	2660
Dewey, David S.	3	Pt KH					80	1600	370	1970
Reynolds, John W.	4	SH SE <sup>4</sup>					80	3400	200	3600
Reynolds, David A.	5	SH SE <sup>4</sup>					80	3400	550	3950
Hartle, Orin L.	6	Pt					160	5300	1500	6800
Whelchel, Raymond, Paul + Kittie	7	SW <sup>4</sup> SW <sup>4</sup>					40	1650		1650

SECTION No. 17

Congressional Township No. 17, R. 5

SCALE: Forty rods to an inch, or ten rods to a space, Congress Land, which is one mile square for a section.  
Number of acres in this section, according to United States Survey, \_\_\_\_\_



# MONTGOMERY COUNTY, INDIANA, 1932

Assessor's Plat-Book for Brown Township No. \_\_\_\_\_

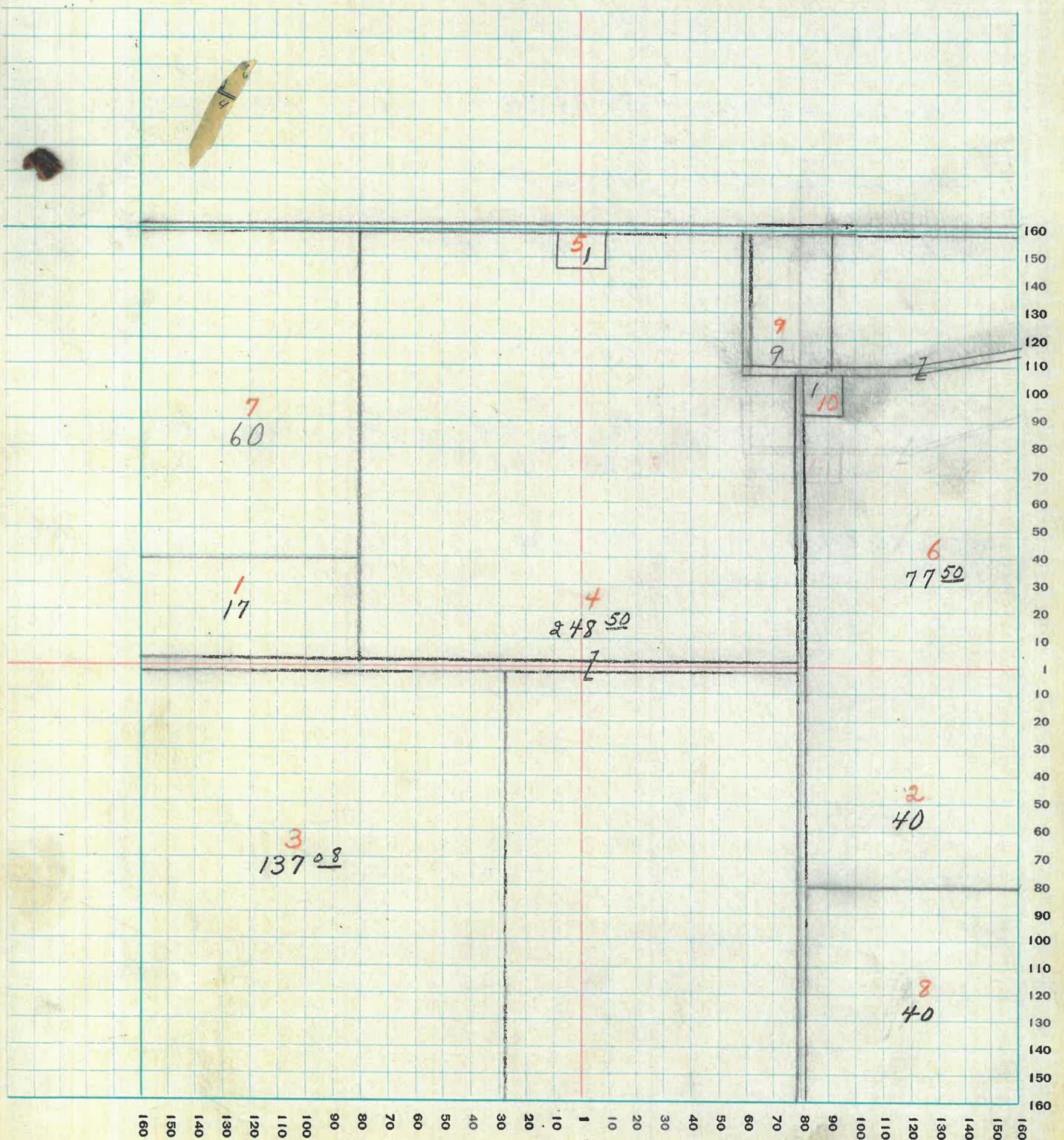
PT. WAYNE FIG. CO. PT. WAYNE, IND.

NAMES OF OWNERS	Number on Plat	DESCRIPTION	Section	Township	Range	Acres	Hundredths	Value of Lands	Value of Improvements	Value of Lands and Improvements
Blake, Gilbert & J.G.	1	Pt SH SW <sup>4</sup>	18	17	5	17	630			630
Carine, Edwin M. & Nannie Lucas	2	Pt EH SE <sup>4</sup>				40	1460	750		2210
Henry, Ephriam	3	Pt SW <sup>4</sup>				137	08	4600	950	5550
Loman, George H. & M.	4	Pt				248	50	9100	1600	10700
Loman, George H.	5	Pt WH NE <sup>4</sup> Pt EH NW <sup>4</sup>				1	40			40
Monroe, Zura E. & Jessie	6	Lst EH NE <sup>4</sup>				77	50	1950	1850	2800
Rankin, Ellen D.	7	Pt WH NE <sup>4</sup>				60	2200	650		2850
Welchel, Raymond Paul & Kittie	8	SE <sup>4</sup> SE <sup>4</sup>				40	1600	1100		2700
Cemetery, Freedom	9					9				
Church, Freedom	10					1				

SECTION No. 18

Congressional Township No. 17, R. 5

SCALE: Forty rods to an inch, or ten rods to a space, Congress Land, which is one mile square for a section.  
Number of acres in this section, according to United States Survey, \_\_\_\_\_



37

# MONTGOMERY COUNTY, INDIANA, 1932

Assessor's Plat-Book for Brown

Township No. \_\_\_\_\_


PT. WAYNE PLO. CO. FT. WAYNE, IND.

NAMES OF OWNERS	Number on Plat	DESCRIPTION	Section	Township	Range	Acres	Hundredths	Value of Lands	Value of Improvements	Value of Lands and Improvements
Connor, J. & M. A.	1	Pt SW <sup>4</sup>	19	17	5	80		2700	100	2800
Crutchfield, J. R. & M. E.	2	EH SE <sup>4</sup>				80		2800	750	3550
Crutchfield, Harry A.	3	Pt NE <sup>4</sup>				80		3200	600	3800
Foster, James T. Estate	4	EH EH NW <sup>4</sup>				40		1360		1360
Foster, Henry L. & Et. al.	5	WH EH NW <sup>4</sup>				40		1500	900	2400
Foster, Susan M.	6	NH NE <sup>4</sup> SW <sup>4</sup> NW <sup>4</sup> SE <sup>4</sup>				20 40		2020	300	2320
Hodgkin, Edward F. + Myrtle	7	EH NE <sup>4</sup>				80		3200	200	3400
Irons, Elmer A. & Jennie E.	8	Pt EH SW <sup>4</sup> SW <sup>4</sup> SE <sup>4</sup>				100		4000	900	4900
Spencer, Mary Drew Wilbur A.	9	WH NW <sup>4</sup>				80		2700		2700

SECTION No. 19

Congressional Township No. 17, R. 5

SCALE: Forty rods to an inch, or ten rods to a space, Congress Land, which is one mile square for a section.  
Number of acres in this section, according to United States Survey, \_\_\_\_\_



# MONTGOMERY COUNTY, INDIANA, 1932

Assessor's Plat-Book for Brown Township No. \_\_\_\_\_

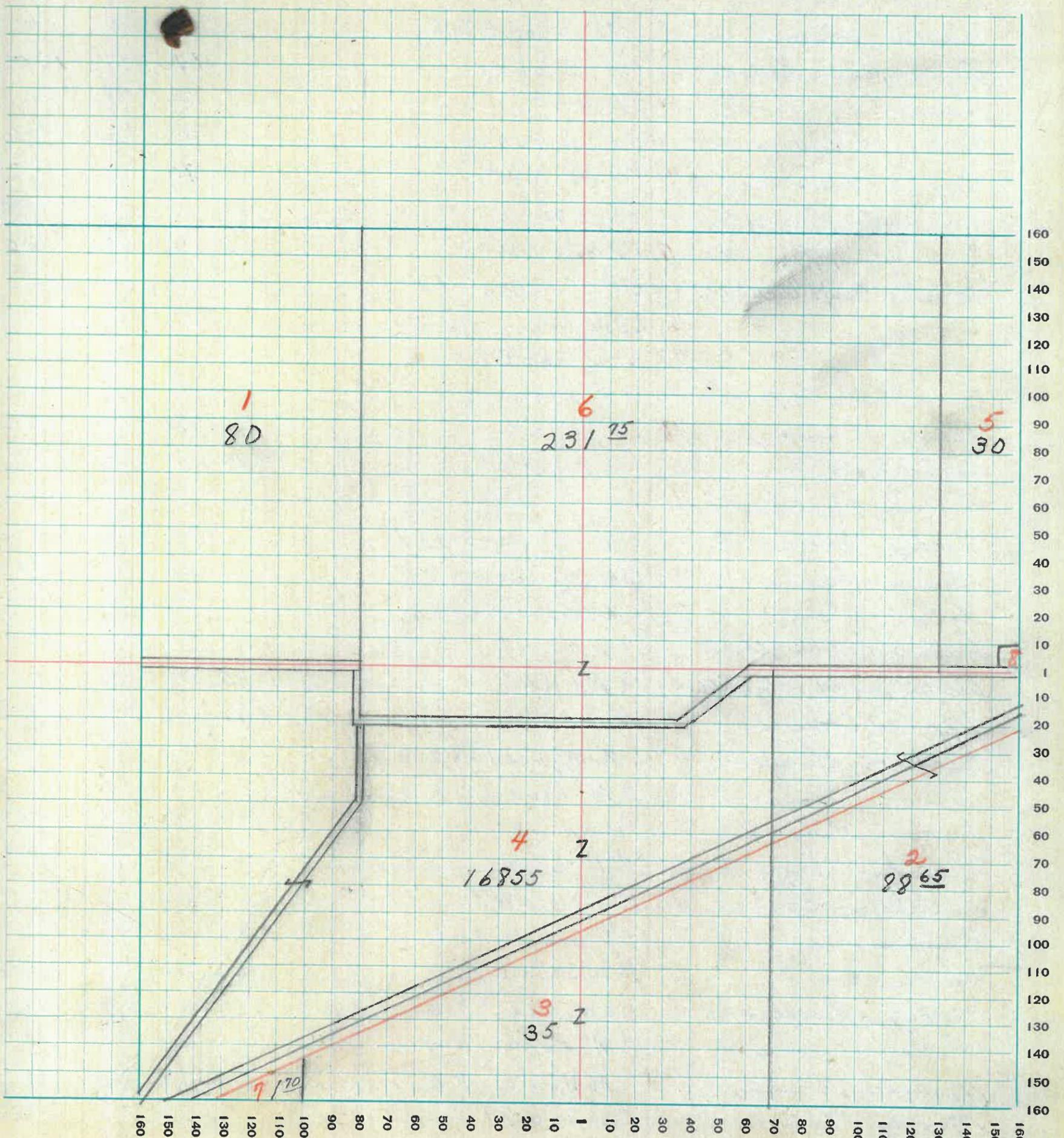
PT. WAYNE FIG. CO. - PT. WAYNE, IND.

NAMES OF OWNERS	Number on Plat	DESCRIPTION	Section	Township	Range	Acres	Hundredths	Value of Lands	Value of Improvements	Value of Lands and Improvements
Hodgkin, Chas. V. + Martha J.	1	WH NW <sup>4</sup>	20	17	5	80		3050	350	3400
Laughlin, Logan	2	Pt SE <sup>4</sup>				88	65	3200	970	4170
Peck, Laura B. + William E.	3	Pt SH				35		1150		1150
Peck, William E.	4	Pt SH				168	55	5700	1500	7200
Petty, Zura S. Miller	5	Pt NE <sup>4</sup>				30		1250		1250
Van Clare, Laura J. + Arthur M. Laughly	6	Pt				231	75	9950	1500	11450
Fullenwider, W. M. G.	7	Pt				1	70	70		70
Cemetery	8									

SECTION No. 20

Congressional Township No. 17, R. 5

SCALE: Forty rods to an inch, or ten rods to a space, Congress Land, which is one mile square for a section.  
Number of acres in this section, according to United States Survey, \_\_\_\_\_





# MONTGOMERY COUNTY, INDIANA, 1932

Assessor's Plat-Book for Brown Township No. \_\_\_\_\_

PT. WAYNE PTO. CO. PT. WAYNE, IND.

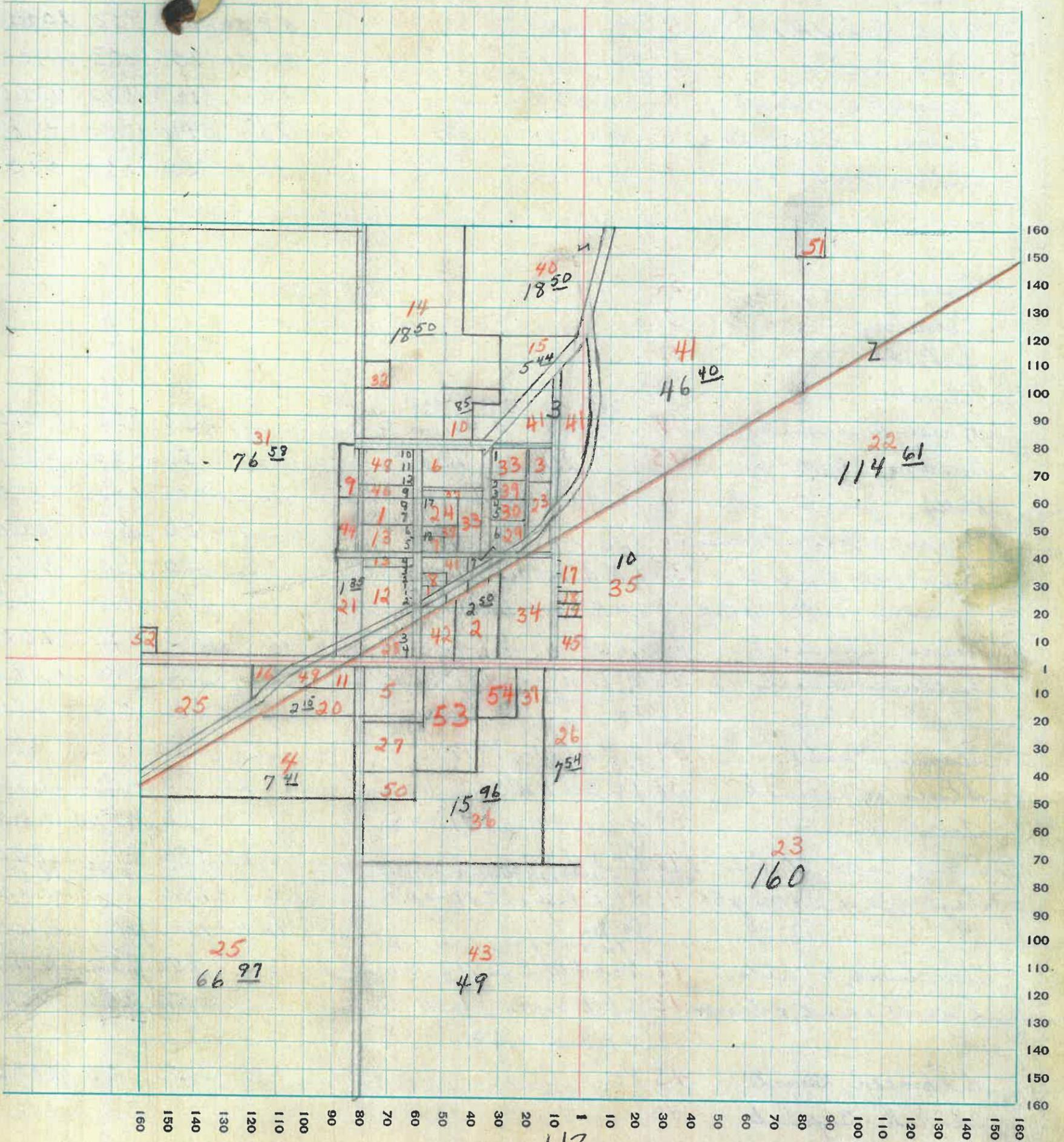
NAMES OF OWNERS	Number on Plat	DESCRIPTION	Section	Township	Range	Acres	Hundredths	Value of Lands	Value of Improvements	Value of Lands and Improvements
Allen, John C.	1	OP Pt B-Valley	21	17	5			30	370	400
Boydland Catherine E. <sup>E. 1/2</sup> <small>Jeany Boydland 1/2 + Doris Boydland 1/2</small>	2	EH NW 4				2.50	150	750	900	
Branson, Minerva + Wilbur	3	O + LM M <sup>c</sup> Loed					100	900	1000	
Brown, Columbus	4	Pt WH SW 4				7.41	300	400	700	
Beeson, John H.	5	M <sup>c</sup> Loed B-Valley					150	950	1000	
Bayless, Anna Estude	6	OP B-Valley					150	750	900	
Brown's Valley Bank	7	Pt NW 4				18	30	1470	1500	
Brown, Milton, James	8	OP B-Valley					30	470	500	
Bayless, Nelson + Margaret	9	Pt WH NW 4				14	80	470	550	
Carrington, Nancy E.	10	Pt NW 4					85	70	930	1000
Carrington, Myrtle E.	11	Pt WH SW 4					15	70	430	500
Cornell, Benj + Bertha E.	12	OP B-Valley 1-2					40	360	400	
	12	NEW Add. 1-2-3								
	12	New Add. B-Valley 3								
Deer, Stephen E. + Frances	13	O.P. B-Valley					150	400	550	
Davis, Thomas J.	14	Pt WH NH				18	30	770	850	1620
Foster, J. H. + M.	15	Pt EH NW 4				5.44	250	750	1000	
Ferrell, Martha A.	16	Pt WH SW 4					96	50	550	600
Galey, Homer M.	17	L.M. M <sup>c</sup> Loed + B.V. <small>Lots 31-32-33-35.</small>					100	900	1000	
Galey, Fannie	18	L.M. M <sup>c</sup> Loed + B.V. <small>36</small>					30		30	
Galey, Nellie	19	L.M. M <sup>c</sup> Loed + B.V. <small>37</small>					30		30	
Harder, Leroy D. + Ethel R.	20	Pt WH SW 4				2.15	90	710	800	
Harder, James + Elizabeth	21	Pt WH NW 4				1.35	80	20	100	
Jefferies, Chas. A.	22	Pt NE 4				114	61	4000	400	4400
Jackson, George A.	23	L.M. M <sup>c</sup> Loed - 8-9-10					10		10	
	23	O. M <sup>c</sup> Loed 8-9-10								
Jackson, George A.	23	Pt WH SE 4				160	6600	1750	8350	
Brooks, Elmer F.	24	OP Pt					100	700	800	
Laughlin, Logan	25	Pt WH SW 4				66	97	2600		2600
Bayless, Inez	26	Pt Lots 40-41				7.54	300	800	1100	
Matter, Eva P.	27	M <sup>c</sup> Loeds. B.V.					50	450	500	
Moody, Frances B.	28	New Add Pt					50	500	550	
Miles, Ruben H.	29	O. M <sup>c</sup> Loeds 6-7					30	250	280	
Mikela, Chas. W.	54	L.M. M <sup>c</sup> Loeds + B.V. <small>lots 44-45</small>					50	750	800	
Moody, Frances B.	28	New Add Pt 3-4					10		10	
		Pt WH NW 4					10			

Continued on following page

SECTION No. 21

Congressional Township No. 17, R. 5

SCALE: Forty rods to an inch, or ten rods to a space, Congress Land, which is one mile square for a section.  
Number of acres in this section, according to United States Survey, \_\_\_\_\_



43

# MONTGOMERY COUNTY, INDIANA, 1932

Assessor's Plat-Book for Brown

Township No. \_\_\_\_\_


PT. WAYNE PLO. CO. PT. WAYNE, IND.

NAMES OF OWNERS	Number on Plat	DESCRIPTION	Section	Township	Range	Acres	Hundredths	Value of Lands	Value of Improvements	Value of Lands and Improvements
Davis, Jennie, life Est	1	Pt NH	22	17	5	120		4750		4750
Shimes, Samuel & H. Ora	2	EH WH NE 4				40		1630	960	2590
Harris, Mary A.	3	Pt SW 4				48		2050	1400	3450
Neier, Chas. V.	4	WH NW 4				80		3200	800	4000
Rusk, John H. & P.	5	Pt SW 4				68	50	2750		2750
Rusk, Carl A.	6	Pt SW 4				42	50	1750	650	2400
Swindler, Albert	7	EH NE 4				80		3160	1100	4260
Taylor, Walter & Myrtle E.	8	WH SE 4				80		3440	1200	4640
Miller, Robert E. & Zela J.	9	WH SE 4				80	80	3200	550	3750
Cemetery	52									
Cemetery	51									
School	50									
Elevator	49									
Hidd, William H. & Florie E.	53	Lots 46-47-48-49-50-51 L.M.M. Loed-B.V.						150	850	1000
Patton, Clyde A.	30	O.P. B-Valley lot 4-5						50	200	250
Petty, Zura S. Miller	31	Pt WH NW 4				76	58	3100	1000	4100
Payne, Elsie Catherine	32	Pt OP Lots 27-28-29-30					50	30	570	600
Reynolds, John W.	33	L.M.M. Loed-B. Valley l.						100	350	450
Franklin, Cecil D. & Sophie E.	34	L.M.M. Loed-Lots 1-2-3-4						170	600	770
Rogers, Charlie V.	35	Pt NH				10		450	950	1400
Sutherland, Pearl	36	M. Loed-42-43 M. Loeds 60 to 97 Pt						70	1000	1070
Starnes, Mont V.	37	O.P. B. Valley Pt 17 Pt NW 4						20		20
Starnes, Verdie S.	38	Pt EH NW 4					25	30	450	480
Todd, Henry J.	39	M. Loeds B. Valley lot 2-3						50	50	100
Todd, Carl Et. Al.	40	Pt EH NH				18	31	730		730
Taylor, Chas. W. & Mary E.	41	L.E. M. Loed 14-15-16-17-18-19-20-21-22-23-24-25-26-27 O.P. B-Valley Pt 23-24-25-26 Pt NH						80	970	1050
		lot 5-6-7-8-9-12-13-14-15-16						140		140
						49	40	1800		1800
Vanclare, Matilda E.	42	New Add B-Valley						150	250	400
Deer, Stephen E. & Frances	13	O.P. B-Valley 5-6-7 O.P. B-Valley 4						50	700	750
Wilkinson, Blanche	43	Pt				49		2050	50	2100
Church, Baptist	44									
Church, Christian	45									
Church, P. Baptist	46									
School	47									
Chambers, Nannie	48									

SECTION No. 22

Congressional Township No. 17, R. 5

SCALE: Forty rods to an inch, or ten rods to a space, Congress Land, which is one mile square for a section.  
Number of acres in this section, according to United States Survey, \_\_\_\_\_



45

# MONTGOMERY COUNTY, INDIANA, 1932

Assessor's Plat-Book for Brown Township No. \_\_\_\_\_

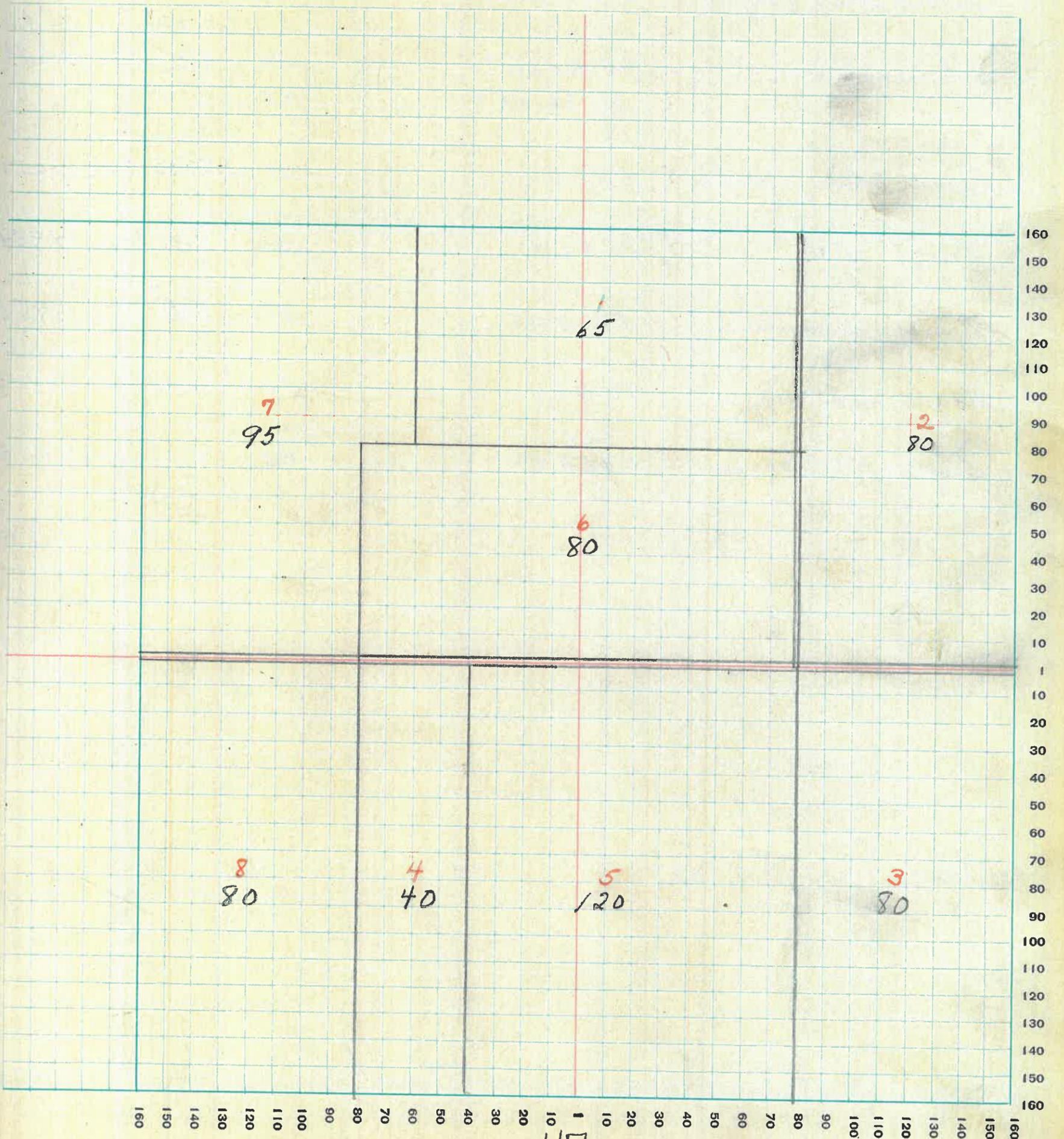
PT. WAYNE PLS. CO. PT. WAYNE, IND.

NAMES OF OWNERS	Number on Plat	DESCRIPTION	Section	Township	Range	Acres	Hundredths	Value of Lands	Value of Improve-ments	Value of Lands and Improve-ments
Saylor, Solomon J + Pearl	1	Pt	23	17	5	65		2200	300	2500
Fopworthy, Daniel D.	2	EH NE <sup>4</sup>				80		3000	520	3520
Spencer, Earl E + B. Shirley	3	EH SE <sup>4</sup>				80		3100	40	3140
Lydick, Claude m. + wife	4	WH EH SW <sup>4</sup>				40		1760	40	1800
Lydick, W. C.	5	Pt SH				120		5280	1400	6680
Patton, Josiah + Fern	6	SE <sup>4</sup> NW <sup>4</sup> SW <sup>4</sup> NE <sup>4</sup>				40 40		3500	950	4450
Swindler, Albert	7	Pt WH				95		3800		3800
Taylor, Walter C.	8	WH SW <sup>4</sup>				80		3450	450	3900

SECTION No. 23

Congressional Township No. 17, R. 5

SCALE: Forty rods to an inch, or ten rods to a space, Congress Land, which is one mile square for a section.  
Number of acres in this section, according to United States Survey, \_\_\_\_\_



# MONTGOMERY COUNTY, INDIANA, 1932

Assessor's Plat-Book for Brown

Township No. \_\_\_\_\_


PT. WAYNE FIG. CO. PT. WAYNE, IND.

NAMES OF OWNERS	Number on Plat	DESCRIPTION	Section	Township	Range	Acres	Hundredths	Value of Lands	Value of Improvements	Value of Lands and Improvements
<i>Spencer, Earl E. &amp; B. Shibly</i>	1	<i>Pt WH SW<sup>4</sup> Pt WH</i>	24	17	5	50 30		3350	1200	4550
<i>Bowers, Carl E. &amp; Jay F.</i>	2	<i>Pt WH SE<sup>4</sup></i>				80		3300	970	4270
<i>Johnson, Alice E.</i>	3	<i>EH WH NE<sup>4</sup> WH EH NE<sup>4</sup></i>				40 40		3150	700	3850
<i>Niren, John &amp; Sarah E.</i>	4	<i>EH SE<sup>4</sup></i>				79	70	3350	700	4050
<i>Rever, H. C.</i>	5	<i>Pt NW<sup>4</sup></i>				120		5050	900	5950
<i>Rever, Lena M.</i>	6	<i>EH SW<sup>4</sup></i>				80		3350	400	3750
<i>Saylor, Walter</i>	7	<i>Pt WH</i>				80		3500	500	4000
<i>Saylor, F. M. &amp; America</i>	8	<i>EH EH NE<sup>4</sup></i>				40		1400	50	1450

SECTION No. 24

Congressional Township No. 17, R. 5

SCALE: Forty rods to an inch, or ten rods to a space, Congress Land, which is one mile square for a section.  
Number of acres in this section, according to United States Survey, \_\_\_\_\_





# MONTGOMERY COUNTY, INDIANA, 1932

Assessor's Plat-Book for Brown

Township No. \_\_\_\_\_

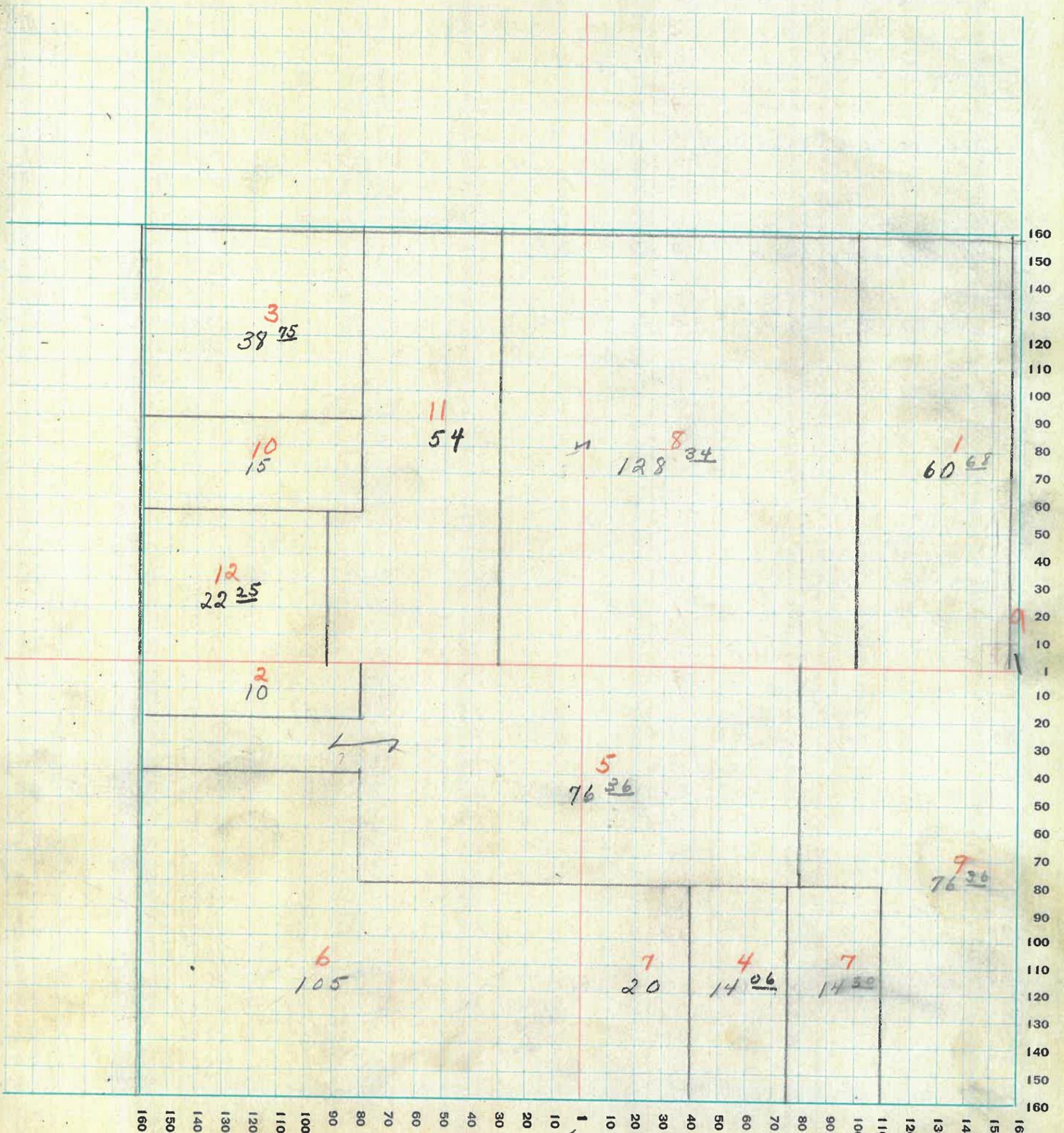
PT. WAYNE FIG. CO. PT. WAYNE, IND.

NAMES OF OWNERS	Number on Plat	DESCRIPTION	Section	Township	Range	Acres	Hundredths	Value of Lands	Value of Improvements	Value of Lands and Improvements
Branson, Enoch A.	1	Pt E H NE 4	25	17	5	60	68	2660	250	2910
Budd, Fannie S.	2	Pt SW 4				10		430	400	830
Spencer, Earl E. & Shirley	3	Pt WH NW 4				38	75	1400		1400
Hoff, Laura E.	4	Pt SE 4				14	06	400	170	570
Hoff, John W.	5	Pt SE 4				21	56	2900	750	3650
		Pt SH				46	80			
		Pt				3				
		Pt WH SW 4				5				
Himes, George M.	6	SE 4 SW 4				40		4600	750	5350
		Pt WH SW 4				65				
Kent, Oscar & Alice	7	Pt WH SE 4				19				
"	7	WH SE 4				20		1230		1230
"		SE 4				14	30			
Service, Emma F.	8	Pt NH				128	34	5400	400	5800
Smith, Chas E.	9	Pt E H NE 4				1		2600	250	2850
	9	Pt SH				76	36			
Smith, Walter	10	Pt WH NW 4				15		630		630
Hester, John H. & Idaj	11	Pt NW 4				54		1890	400	2290
M. S. Laughrey, Ernest H.	12	Pt NW 4				22	25	880		880

SECTION No. 25

Congressional Township No. 17, R. 5

SCALE: Forty rods to an inch, or ten rods to a space, Congress Land, which is one mile square for a section.  
Number of acres in this section, according to United States Survey, \_\_\_\_\_



51

# MONTGOMERY COUNTY, INDIANA, 1932

Assessor's Plat-Book for Brown Township No. \_\_\_\_\_


PT. WAYNE PLS. CO. PT. WAYNE, IND.

NAMES OF OWNERS	Number on Plat	DESCRIPTION	Section	Township	Range	Acres	Hundredths	Value of Lands	Value of Improvements	Value of Lands and Improvements
Boyd, Romulus	1	WH SE <sup>4</sup> SW SW <sup>4</sup>	26	17	5	240		10,500	970	11470
Busenbark, Frank	2	Pt EH SE <sup>4</sup>					1	40	400	440
English, Burton	3	Pt MH <sup>4</sup>				160		6400		6400
Spencer, Earl E. + B. Shuby	4	WH NE <sup>4</sup> Pt EH NW <sup>4</sup>				80		3100		3100
						25		1000		1000
McCaughey, Ernest L.	5	EH SE <sup>4</sup>				79		3450	600	4050
Smith, Walter	6	Pt EH NE <sup>4</sup> Pt EH NE <sup>4</sup>				15		2450	1100	3550
						40				

SECTION No. 26

Congressional Township No. 17, R. 35

SCALE: Forty rods to an inch, or ten rods to a space, Congress Land, which is one mile square for a section.  
Number of acres in this section, according to United States Survey, \_\_\_\_\_



53

# MONTGOMERY COUNTY, INDIANA, 1932

Assessor's Plat-Book for Brown Township No. \_\_\_\_\_

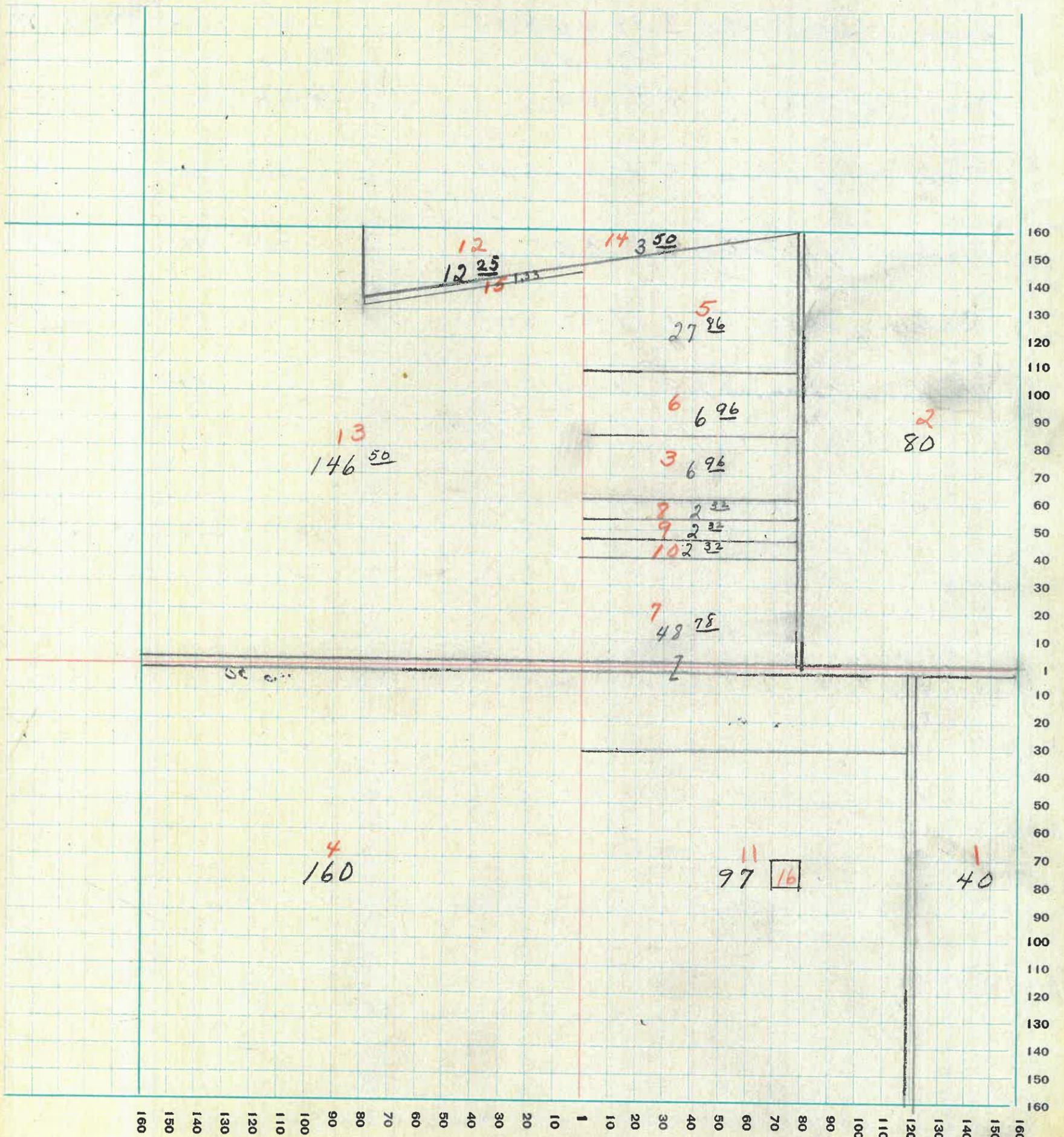
PT. WAYNE PLS. CO. PT. WAYNE, IND.

NAMES OF OWNERS	Number on Plat	DESCRIPTION	Section	Township	Range	Acres	Hundredths	Value of Lands	Value of Improvements	Value of Lands and Improvements
Boyd, Romulus	1	EH EH SE <sup>4</sup>	27	17	5	40		1600	970	2570
English, Burton	2	Pt EH NE <sup>4</sup>				80		3200	1150	4350
Goff, Dewey	3	Pt				6	96	280		280
Goodwin, Zona L.	4	EH SW <sup>4</sup> WH SW <sup>4</sup>				80 80		5750	1000	6750
Hester, Frank W.	5	Pt				27	86	1150	900	2050
Hester, Ethel	6	Pt				6	96	270		270
Jones, Oliver M.	7	Pt				48	78	1800	750	2550
Jolly, Belford A.	8	Pt WH NE <sup>4</sup>				2	32	90		90
Jolly, Ross B.	9	Pt				2	32	90		90
Jolly, Carl E.	10	Pt				2	32	90		90
Murphy, James	11	Pt SE <sup>4</sup>				97		3200	600	3800
Rusk, John H. & P.	12	Pt NE <sup>4</sup> NW <sup>4</sup>				12	25	490		490
The Mutual Benefit Co. Life Ins. Co.	13	P				146	50	5800	350	6150
Miller, Robert & Zela J.	14	Pt				3	50	130		130
Rusk, Carl A.	15	NE <sup>4</sup> NW <sup>4</sup>				1	33	40		40
Cemetery	16									

SECTION No. 27

Congressional Township No. 17, R. 5

SCALE: Forty rods to an inch, or ten rods to a space, Congress Land, which is one mile square for a section.  
 Number of acres in this section, according to United States Survey, \_\_\_\_\_



# MONTGOMERY COUNTY, INDIANA, 1932

Assessor's Plat-Book for Brown Township No. \_\_\_\_\_

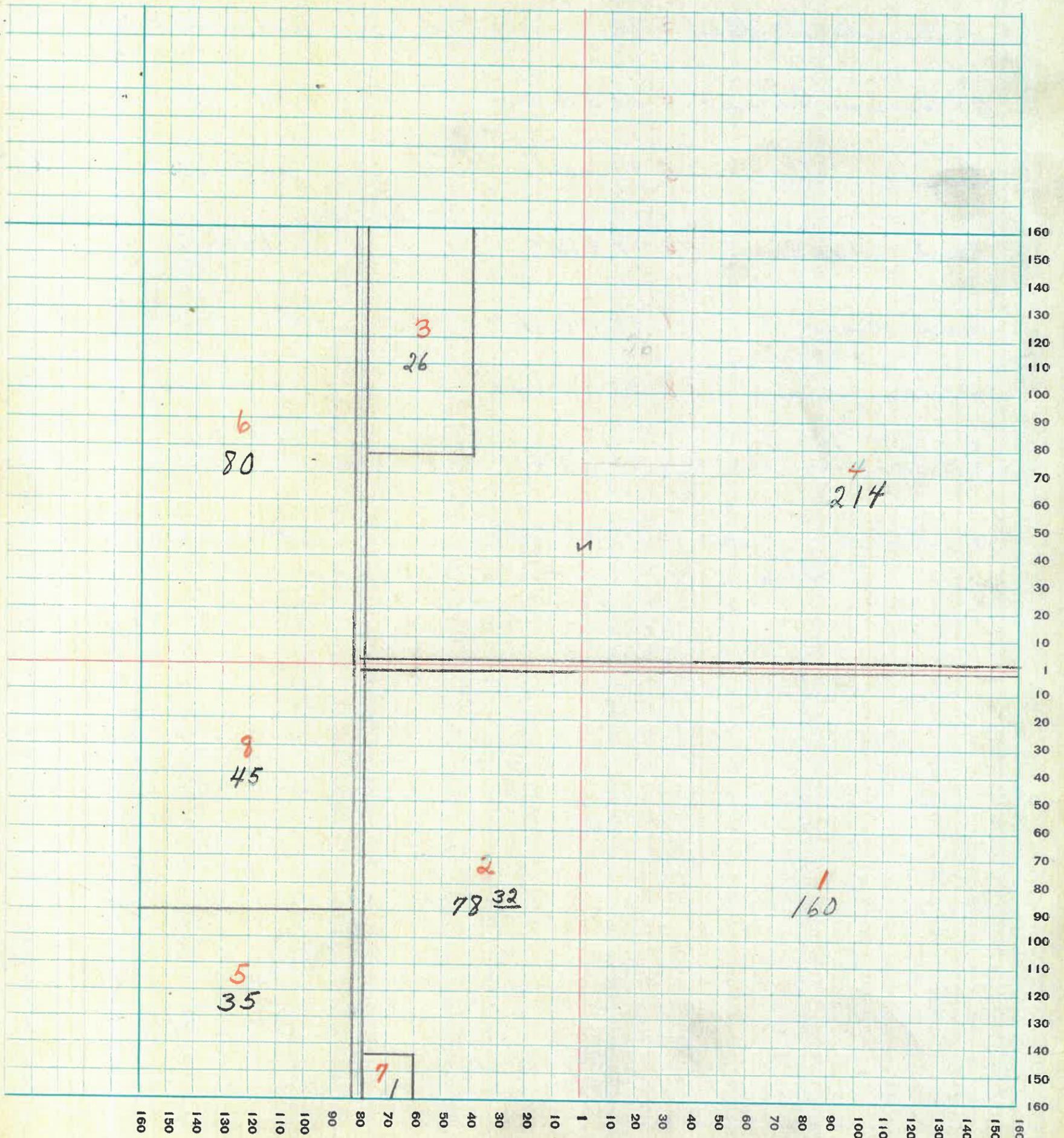
FT. WAYNE FIG. CO. FT. WAYNE, IND.

NAMES OF OWNERS	Number on Plat	DESCRIPTION	Section	Township	Range	Acres	Hundredths	Value of Lands	Value of Improvements	Value of Lands and Improvements
Buroff, Rufus D.	1	SE <sup>4</sup>	28	17	5	160		6720	1800	8520
Sydick, Laura B.	2	Pt EH SW <sup>4</sup> Pt SH					78	323300	750	4050
Penn, Walter & Ruth	3	Pt EH NW <sup>4</sup> Pt WH				26		1040	500	1540
Penn, Walter	4	Pt WH				4 <sup>1</sup> / <sub>5</sub>	214	8560	700	9260
Pitts, George Edgar	5	Pt WH SW <sup>4</sup>				35		1500	1100	2600
Mr. Haughey, Walter	6	Pt NW <sup>4</sup>				80		3120	1100	4220
Perkins, Carl H.	7	Pt EH SW <sup>4</sup>				1		40	240	280
Wilkinson, Emmons F.	8	Pt WH SE <sup>4</sup>				45		1850	1050	2900

SECTION No. 28

Congressional Township No. 17, R. 5

SCALE: Forty rods to an inch, or ten rods to a space, Congress Land, which is one mile square for a section.  
Number of acres in this section, according to United States Survey, \_\_\_\_\_





# MONTGOMERY COUNTY, INDIANA, 1932

Assessor's Plat-Book for Brown

Township No. \_\_\_\_\_

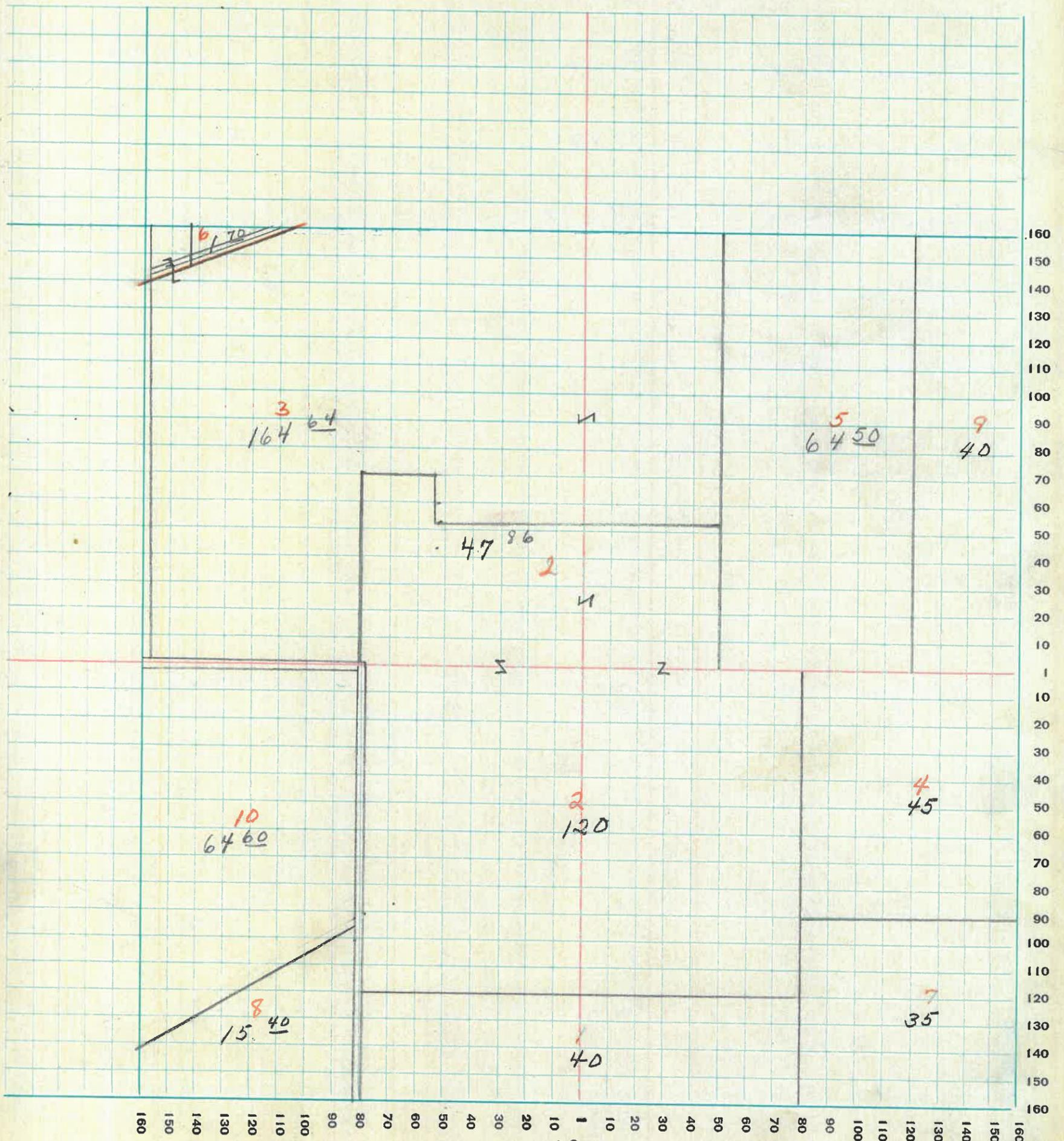
PT. WAYNE PUB. CO. PT. WAYNE, IND.

NAMES OF OWNERS	Number on Plat	DESCRIPTION	Section	Township	Range	Acres	Hundredths	Value of Lands	Value of Improve-ments	Value of Lands and Improve-ments
<i>Brush, Annie</i>	1	<i>Pt SH</i>	29	17	5	40		1340		1340
<i>Fullenwider, H. M.</i>	2	<i>Pt NH</i>					47 86	5870	750	6620
	2	<i>NE<sup>1</sup> SW<sup>4</sup></i>					120			
<i>Fullenwider, W<sup>m</sup> Glenn</i>	3	<i>Pt</i>					164 64	6250	750	7000
<i>Wilkinson, Emmons F.</i>	4	<i>Pt EH SE<sup>4</sup></i>					45	1800		1800
<i>Laughlin, Logan</i>	5	<i>Pt NE<sup>4</sup></i>					64 50	2300		2300
<i>Peck, William E.</i>	6	<i>Pt NW<sup>4</sup></i>					1 70	30		30
<i>Pitts, George E.</i>	7	<i>Pt EH SE<sup>4</sup></i>					35	1470		1470
<i>Phillips, Lewis S.</i>	8	<i>Pt WH SW<sup>4</sup></i>					15 40	640		640
<i>M<sup>s</sup>. Laughley, Walter</i>	9	<i>EH EH NE<sup>4</sup></i>					40	1560		1560
<i>Whitehead, William X Shace</i>	10	<i>Pt WH SW<sup>4</sup></i>					64 60	2150	950	3100

SECTION No. 29

Congressional Township No. 17, R. 5

SCALE: Forty rods to an inch, or ten rods to a space, Congress Land, which is one mile square for a section.  
Number of acres in this section, according to United States Survey, \_\_\_\_\_



59

# MONTGOMERY COUNTY, INDIANA, 1932

Assessor's Plat-Book for Brown

Township No. \_\_\_\_\_

PT. WAYNE FIG. CO. PT. WAYNE, IND.

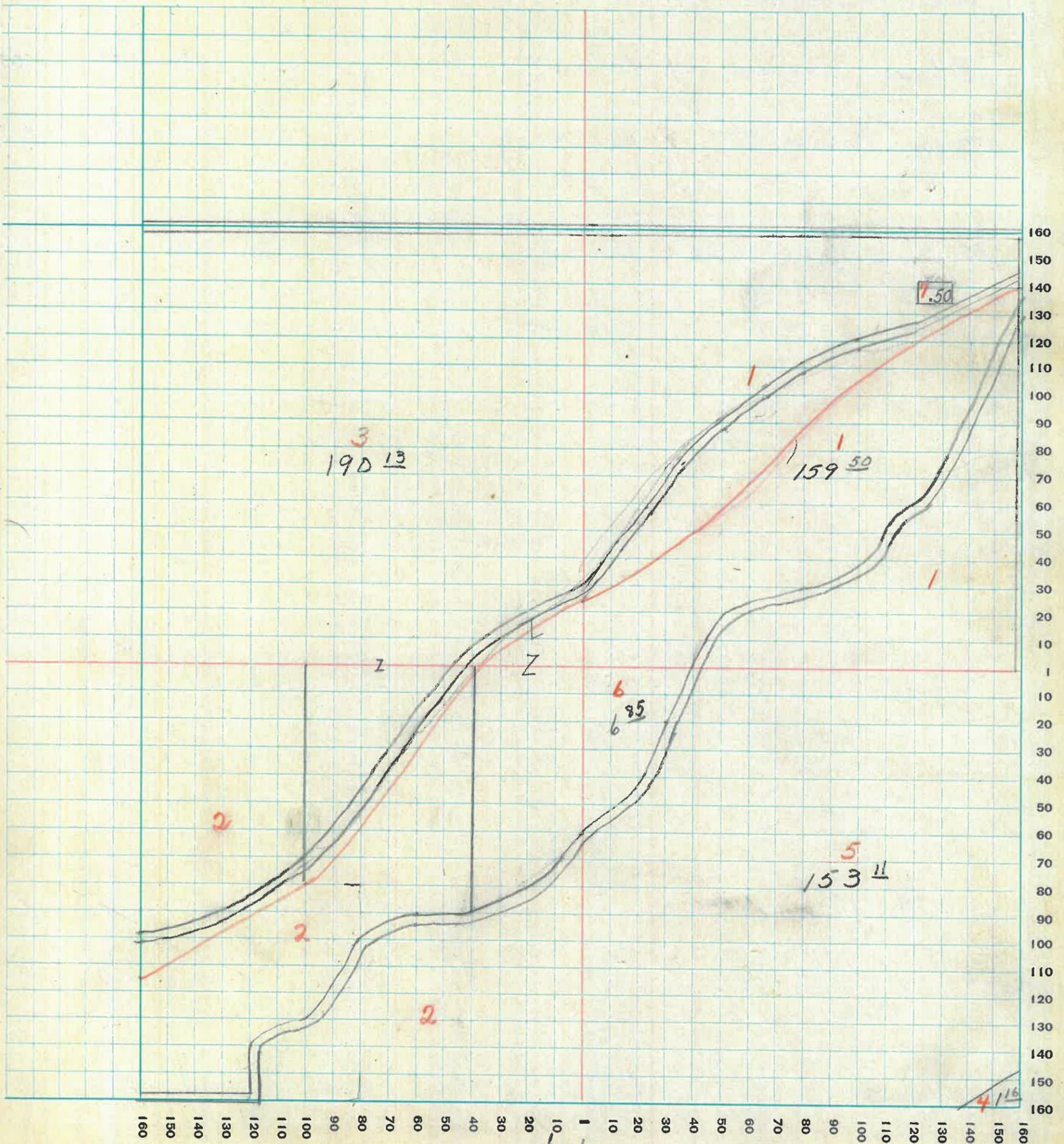
NAMES OF OWNERS	Number on Plat	DESCRIPTION	Section	Township	Range	Acres.	Hundredths	Value of Lands	Value of Improvements	Value of Lands and Improvements
Hostetter, R. C.	1	Pt	30	17	5	15950	800	1100	490.0	
Milligan, William & Eva	2	Pt WH SW <sup>4</sup> Pt SW <sup>4</sup>				56093600	100	3700		
						757				
						6090				
Milligan, Chas A. & E. J.	3	Pt WH				19013	6550	950	7500	
Moser, Osmer L.	4	Pt NE <sup>4</sup>				116	40	40		
Rompson, Frank B.	5	Pt SH				15311	5500	800	6300	
White, Andrew P.	6	Pt SE <sup>4</sup>				685150	400	600		
Cemetery, Smith	7					50	50			

Milligan, Will & Eva have 60<sup>90</sup> acres that records show are in 12-17-5 That should be in 30-17-5

SECTION No. 30

Congressional Township No. 17, R. 5

SCALE: Forty rods to an inch, or ten rods to a space, Congress Land, which is one mile square for a section.  
Number of acres in this section, according to United States Survey, \_\_\_\_\_



# MONTGOMERY COUNTY, INDIANA, 1932

Assessor's Plat-Book for Brown Township No. \_\_\_\_\_

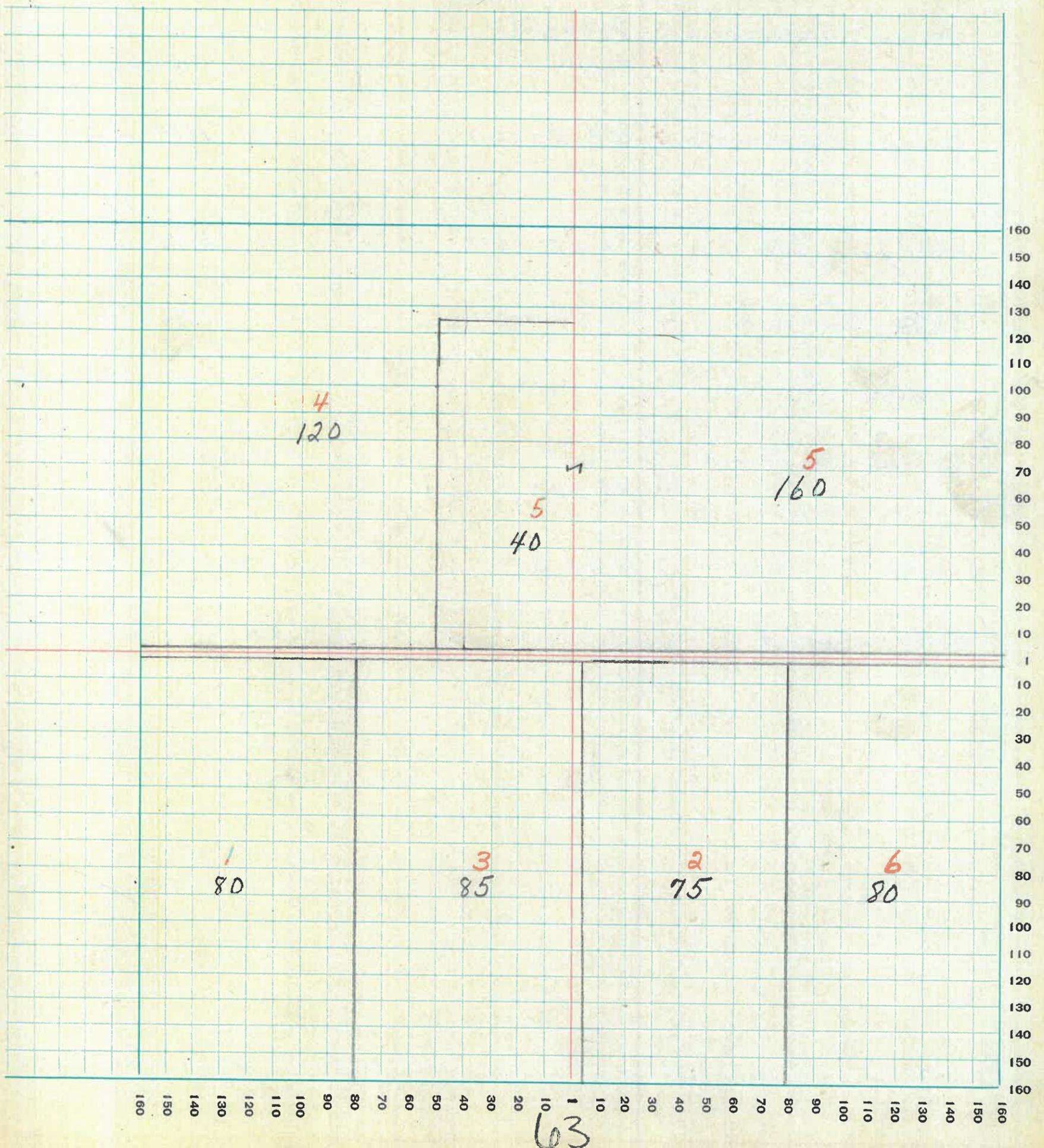
PT. WAYNE PLG. CO. PT. WAYNE, IND.

NAMES OF OWNERS	Number on Plat	DESCRIPTION	Section	Township	Range	Acres	Hundredths	Value of Lands	Value of Improvements	Value of Lands and Improvements
<i>Hastler, Elizabeth</i>	1	WH SW <sup>4</sup>	31	17	5	80		3450		3450
	2	Pt WH SE <sup>4</sup>				75		3300	150	3450
<i>Jarvis, William</i>	3	Pt SH				85	85	3550	1500	5050
<i>Kleiser, Louisa</i>	4	Pt NW <sup>4</sup>				120		4800	650	5450
<i>Moser, Asmer G.</i>	5	Pt SH SE <sup>4</sup>				160		8800	1800	10600
	5	Pt WH				40				
<i>M<sup>c</sup>Laughry, H. G. &amp; Marsh</i>	6	EH SE <sup>4</sup>				80		3500	600	4100

SECTION No. 31

Congressional Township No. 17, R. 5

SCALE: Forty rods to an inch, or ten rods to a space, Congress Land, which is one mile square for a section.  
Number of acres in this section, according to United States Survey, \_\_\_\_\_



# MONTGOMERY COUNTY, INDIANA, 1932

Assessor's Plat-Book for Brown Township No. \_\_\_\_\_


PT. WAYNE FIG. CO. FT. WAYNE, IND.

NAMES OF OWNERS	Number on Plat	DESCRIPTION	Section	Township	Range	Acres	Hundredths	Value of Lands	Value of Improvements	Value of Lands and Improvements
Brush, Annie E.	1	Pt	32	17	5	90		370		370
Deer, George W.	2	Pt				100		3900		3900
Jarvis, Claude & Lona	3	Pt EH NE <sup>y</sup>				40		1700	900	2600
	3	Pt NE <sup>y</sup>				40	71	1700		1700
Milligan, Clara A. & E. J. & John V. S.	4	WH WH SW <sup>y</sup>				40		1700		1700
Milligan, John V. S.	5	EH WH SW <sup>y</sup>				40		1640		1640
Pitts, George E.	6	Pt EH NE <sup>y</sup>				10		400		400
Phillips, Lewis S.	7	WH NW <sup>y</sup>				80		3400	800	4200
Russellville Bank	8	Pt SH				140		6800	300	7100
	8	Pt NE <sup>y</sup>				30				
Sutherland, Pearl S.	9	Pt EH NE <sup>y</sup>				31	09	1350		1350
Kritz, Chas. S.	10	Pt NH				80		2950	450	3400

SECTION No. 32

Congressional Township No. 17, R. 5

SCALE: Forty rods to an inch, or ten rods to a space, Congress Land, which is one mile square for a section.  
Number of acres in this section, according to United States Survey, \_\_\_\_\_



65



# MONTGOMERY COUNTY, INDIANA, 1932

Assessor's Plat-Book for Brown

Township No. \_\_\_\_\_

PT. WAYNE PLO. CO. PT. WAYNE, IND.


NAMES OF OWNERS	Number on Plat	DESCRIPTION	Section	Township	Range	Acres	Hundredths	Value of Lands	Value of Improvements	Value of Lands and Improvements
Bridges, Margaret	1	Pt EH	33	17	5	160		5900	950	6850
Deer, George W.	2	WH SW <sup>4</sup>				80		2640		2640
Mooreland, May C +	3	EH SW <sup>4</sup>				80		5300	950	6250
Florence M. Rudy	4	WH SE <sup>4</sup>				80				
Pitts, George Edgar	5	Pt WH NE <sup>4</sup>				10		430		430
Smith, Howard	6	EH NW <sup>4</sup> WH NE <sup>4</sup>				80 80		6700	400	7100
Sutherland, Carl D.	7	Pt WH NW <sup>4</sup>				70		3000	350	3350

666

SECTION No. 33

Congressional Township No. 17, R. 5

SCALE: Forty rods to an inch, or ten rods to a space, Congress Land, which is one mile square for a section.  
Number of acres in this section, according to United States Survey, \_\_\_\_\_



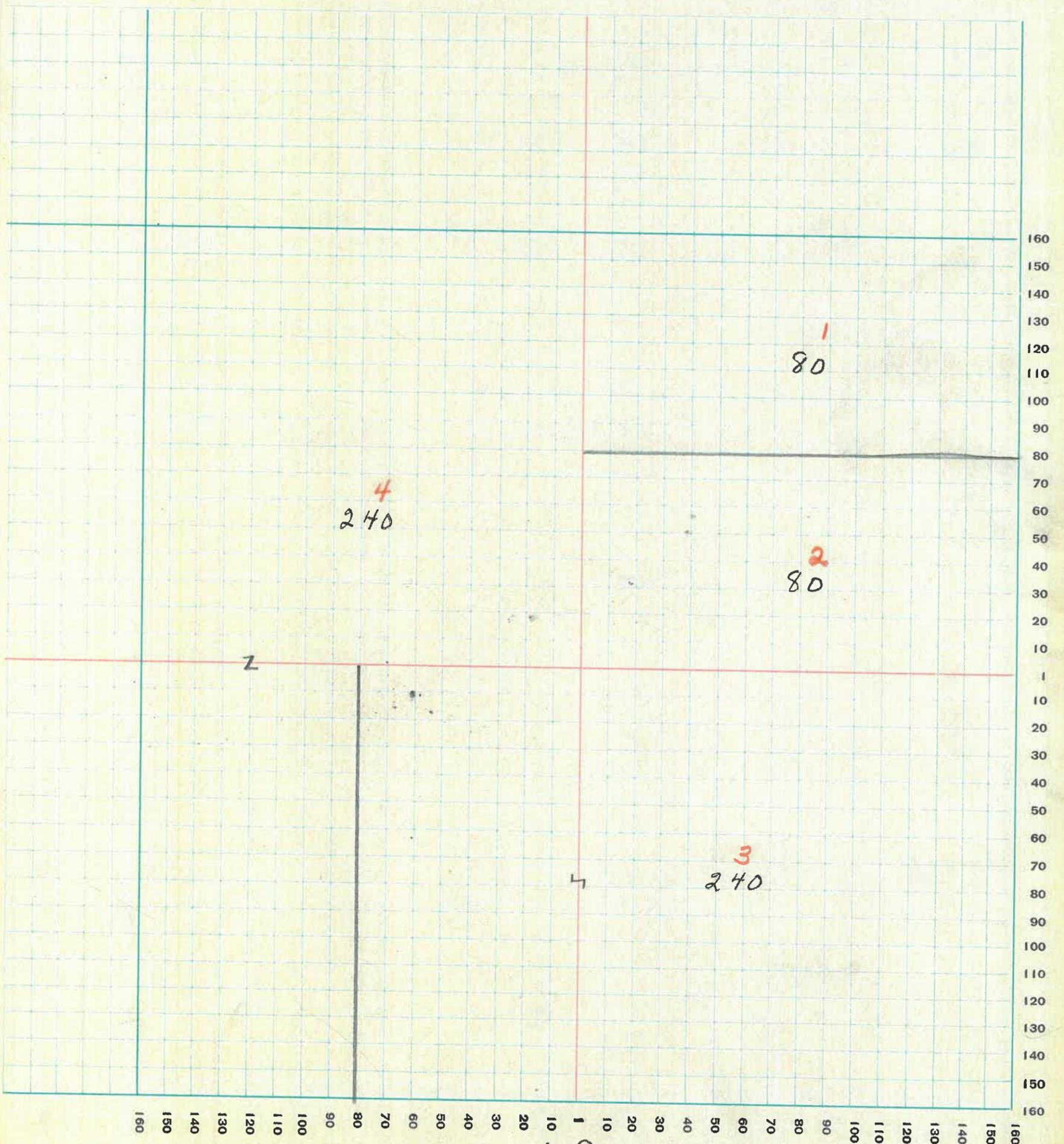
67



SECTION No. 34

Congressional Township No. 17, R. 5

SCALE: Forty rods to an inch, or ten rods to a space, Congress Land, which is one mile square for a section.  
Number of acres in this section, according to United States Survey, \_\_\_\_\_



69

# MONTGOMERY COUNTY, INDIANA, 1932

Assessor's Plat-Book for Brown Township No. \_\_\_\_\_

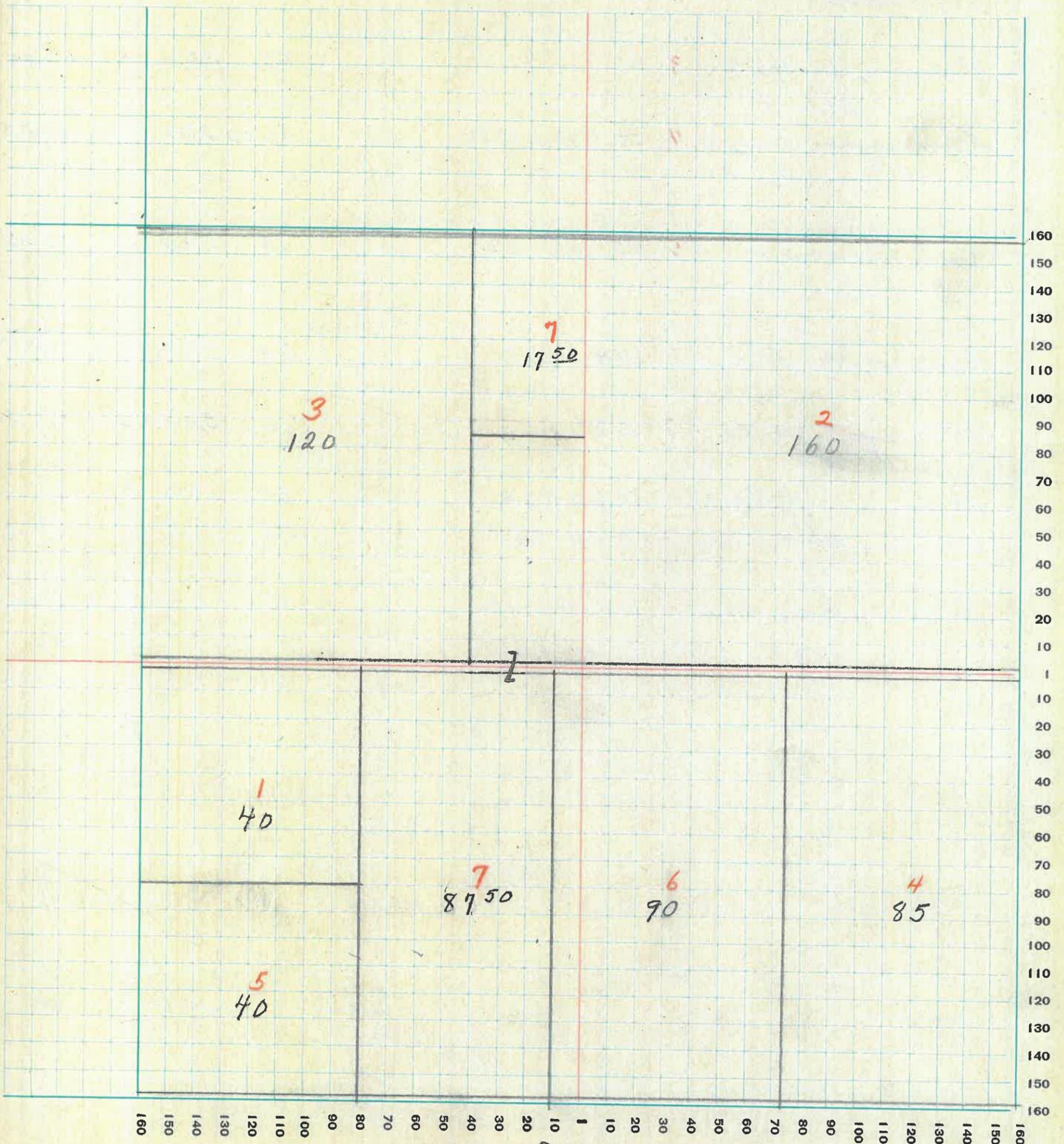
PT. WAYNE FIG. CO. FT. WAYNE, IND.

NAMES OF OWNERS	Number on Plat	DESCRIPTION	Section	Township	Range	Acres	Hundredths	Value of Lands	Value of Improvements	Value of Lands and Improvements
Caldwell, William C. + Miriam E.	1	NW <sup>4</sup> SW <sup>4</sup>	35	17	5	40		1520	600	2120
Evans, Henry	2	Pt NE <sup>4</sup>				160		6080	1000	7080
Saley, James H.	3	Pt NW <sup>4</sup>				120		4600	950	5550
Munns, Mabel C.	4	<del>Pt</del> EH SE <sup>4</sup> Pt EH SE <sup>4</sup>				80 5		3450		3450
Pointer, Paris + Dean	5	SW <sup>4</sup> SW <sup>4</sup>				40		1500	700	2200
Rivers, Otto	6	Pt SH				90		3500	200	3700
Snader, Morton E.	7	Pt EH NW <sup>4</sup> Pt WH				17 87		50600 3150	100 600	700 3750

SECTION No. 35

Congressional Township No. 17, R. 5

SCALE: Forty rods to an inch, or ten rods to a space, Congress Land, which is one mile square for a section.  
Number of acres in this section, according to United States Survey, \_\_\_\_\_



# MONTGOMERY COUNTY, INDIANA, 1932

Assessor's Plat-Book for Brown Township No. \_\_\_\_\_

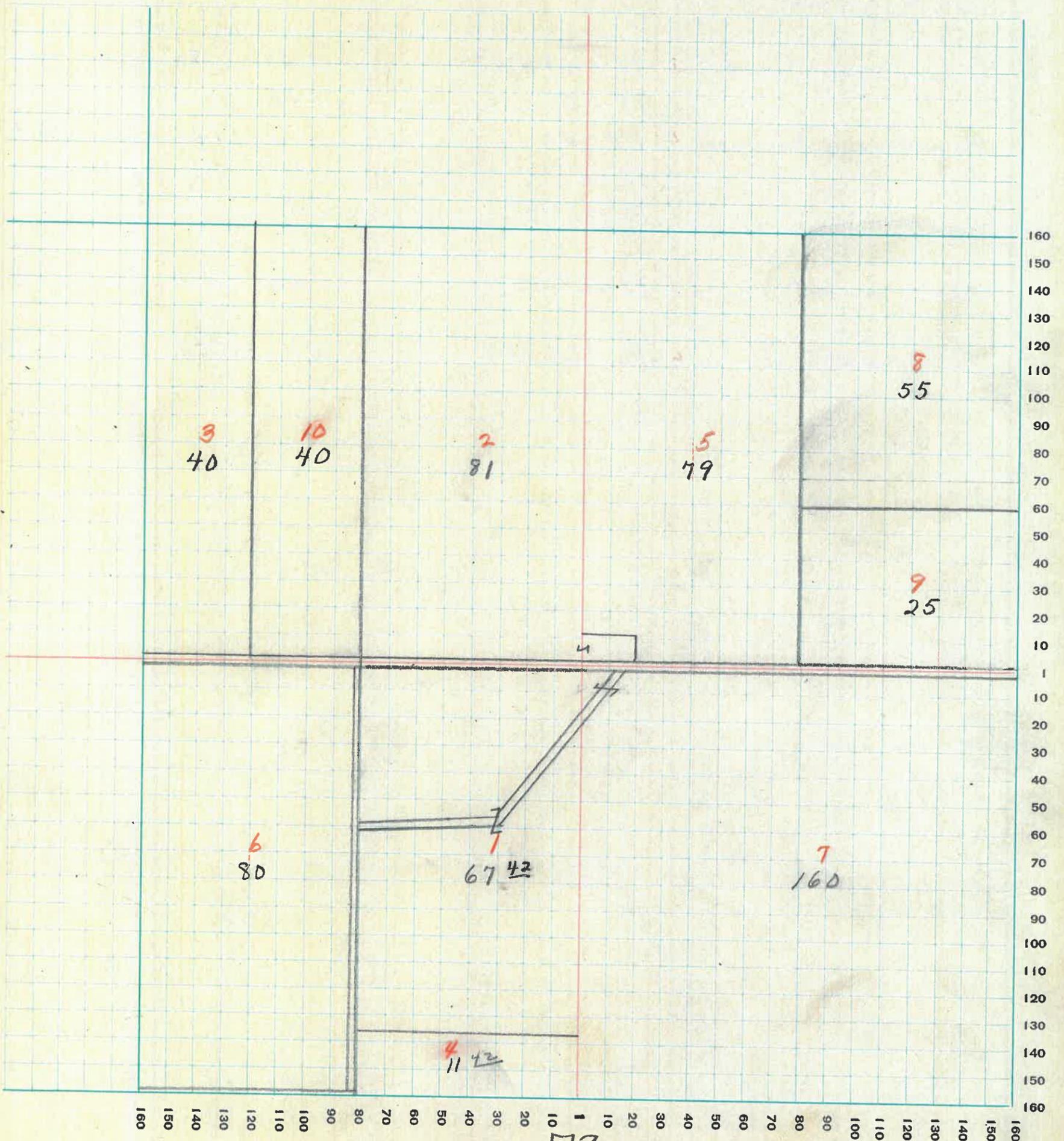
PT. WAYNE PFG. CO. FT. WAYNE, IND.

NAMES OF OWNERS	Number on Plat	DESCRIPTION	Section	Township	Range	Acres	Hundredths	Value of Lands	Value of Improvements	Value of Lands and Improvements
Prudential Ins. Co of A.	1	Pt EH SW <sup>4</sup>	36	17	5	67	42	1800	300	2100
Leighty, Everett, Walter + Ivan	2	Pt EH NW <sup>4</sup> NE <sup>4</sup>				81		2850	450	3300
Shannon, Donald A. + John F.	3	Pt				40		1580		1580
Flannigan, Henry A. + Corniola F.	4	Pt EH SW <sup>4</sup>				11	42	230	600	830
Kent, Oscar E. + Ailsa F.	5	Pt WH SE <sup>4</sup>				79		2850	750	3600
Munne, Mable C.	6	WH SW <sup>4</sup>				80		3200	950	4150
Aetna Life Ins. Co.	7	SE <sup>4</sup>				160		3200	1500	4700
Straughan, Robert S.	8	Pt EH NE <sup>4</sup>				55		2000	500	2500
Straughan, Robert S. + Mary	7	Pt EH NE <sup>4</sup>				25		900		900
Shannon, Nellie et al	10	EH WH NW <sup>4</sup>				40		1550	800	2350

SECTION No. 36

Congressional Township No. 17, R. 5

SCALE: Forty rods to an inch, or ten rods to a space, Congress Land, which is one mile square for a section.  
Number of acres in this section, according to United States Survey, \_\_\_\_\_



73



# MONTGOMERY COUNTY, INDIANA, 1932

Assessor's Plat-Book for Brown Township No. \_\_\_\_\_

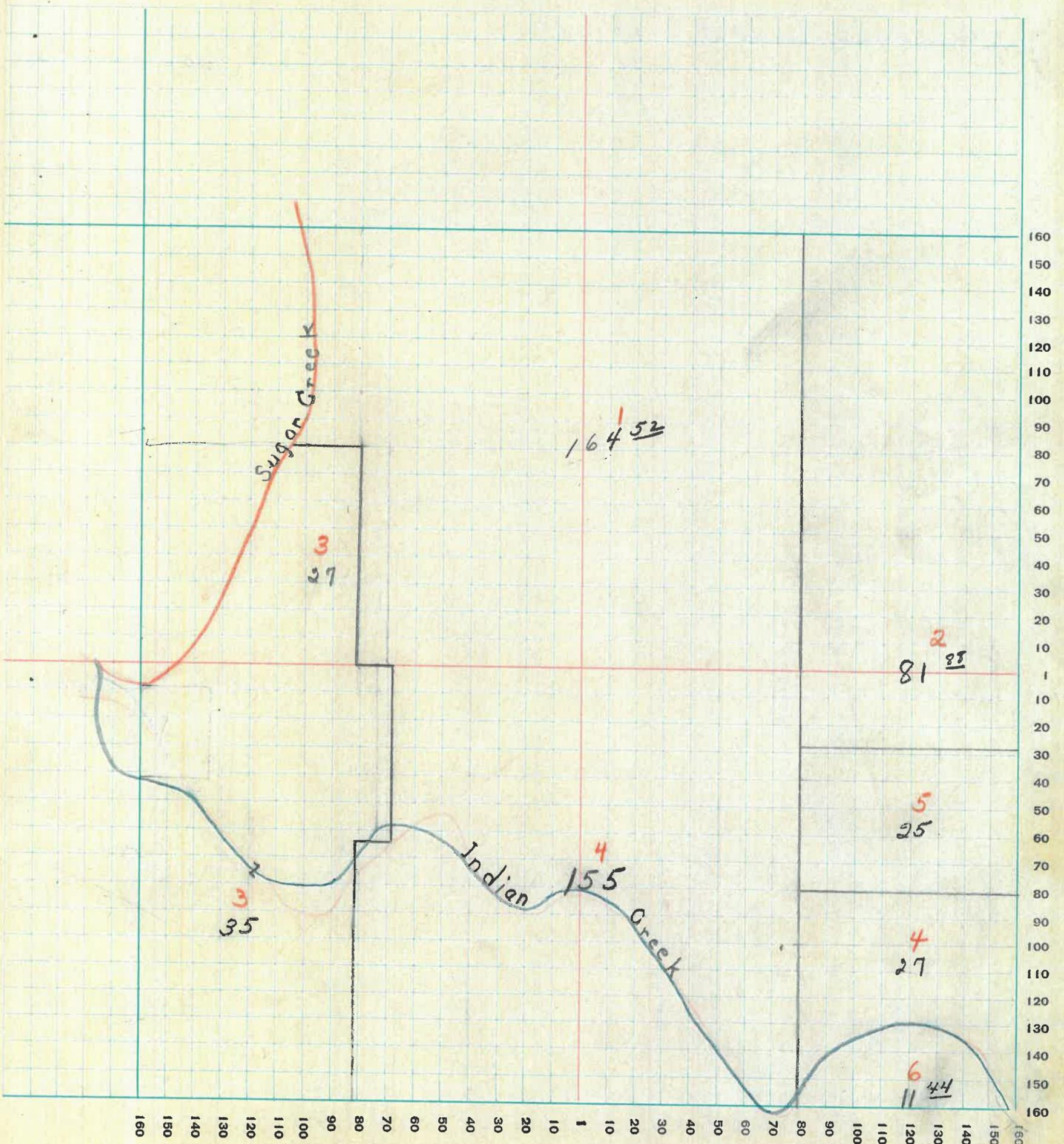
PT. WAYNE PLS. CO. PT. WAYNE, IND.

NAMES OF OWNERS	Number on Plat	DESCRIPTION	Section	Township	Range	Acres	Hundredths	Value of Lands	Value of Improve-ments	Value of Lands and Improve-ments
Claypool, Melvyl L.	1	WH NE <sup>4</sup> EH NW <sup>4</sup>			176			164 52 500		500
Aetna Life Ins. Co.	2	Pt EH						81 98 540		540
Hasselmann, Frank B.	3	Pt SW <sup>4</sup> NW <sup>4</sup> Pt SE <sup>4</sup>				27 35	80	100		80 100
Hasselmann, Lawrence	4	EH SW <sup>4</sup> Pt SH Pt SE <sup>4</sup> SE <sup>4</sup>				40 115 27	120	340 200		120 540 80
Lins, Albert	5	Pt NE <sup>4</sup> SE <sup>4</sup>				25	100			100
Peterman, C. C.	6	Pt SE <sup>4</sup> SE <sup>4</sup>				11	44 40			40

SECTION No. 1

Congressional Township No. 17, R. 6

SCALE: Forty rods to an inch, or ten rods to a space, Congress Land, which is one mile square for a section.  
Number of acres in this section, according to United States Survey, \_\_\_\_\_



# MONTGOMERY COUNTY, INDIANA, 1932

Assessor's Plat-Book for Brown Township No. \_\_\_\_\_

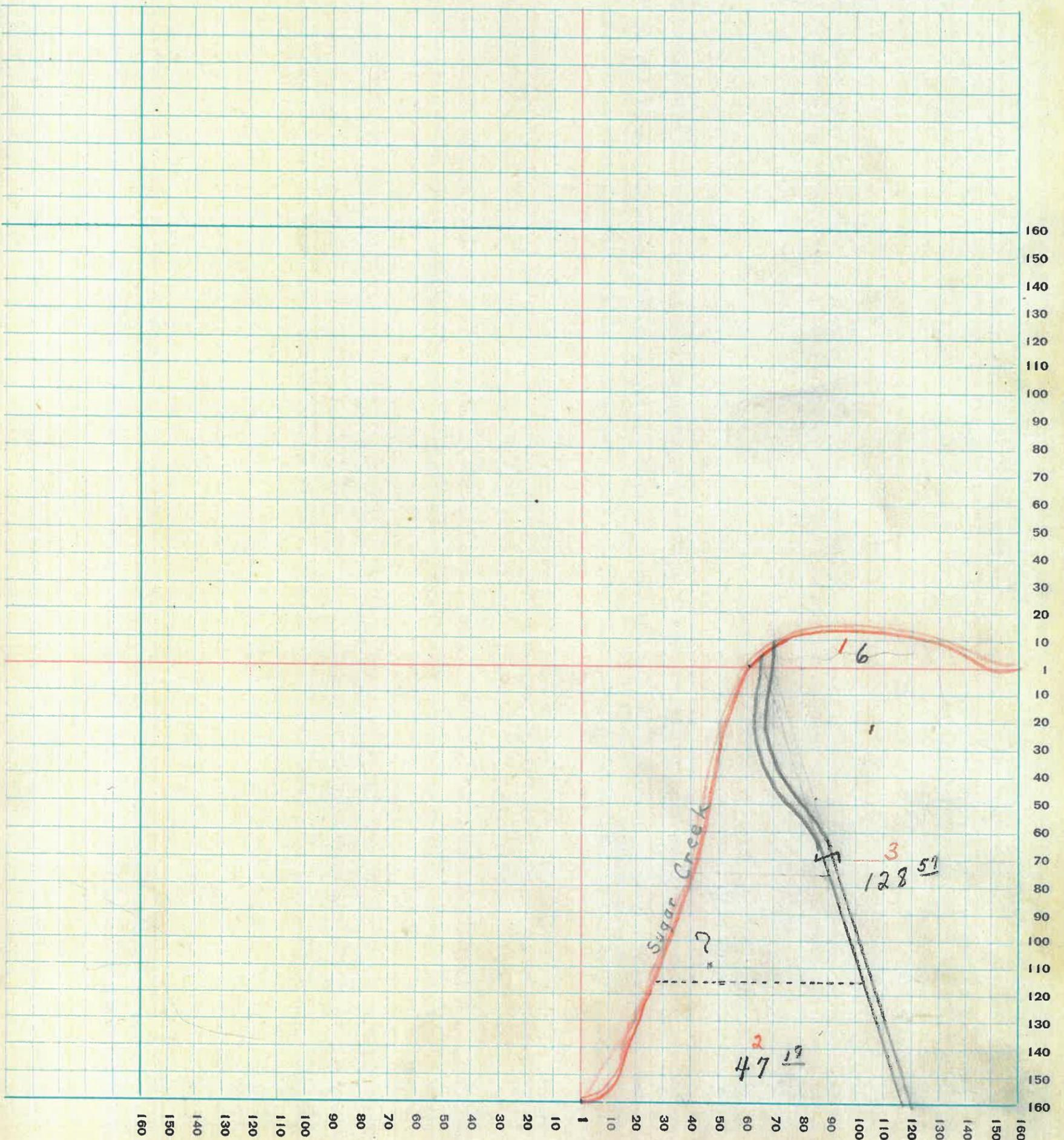
FT. WAYNE FIG. CO. FT. WAYNE, IND.

NAMES OF OWNERS	Number on Plat	DESCRIPTION	Section	Township	Range	Acres	Hundredths	Value of Lands	Value of Improvements	Value of Lands and Improvements
Baker, Albert	1	Pt SE 4	2	17	6	6		60	150	210
Hallet, H. P.	2	Pt SE 4					47 18	140		140
Hasselman, Frank J.	3	Pt SE 4				73		360		360
		Pt SE 4 SW 4				20		100		100
		Pt SE 4				35 57	180	1120	1300	

SECTION No. 2

Congressional Township No. 17, R. 6

SCALE: Forty rods to an inch, or ten rods to a space, Congress Land, which is one mile square for a section.  
Number of acres in this section, according to United States Survey, \_\_\_\_\_



77

# MONTGOMERY COUNTY, INDIANA, 1932

Assessor's Plat-Book for Brown

Township No. \_\_\_\_\_

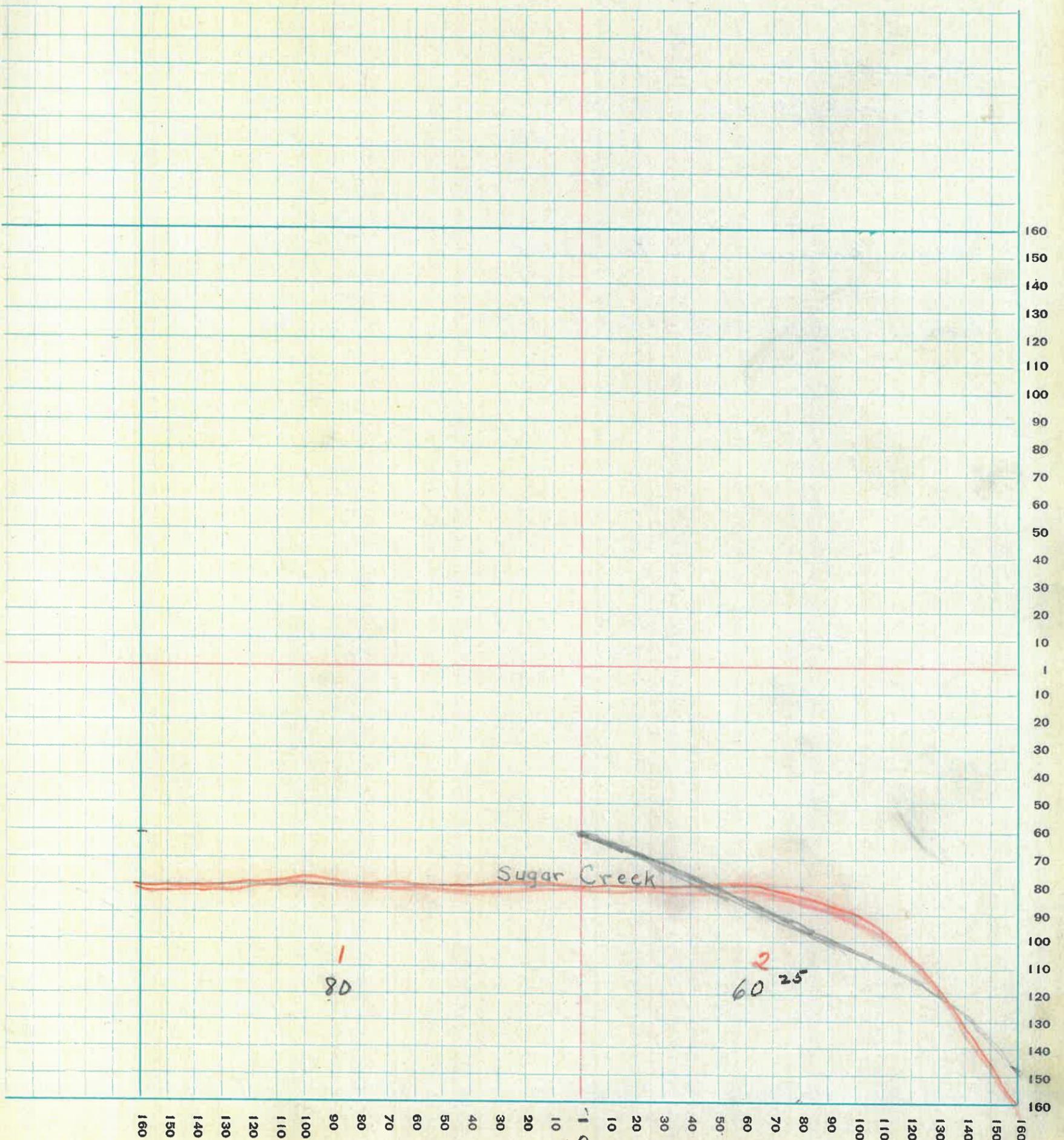
FT. WAYNE PLAT. CO. FT. WAYNE, IND.

NAMES OF OWNERS	Number on Plat	DESCRIPTION	Section	Township	Range	Acres	Hundredths	Value of Lands	Value of Improve-ments	Value of Lands and Improve-ments
Dryer, Chas. A.	1	SH SW <sup>4</sup>	3	17	6	80	240			240
Garland Dell Mineral	2	Pt SH SE <sup>4</sup>				60	25	180		180
Springer Ass.		SH SE <sup>4</sup> <i>ann.</i>				13	75	50		50

SECTION No. 3

Congressional Township No. 17, R. 6

SCALE: Forty rods to an inch, or ten rods to a space, Congress Land, which is one mile square for a section.  
Number of acres in this section, according to United States Survey, \_\_\_\_\_



# MONTGOMERY COUNTY, INDIANA, 1932

Assessor's Plat-Book for Brown

Township No. \_\_\_\_\_

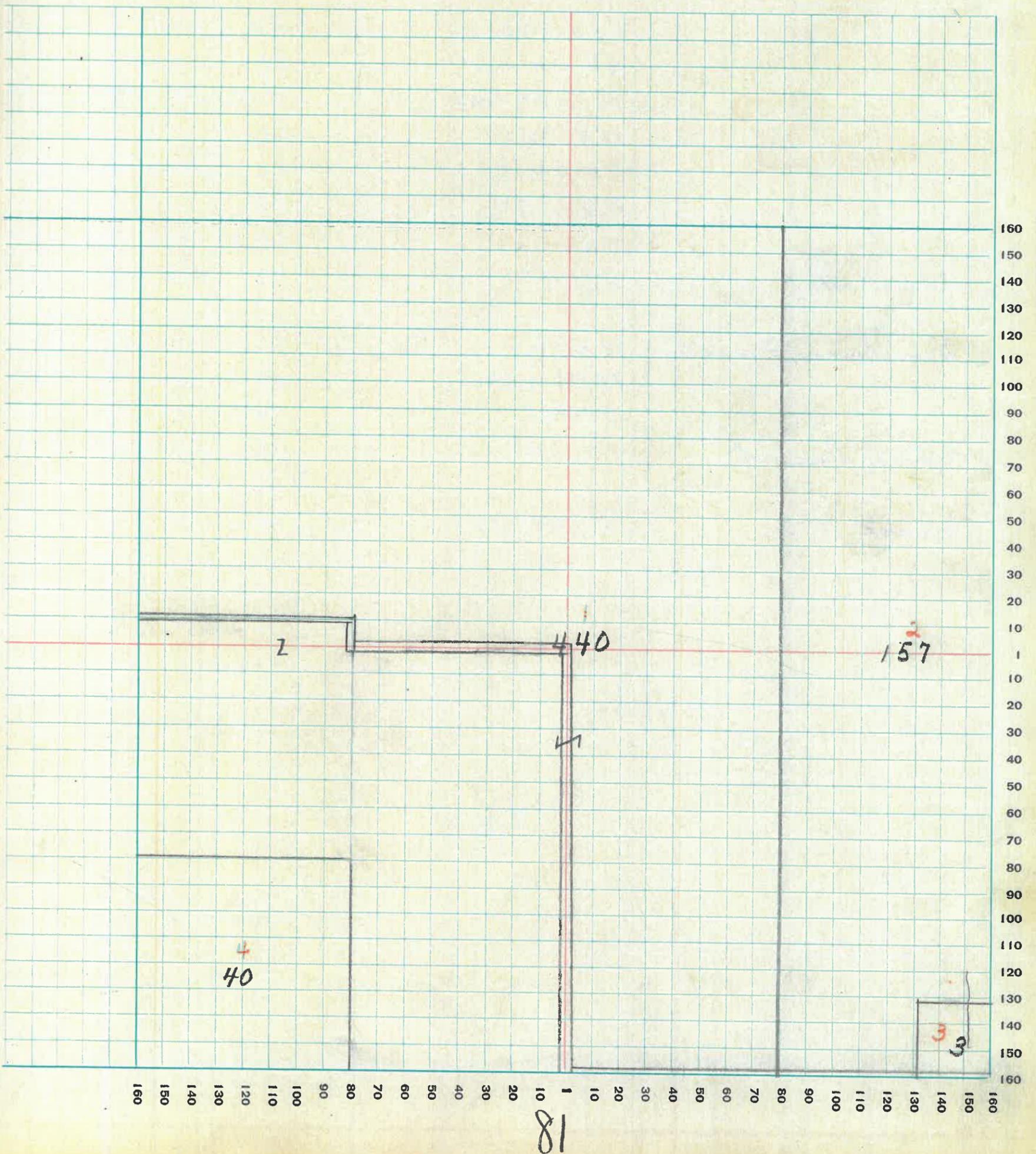
PT. WAYNE FIG. CO. PT. WAYNE, IND.

NAMES OF OWNERS	Number on Plat	DESCRIPTION	Section	Township	Range	Acres	Hundredths	Value of Lands	Value of Improvements	Value of Lands and Improvements
<i>Dryer, Chas A.</i>	1	<i>Pt</i>	10	17	5	60		5300	1600	6900
		<i>Pt</i>				280				
		<i>Pt</i>				60				
		<i>NW<sup>4</sup> SW<sup>4</sup></i>				40				
<i>Harland Bells Mineral Springs</i>	2	<i>Pt EH NE<sup>4</sup></i>				6		50		
		<i>Pt NE<sup>4</sup></i>				5		40		
		<i>Pt EH NE<sup>4</sup></i>				69		520		
		<i>Pt EH SE<sup>4</sup></i>				77		600	1500	
<i>Moore, Harriet</i>	3	<i>Pt EH SE<sup>4</sup></i>				3		50		50
<i>Hume, Chas John Samuel</i>	4	<i>SH WH SW<sup>4</sup></i>				40		680		680

SECTION No. 10

Congressional Township No. 17, R. 56

SCALE: Forty rods to an inch, or ten rods to a space, Congress Land, which is one mile square for a section.  
Number of acres in this section, according to United States Survey, \_\_\_\_\_





# MONTGOMERY COUNTY, INDIANA, 1932

Assessor's Plat-Book for Brown Township No. \_\_\_\_\_

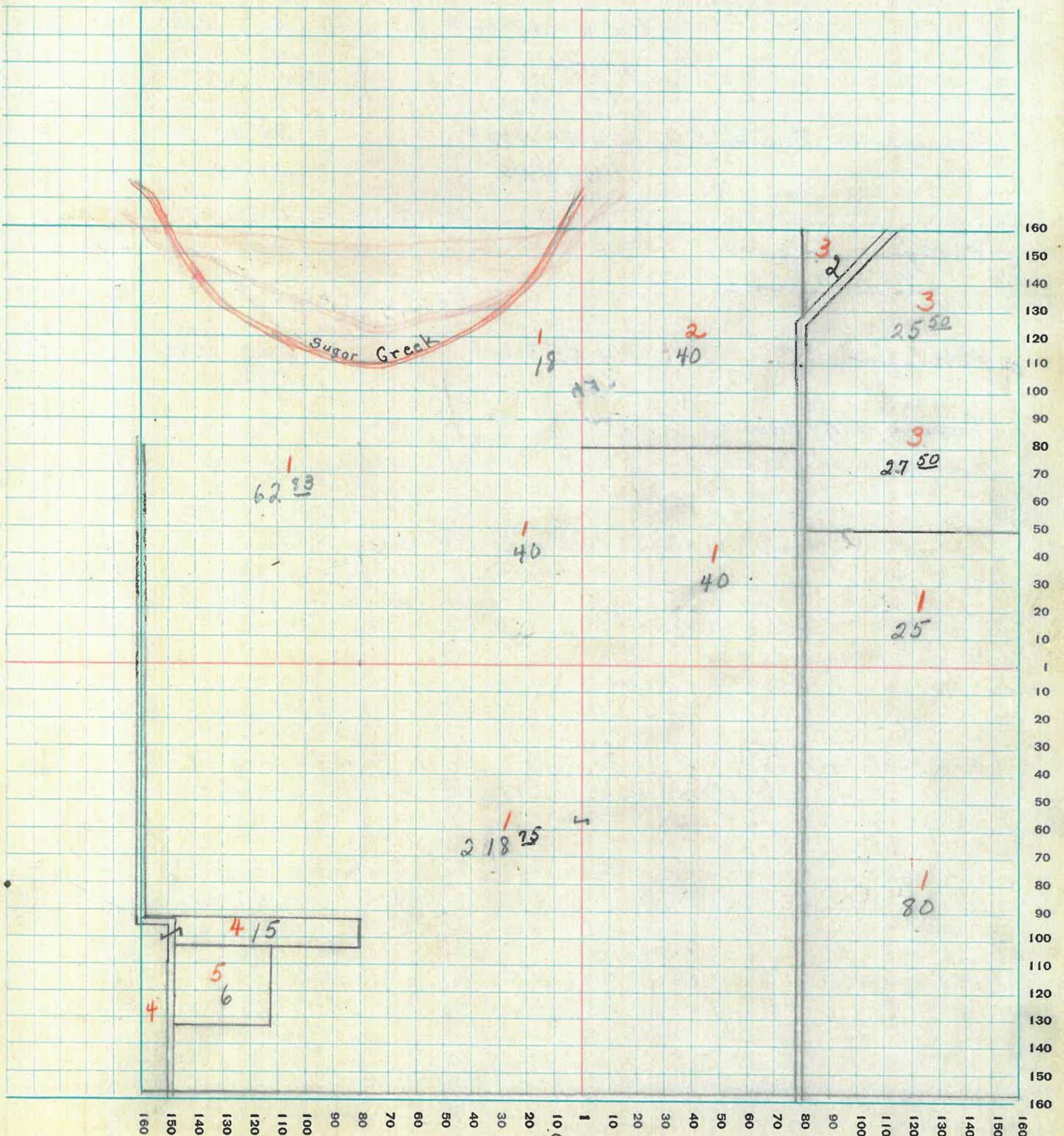
PT. WAYNE PLG. CO. PT. WAYNE, IND.

NAMES OF OWNERS	Number on Plat	DESCRIPTION	Section	Township	Range	Acres	Hundredths	Value of Lands	Value of Improvements	Value of Lands and Improvements	
<i>Garland Bell Mineral Springs</i>	1	<i>SE<sup>4</sup> NW<sup>4</sup></i>	11	17	6	40		600		600	
		<i>Pt SW<sup>4</sup> NW<sup>4</sup></i>				18		270		270	
		<i>Pt EH NE<sup>4</sup></i>				25		230	450	680	
		<i>SW<sup>4</sup> NE<sup>4</sup></i>				40		360		360	
		<i>SH EH SE<sup>4</sup></i>				40		800		800	
		<i>NH EH SE<sup>4</sup></i>				40					
		<i>Pt SW<sup>4</sup> SW<sup>4</sup></i>				18	75	380	750	1130	
		<i>WH SE<sup>4</sup></i>				80					
		<i>EH SW<sup>4</sup></i>				80			3600	1050	4650
		<i>NW<sup>4</sup> SW<sup>4</sup></i>				40					
		<i>Pt WH</i>			62	83	2500	9000	11500		
<i>Hallet, H. P.</i>	2	<i>Pt NH</i>				40		120	220	340	
<i>Hasselman, Frank L.</i>	3	<i>Pt NE<sup>4</sup></i>				25	50	260	220	480	
		<i>Pt EH NE<sup>4</sup></i>				27	50	280		280	
		<i>Pt NE<sup>4</sup></i> <i>work</i>				2		20		20	
<i>Moore, Harriet</i>	4	<i>Pt SW<sup>4</sup></i>				15		230	150	380	
<i>Moore, R. L.</i>	5	<i>Pt SW<sup>4</sup> SW<sup>4</sup></i>				6		90		90	

SECTION No. 11

Congressional Township No. 17, R. 6

SCALE: Forty rods to an inch, or ten rods to a space, Congress Land, which is one mile square for a section.  
Number of acres in this section, according to United States Survey, \_\_\_\_\_



# MONTGOMERY COUNTY, INDIANA, 1932

Assessor's Plat-Book for Brown Township No. \_\_\_\_\_

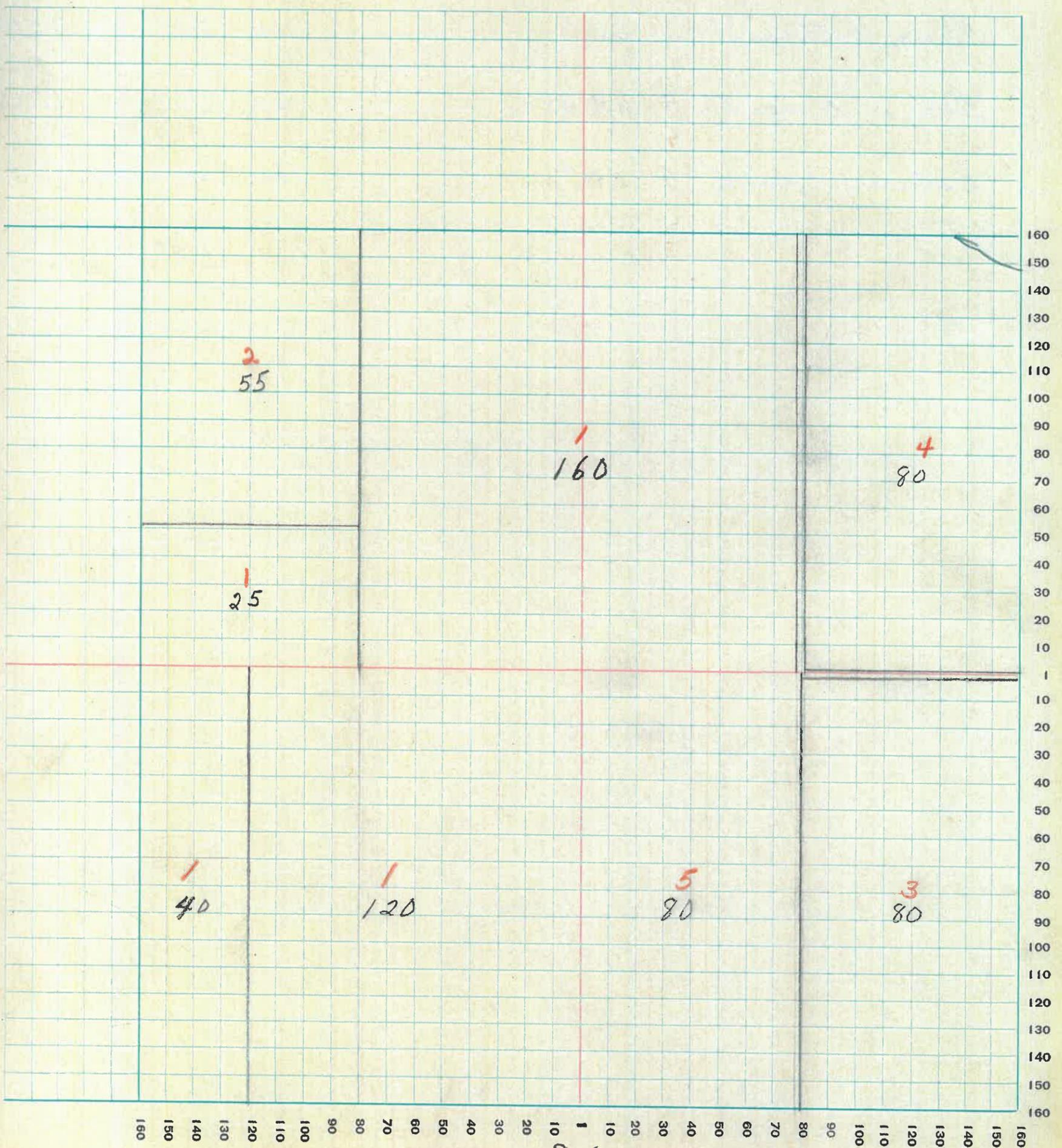
PT. WAYNE FIG. CO. PT. WAYNE, IND.

NAMES OF OWNERS	Number on Plat	DESCRIPTION	Section	Township	Range	Acres	Hundredths	Value of Lands	Value of Improvements	Value of Lands and Improvements
<i>Garland Dell Mineral Springs</i>	1	<i>Pt WH NW<sup>4</sup></i>				25		130		130
		<i>EH SW<sup>4</sup></i>				80		800		800
		<i>EH VH SW<sup>4</sup></i>				40		400	160	560
		<i>WH NW<sup>4</sup></i>				160		800	100	900
		<i>SH WH WH SW<sup>4</sup></i>				20		200		200
		<i>NH WH SW<sup>4</sup></i>				20		200		200
<i>Hasselmen, Frank S.</i>	2	<i>Pt NW<sup>4</sup> NW<sup>4</sup></i>				27 50		500		500
		<i>Pt WH NW<sup>4</sup></i>				27 50				
<i>Mulligan, George + Jude Canine</i>	3	<i>EH SE<sup>4</sup></i>				80		1200	370	1570
<i>Peterman, C.C.</i>	4	<i>EH NE<sup>4</sup></i>				80		240	300	540
<i>Canine, A.M. + Robert L</i>	5	<i>Pt WH SE<sup>4</sup></i>				80		1200	900	2100

SECTION No. 12

Congressional Township No. 17, R. 6

SCALE: Forty rods to an inch, or ten rods to a space, Congress Land, which is one mile square for a section.  
Number of acres in this section, according to United States Survey, \_\_\_\_\_




85



SECTION No. 13

Congressional Township No. 17, R. ~~X~~ 6

SCALE: Forty rods to an inch, or ten rods to a space, Congress Land, which is one mile square for a section.  
Number of acres in this section, according to United States Survey, \_\_\_\_\_



87

# MONTGOMERY COUNTY, INDIANA, 1932

Assessor's Plat-Book for Brown Township No. \_\_\_\_\_


PT. WAYNE REG. CO. PT. WAYNE, IND.

NAMES OF OWNERS	Number on Plat	DESCRIPTION	Section	Township	Range	Acres	Hundredths	Value of Lands	Value of Improvements	Value of Lands and Improvements
<i>Cloce, Lusinda</i>	1	<i>Pt N H</i>	14	17	6	100	11	3200		3200
<i>Garland Dell Mineral Spring</i>	2	<i>WH WH NW<sup>4</sup></i>				40		720		720
<i>Coons, Harry &amp; Doyle</i>	3	<i>Pt N H</i>				100		3400	370	3770
<i>Deer, George W.</i>	4	<i>Pt SE<sup>4</sup> SE<sup>4</sup></i>				50 80		5500	700	6200
<i>Burnam, Leonard G</i>	5	<i>EH WH NW<sup>4</sup></i>				80		1430	370	1800
<i>The Mutual Benefit Life Ins. Co.</i>	6	<i>Pt SH</i>				190		7980	520	8500

SECTION No. 14

Congressional Township No. 17, R. 6

SCALE: Forty rods to an inch, or ten rods to a space, Congress Land, which is one mile square for a section.  
Number of acres in this section, according to United States Survey, \_\_\_\_\_



89






SECTION No. 15

Congressional Township No. 17, R. 6

SCALE: Forty rods to an inch, or ten rods to a space, Congress Land, which is one mile square for a section.  
Number of acres in this section, according to United States Survey, \_\_\_\_\_



91

# MONTGOMERY COUNTY, INDIANA, 1932

Assessor's Plat-Book for Brown Township No. \_\_\_\_\_

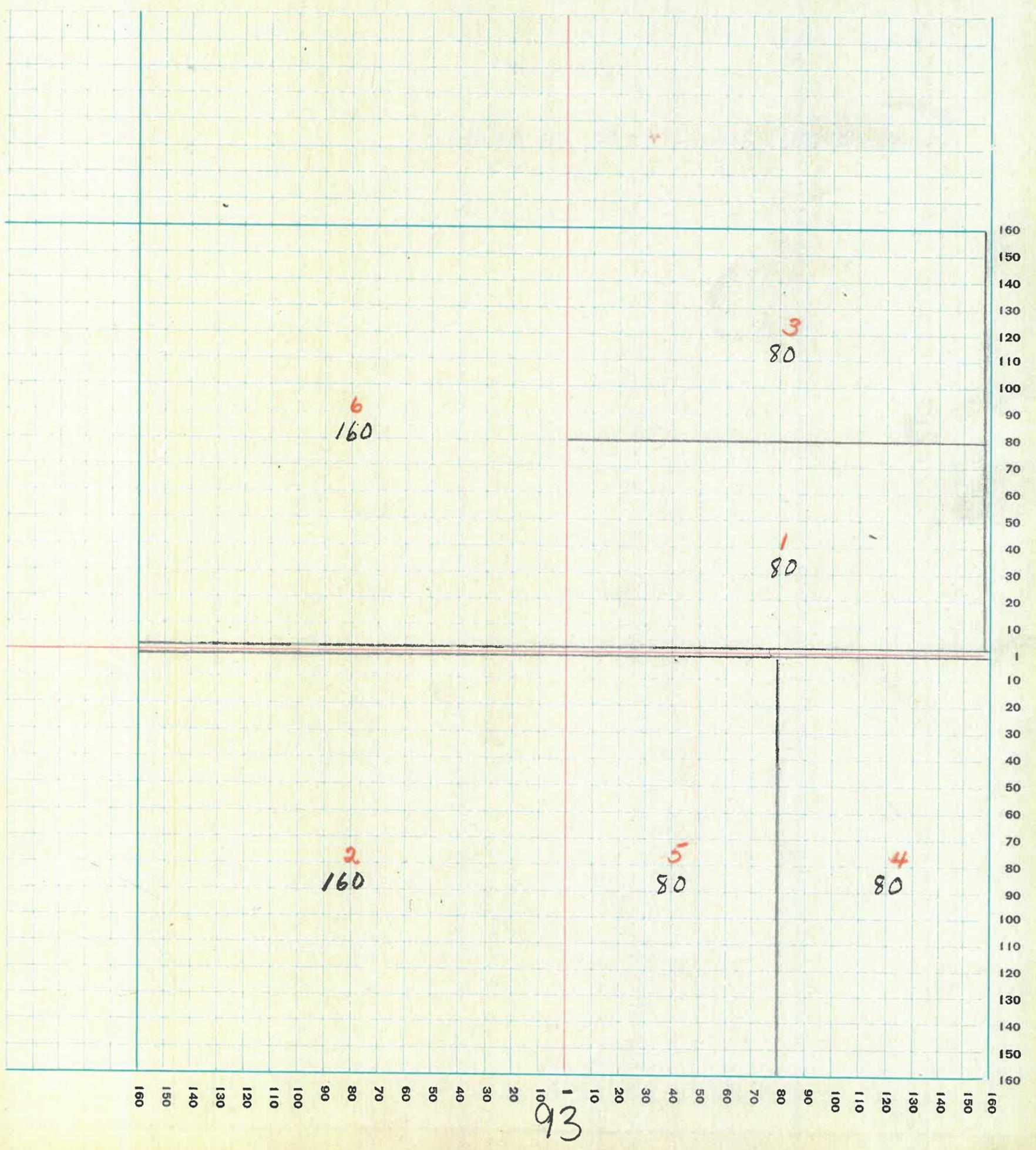
PT. WAYNE FIG. CO. PT. WAYNE, IND.

NAMES OF OWNERS	Number on Plat	DESCRIPTION	Section	Township	Range	Acres	Hundredths	Value of Lands	Value of Improvements	Value of Lands and Improvements
Burford, J. M + Charlotte B.	1	SH NE <sup>4</sup>	22	17	6	80		2800	820	3620
Bankers Trust Co.	2	SW <sup>4</sup>				160		3680	1200	4880
Durham, Sarah	3	WH NE <sup>4</sup>				80		2240	820	3060
Aetna, Life Ins. Co.	4	Pt SE <sup>4</sup>				80		2200	1120	3320
Mitchell, Jesse	5	Pt EH				80		1950	700	2650
Etter, L. B.	6	NW <sup>4</sup>				160		4500	100	4600

SECTION No. 22

Congressional Township No. 17, R. 8

SCALE: Forty rods to an inch, or ten rods to a space, Congress Land, which is one mile square for a section.  
Number of acres in this section, according to United States Survey, \_\_\_\_\_



# MONTGOMERY COUNTY, INDIANA, 1932

Assessor's Plat-Book for Brown Township No. \_\_\_\_\_


PT. WAYNE FIG. CO. PT. WAYNE, IND.

NAMES OF OWNERS	Number on Plat	DESCRIPTION	Section	Township	Range	Acres	Hundredths	Value of Lands	Value of Improvements	Value of Lands and Improvements
Deer, George W.	1	Pt NH	23	17	6	210		6000	1200	7200
Aetna Life Ins. Co.	2	WH SW <sup>4</sup>				80		2200		2200
Moser, Mary M.	3	SE <sup>4</sup> EH SW <sup>4</sup>				160 80		5100 2100	900	6000 2100
The Mutual Benefit Life Ins. Co.	4	Pt WH EH NW <sup>4</sup> WH NW <sup>4</sup>				110		3000	1000	4000

SECTION No. 23

Congressional Township No. 17, R. 6

SCALE: Forty rods to an inch, or ten rods to a space, Congress Land, which is one mile square for a section.  
Number of acres in this section, according to United States Survey, \_\_\_\_\_



95

# MONTGOMERY COUNTY, INDIANA, 1932

Assessor's Plat-Book for Brown Township No. \_\_\_\_\_

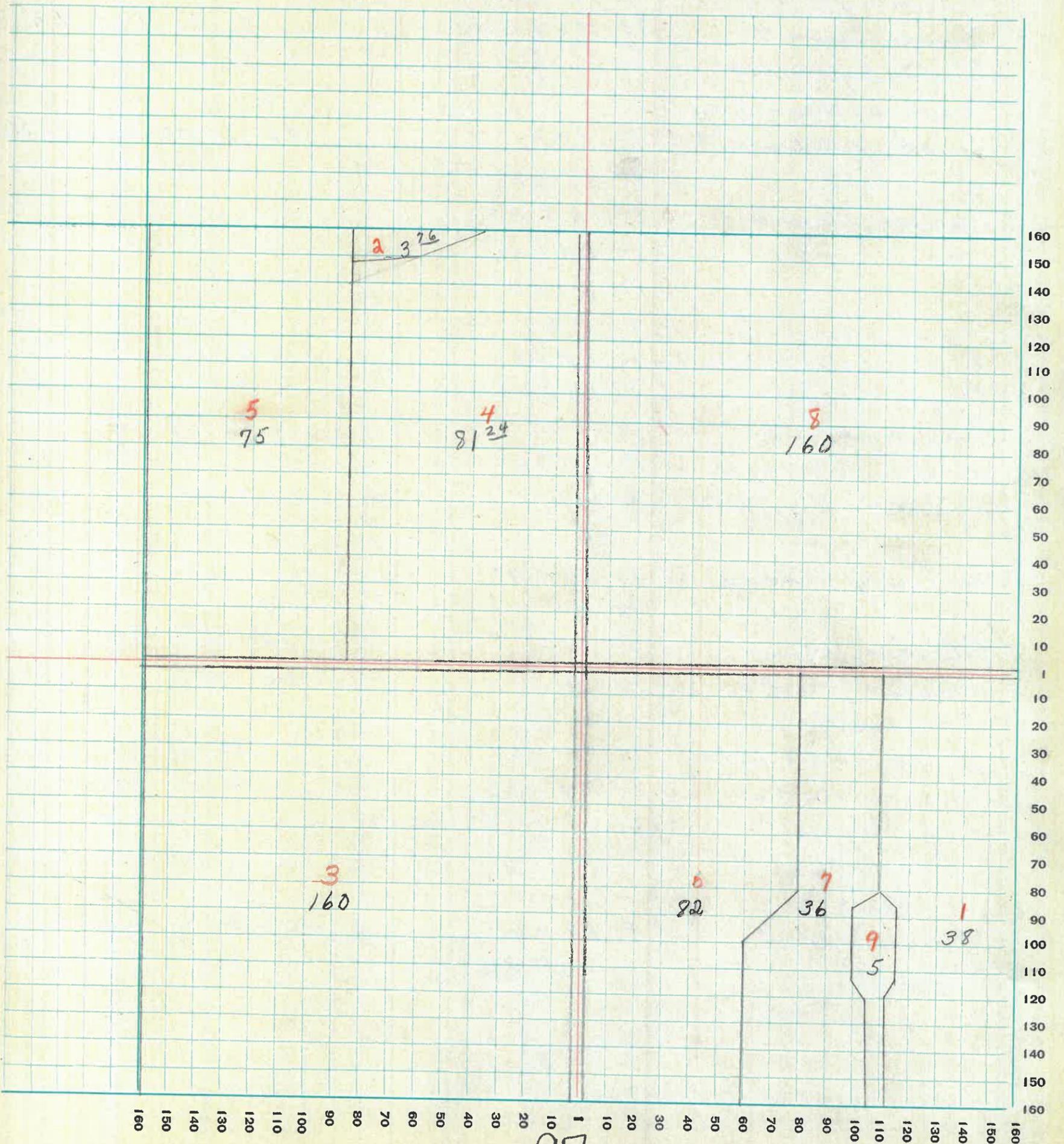
PT. WAYNE PLO. CO. PT. WAYNE, IND.

NAMES OF OWNERS	Number on Plat	DESCRIPTION	Section	Township	Range	Acres	Hundredths	Value of Lands	Value of Improve-ments	Value of Lands and Improve-ments
Conner, J. + M. A.	1	Pt EH SE <sup>4</sup>	24	17	6	38		1100	600	1700
Deer, George W.	2	Pt EH NW <sup>4</sup>					376	80		80
Fudge, Harry Foster + Gladys Fisher F.	3	WH SW <sup>4</sup> EH SW <sup>4</sup>				80		5600	1600	7200
Jarris, Edith	4	Pt NW <sup>4</sup>				81	24	3100	970	4070
Mason, Walter B.	5	Pt WH NW <sup>4</sup>				75		2250	600	2850
Oldshue, John L.	6	Pt SH				82		3000	700	3700
Oldshue, John L. 1/2 + Mary W. 1/2	7	Pt NE <sup>4</sup>				36		1000	2300	3300
Spencer, Mary Drew + Wilbur A.	8	NE <sup>4</sup>				160		5800	1100	6900
Union Church + Cemetery	9						5			

SECTION No. 24

Congressional Township No. 17, R. 6

SCALE: Forty rods to an inch, or ten rods to a space, Congress Land, which is one mile square for a section.  
Number of acres in this section, according to United States Survey, \_\_\_\_\_



97



# MONTGOMERY COUNTY, INDIANA, 1932

Assessor's Plat-Book for Brown Township No. \_\_\_\_\_

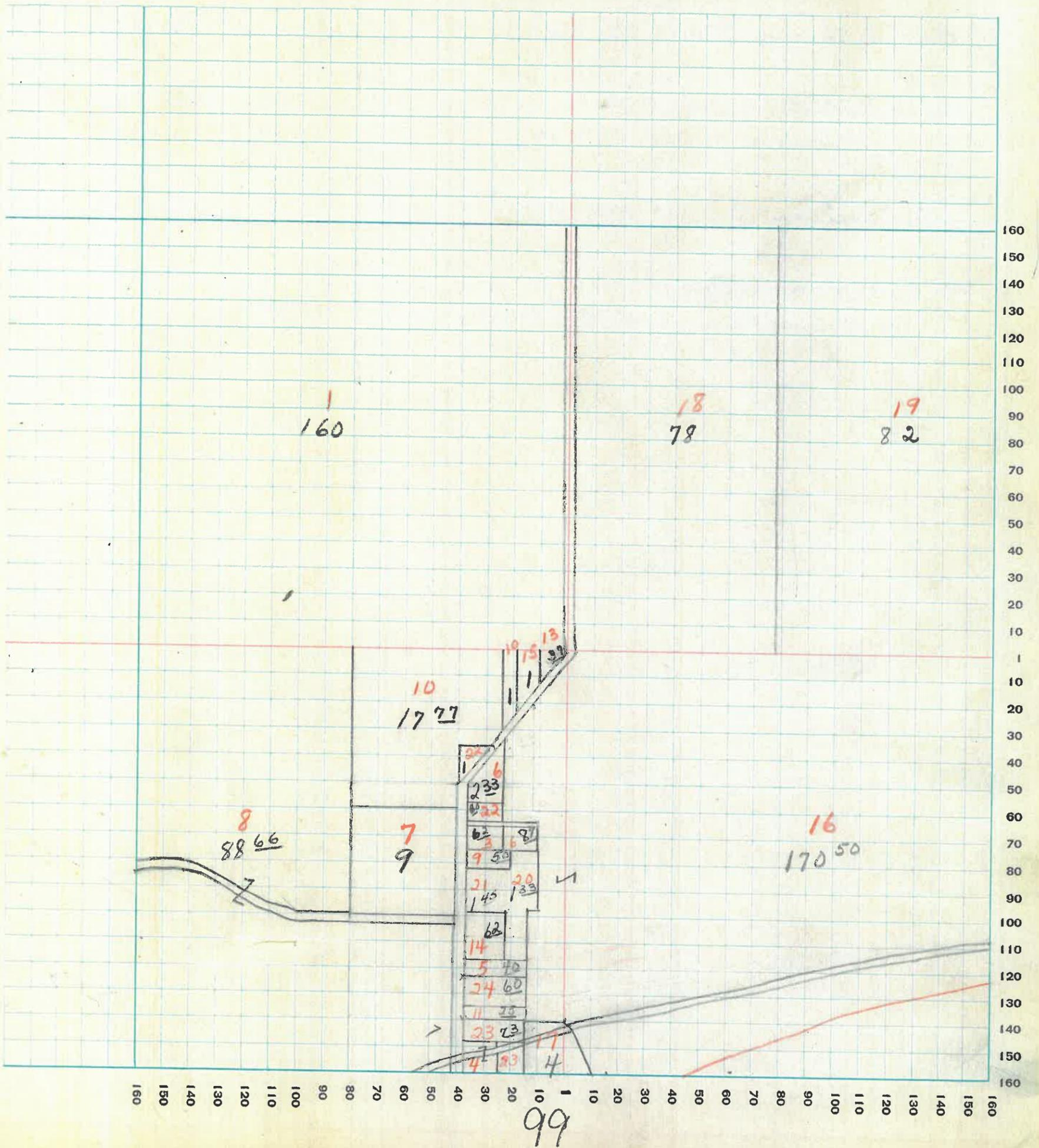
PT. WAYNE REG. CO., PT. WAYNE, IND.

NAMES OF OWNERS	Number on Plat	DESCRIPTION	Section	Township	Range	Acres	Hundredths	Value of Lands	Value of Improve-ments	Value of Lands and Improve-ments	
r Aetna Life Ins. Co.	1	NW <sup>4</sup>	25	17	6	160		3520	1400	4920	
Barr, Emma F.	2										
r Bacon, Lou. J.	3	Pt EH SW <sup>4</sup>					62	50	200	250	
r Milligan J. M. & Ruby A.	4	Pt EH SW <sup>4</sup>					33	20		20	
r Brown, Henriette	5	Pt SE <sup>4</sup> SW <sup>4</sup>					40	40	200	240	
r Blaydes, Roy & Mildred E.	6	Pt NE <sup>4</sup> NE <sup>4</sup> Pt EH SE <sup>4</sup>					2 32 87	140	450	590	
Cemetery, Maple Ridge	7						9				
r Louisville Joint Stock & Land	8	Pt SW <sup>4</sup>				88	66	1300	700	2000	
r Lee, John F.	9	Pt EH SW <sup>4</sup>					50	40	20	60	
r Lamson, Jennie	10	Pt EH SW <sup>4</sup>					1	40		40	
Chf		Pt EH SW <sup>4</sup>					550	620	1000	1620	
		Pt WH NE <sup>4</sup>					12	27			
r Lamson, Earl E.	11	Pt SH					25	20		20	
r Milligan, W <sup>m</sup> & Eva	12	Pt EH SE <sup>4</sup>					11	87	180	180	
r Mills, Andy	13	Pt NE <sup>4</sup> EH SW <sup>4</sup>					37	20		20	
r Trout, Roy B. & Ollie	14	Pt SW <sup>4</sup>					62	50	200	250	
r Miles, Andy & Mary L.	15	Pt EH SW <sup>4</sup>					1	50	450	500	
r LaFollette, George Ruskton	16	Pt NEH				170	50	2460		2460	
		SH.									
r McCarthy, S. Henry	17	Pt SH SW <sup>4</sup>					1	60	240	300	
		Pt NE <sup>4</sup>					3				
r Oldshue, John L.	18	Pt NE <sup>4</sup>					78	2950	350	3300	
r Oldshue, John L. & Mary W. 1/2	19	Pt SH					82	3200		3200	
r Simms, W <sup>m</sup> A. & Lulu	20	Pt EH SW <sup>4</sup>					1	33	60	60	
r Simms, Lulu	21	Pt EH SW <sup>4</sup>					1	45	100	370	470
r Sutz, Henry & R.	22	Pt EH SW <sup>4</sup>					60	30	100	130	
r Cotton, William & Martha J.	23	Pt EH SW <sup>4</sup>					73	60	150	210	
r Hester, Floyd L.	24	Pt EH SE <sup>4</sup>					30	60	150	210	
		Pt SE <sup>4</sup> SW <sup>4</sup>					30				

SECTION No. 25

Congressional Township No. 17, R. 6

SCALE: Forty rods to an inch, or ten rods to a space, Congress Land, which is one mile square for a section.  
Number of acres in this section, according to United States Survey, \_\_\_\_\_



# MONTGOMERY COUNTY, INDIANA, 1932

Assessor's Plat-Book for Brown Township No. \_\_\_\_\_

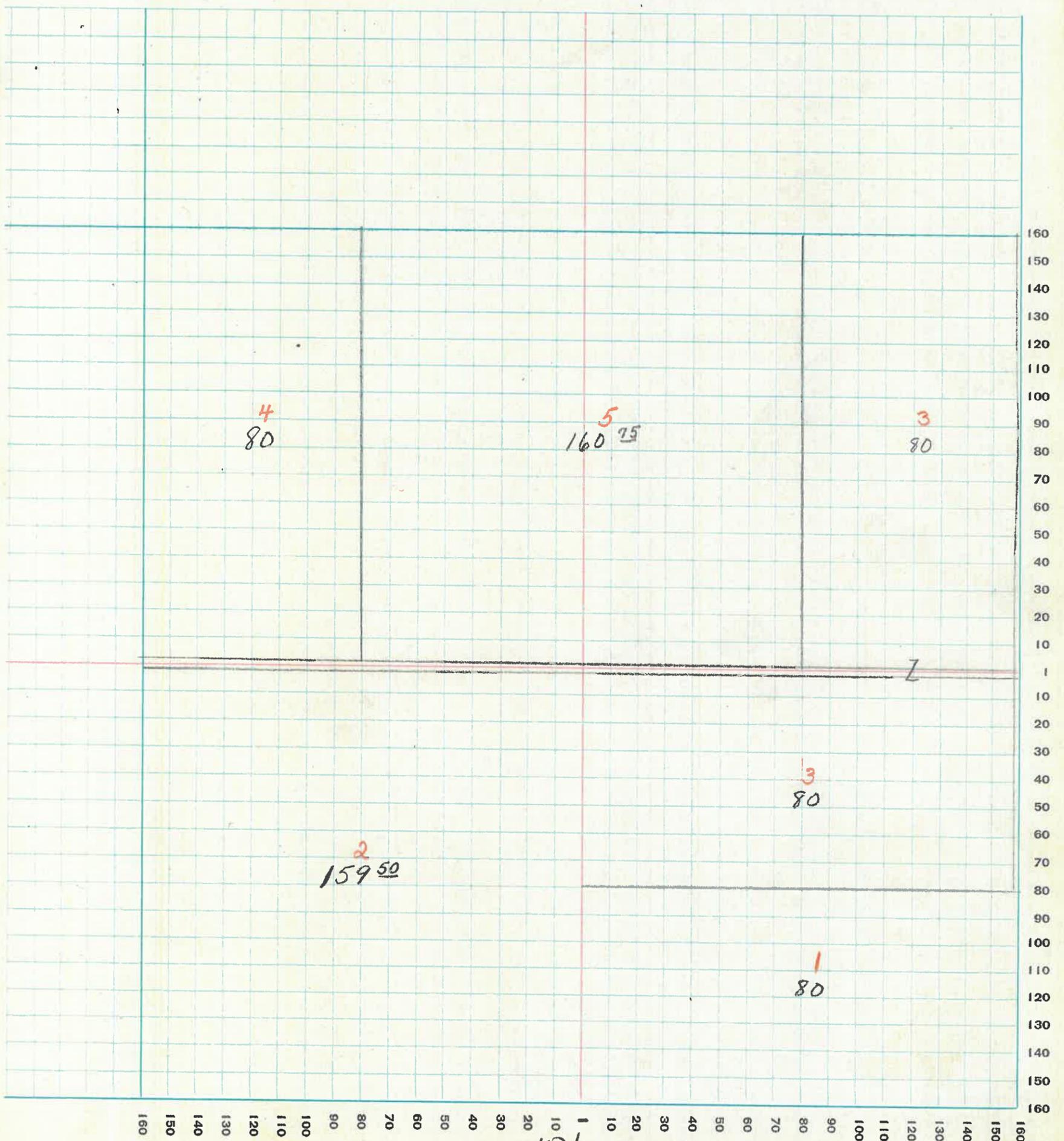
PT. WAYNE PLO. CO. PT. WAYNE, IND.

NAMES OF OWNERS	Number on Plat	DESCRIPTION	Section	Township	Range	Acres	Hundredths	Value of Lands	Value of Improvements	Value of Lands and Improvements
Campbell, Chas. W.	1	Pt WH SE4 SE4 SE4 Pt WH SE4	26	17	6	20 40 20		2800	1600	4400
Baker, Clarence & Helen	2	Pt. SW4				159	50	5940	1200	6940
The Connecticut Mutual Life Ins. Co.	3	Pt EH NW4 SE4				120 40		4800	1000	5800
Aetna Life Ins. Co.	4	WH NW4				80		1240		1240
The Federal Land Bank of Louisville	5	EH NW4 WH NW4				80 80		2700	550	3250

SECTION No. 26

Congressional Township No. 17, R. 6

SCALE: Forty rods to an inch, or ten rods to a space, Congress Land, which is one mile square for a section.  
Number of acres in this section, according to United States Survey, \_\_\_\_\_



101

# MONTGOMERY COUNTY, INDIANA, 1932

Assessor's Plat-Book for Brown

Township No. \_\_\_\_\_


FT. WAYNE PLS. CO. FT. WAYNE, IND.

NAMES OF OWNERS	Number on Plat	DESCRIPTION	Section	Township	Range	Acres	Hundredths	Value of Lands	Value of Improvements	Value of Lands and Improvements
<i>Kenaston, George F.</i>	1	<i>Pt NW 4 SW 4 WH NW 4</i>	27	17	6	<i>38 80</i>		<i>1700</i>	<i>450</i>	<i>2150</i>
<i>Aetna Life Ins. Co.</i>	2	<i>Pt</i>				<i>522</i>		<i>10440</i>	<i>600</i>	<i>11040</i>

SECTION No. 27

Congressional Township No. 17, R. 6

SCALE: Forty rods to an inch, or ten rods to a space, Congress Land, which is one mile square for a section.  
Number of acres in this section, according to United States Survey, \_\_\_\_\_



103

# MONTGOMERY COUNTY, INDIANA, 1932

Assessor's Plat-Book for Brown Township No. \_\_\_\_\_

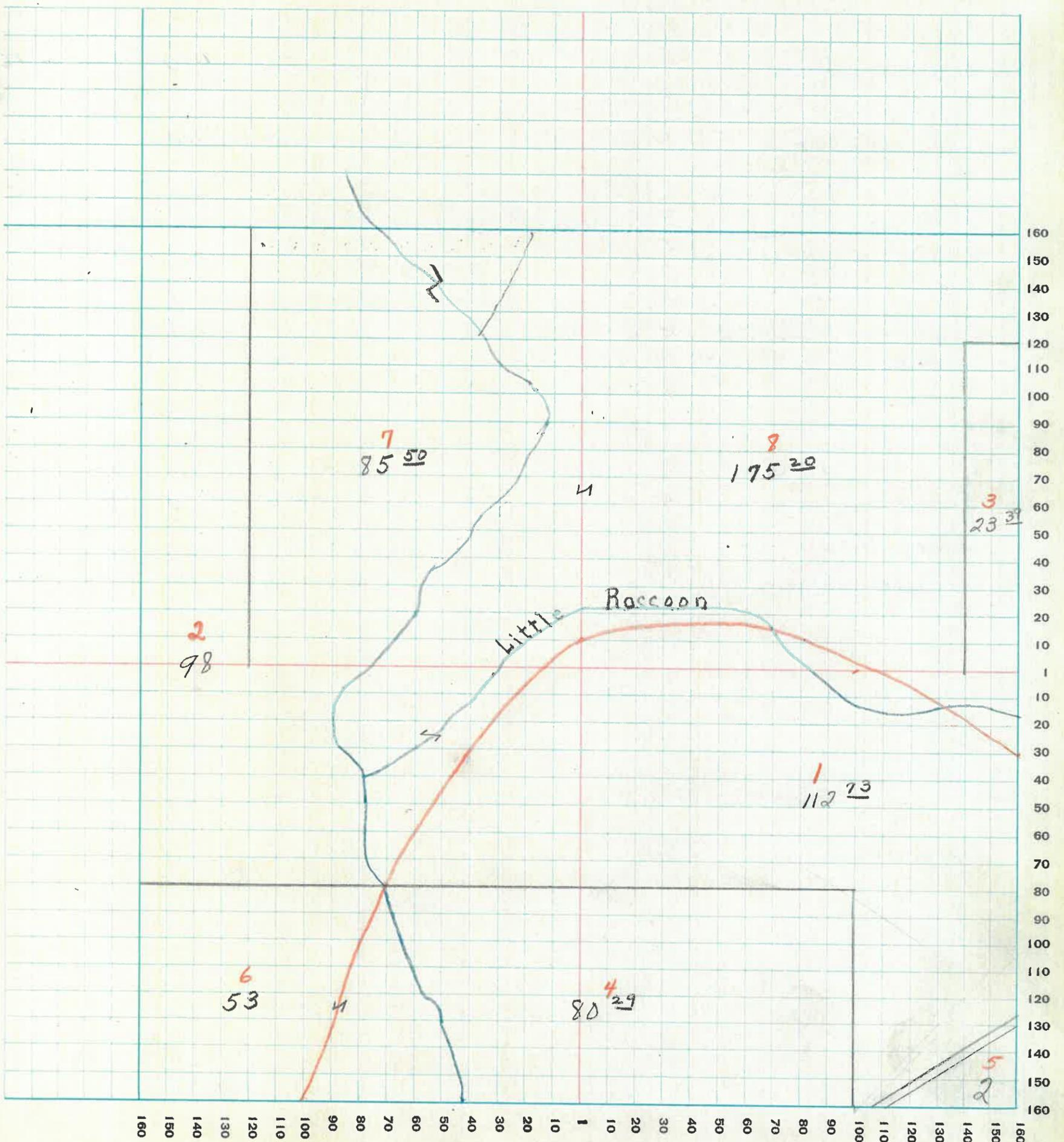
PT. WAYNE PLS. CO. PT. WAYNE, IND.

NAMES OF OWNERS	Number on Plat	DESCRIPTION	Section	Township	Range	Acres	Hundredths	Value of Lands	Value of Improve-ments	Value of Lands and Improve-ments
Brown, William J.	1	Pt SE <sup>4</sup>	34	17	6	112	73	2030		2030
Clore, Doran + Wife	2	Pt WH WH WH NW <sup>4</sup> NW <sup>4</sup>				78		1470	450	1920
						20				
Campbell, Chas. W.	3	Pt SE <sup>4</sup>				23	39	470		470
Fullenwider, Samuel + M. E.	4	Pt SW <sup>4</sup> WH SW <sup>4</sup>				80	29	1200		1200
Aslar, Chas. S.	5	Pt SE <sup>4</sup> SE <sup>4</sup>				2	30	250		280
Kirkpatrick, Wesley O.	6	Pt SW <sup>4</sup>				53	630	300		930
Farrier, Arvid	7	EH WH NW <sup>4</sup> Pt NW <sup>4</sup>				85	50	1260	370	1630
Robinson, Homer J. + Lottie E.	8	Pt Pt EH NE <sup>4</sup>				165	20	1750	550	2300
						10				

SECTION No. 34

Congressional Township No. 17, R. 6

SCALE: Forty rods to an inch, or ten rods to a space, Congress Land, which is one mile square for a section.  
Number of acres in this section, according to United States Survey, \_\_\_\_\_



105



# MONTGOMERY COUNTY, INDIANA, 1932

Assessor's Plat-Book for Brown

Township No. \_\_\_\_\_

PT. WAYNE FIG. CO. PT. WAYNE, IND.

NAMES OF OWNERS	Number on Plat	DESCRIPTION	Section	Township	Range	Acres	Hundredths	Value of Lands	Value of Improvements	Value of Lands and Improvements
Brooks, George & Lura D.	1	Pt	35	17	6	25		500	450	950
Campbell, Chas W.	2	WH NW <sup>4</sup>				80		1600	450	2050
Evans, Alfred C.	3	Pt NE <sup>4</sup>				117	70	4320	500	4820
		EH NW <sup>4</sup>				80				
		Pt EH SW <sup>4</sup>				18	50			
Fullenwider, Sam. W. & M. E.	4	WH SW <sup>4</sup>				80	1600	200	1800	
Lilliland, John W.	5	Pt SH				98	09	1960	900	2860
Jarvis, Eliz. & M.	6	Pt SE <sup>4</sup>				3	50	110	50	160
Jacks, Bruce	7	Pt				50	20	30	50	
Kolling, Ott	8	Pt EH NE <sup>4</sup>				80	50	200	250	
M. Mains, Jesse & Lura	9	Pt NE <sup>4</sup>				62	30	260	290	
Rice, John H.	10	Pt				1	50	20	20	
Robertson, Thos. A.	11	Pt NE <sup>4</sup>				1	25	60	40	100
Whitson, Raymond L.	12	Pt SE <sup>4</sup>				72	65	1750	450	2200
		Pt WH SE <sup>4</sup>				24	33			
Zackery, Harmon A. & Cordelia	13	Pt				62	30	250	280	
Rice, Emma S.	14	Pt NE <sup>4</sup>				37	50	1040	900	1940
Whitson, Raymond L. & Merton Hughbank	15					1	17	30	30	



# MONTGOMERY COUNTY, INDIANA, 1932

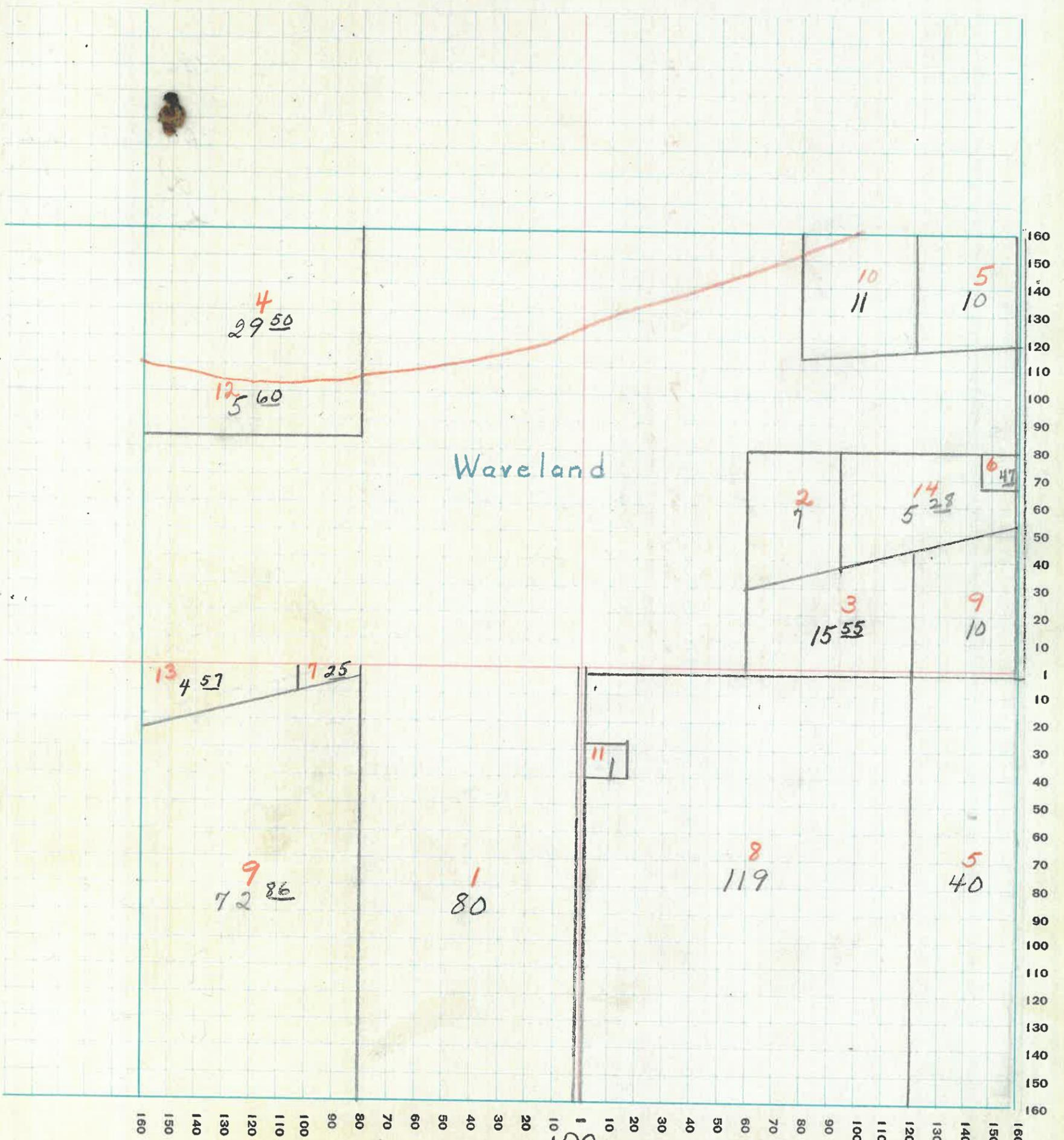
Assessor's Plat-Book for Brown Township No. \_\_\_\_\_

NAMES OF OWNERS	Number on Plat	DESCRIPTION	Section	Township	Range	Acres	Hundredths	Value of Lands	Value of Improvements	Value of Lands and Improvements
Ball, Thomas J. & Myrtle M.	1	EH SW 4	36	17	6	80		2960	900	3860
Rankin, Jos. D. & Ellen D.	2	Pt EH NE 4 Pt NE 4				7		300	1000	1300
Glover, Robert J.	3	Pt NE 4				15.55		620		620
Louisville Joint Stock & Land Bank	4	Pt NW 4				29.50		350		350
Hastetter, Elizabeth	5	Pt EH SE 4 Pt EH NE 4				40		1720	1200	2920
Jarvis, William M.	6	Pt EH NE 4				47		50	300	350
Loudermill, Hubert C. & Fessal D.	7	Pt WH SW 4				25		10		10
Milligan, Chas. A. & Edurn J. & John V. S.	8	Pt SE 4 Pt WH SE 4				49		4760	1500	6260
Milligan, Wm. & Eva	9	Pt EH Pt				72		860	40	2060
LaFollette, Ruchton	10	Pt NEH				10		450	950	1400
Milligan, John V. S.	11	Pt SE 4				1		50	300	350
Miles, Henry & Marie	12	Pt NW 4 NW 4				5		60	110	110
Mrs. Allister, Rutha	13	Pt WH SW 4				4		57	200	450
Slaricus, Stella May	14	Pt NE 4				5		28	230	970

SECTION No. 36

Congressional Township No. 17, R. 6

SCALE: Forty rods to an inch, or ten rods to a space, Congress Land, which is one mile square for a section.  
Number of acres in this section, according to United States Survey, \_\_\_\_\_



109

# MONTGOMERY COUNTY, INDIANA, 1932

Assessor's Plat-Book for Brown Township No. \_\_\_\_\_

PT. WAYNE FIG. CO. PT. WAYNE, IND.

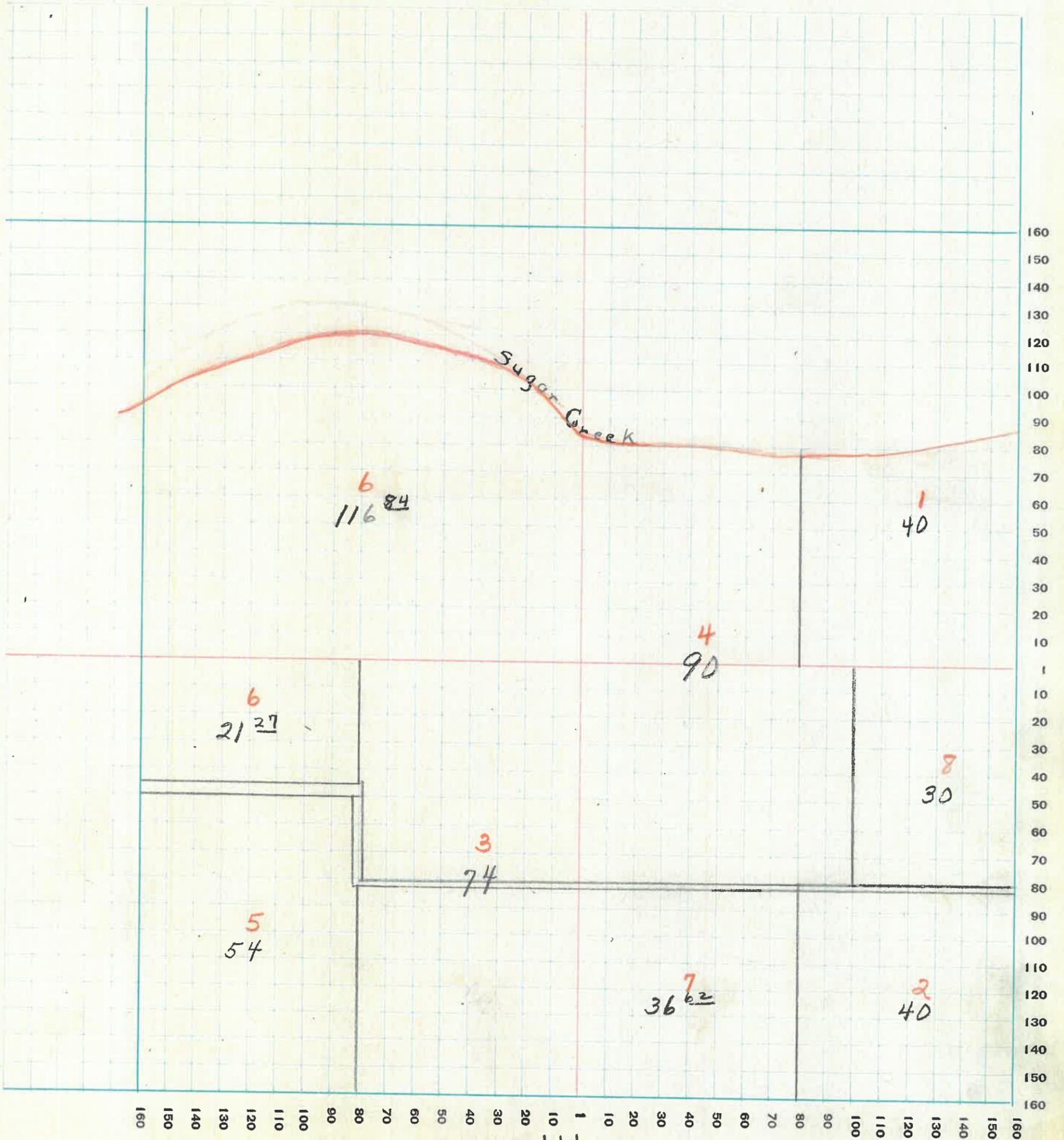
NAMES OF OWNERS	Number on Plat	DESCRIPTION	Section	Township	Range	Acres	Hundredths	Value of Lands	Value of Improvements	Value of Lands and Improvements
Childers, Leland S.	1	SE <sup>4</sup> NE <sup>4</sup>	31	18	5	40	120			120
Dietrick, W <sup>m</sup> A. & Mrs <sup>3</sup> / <sub>4</sub> + Nina J. Watson <sup>1</sup> / <sub>4</sub>	2	SE <sup>4</sup> SE <sup>4</sup>				40	280			280
Miles, Grant	3	Pt EH SW <sup>4</sup>				74	750	150		900
Owens, Isaac + Lou.	4	Pt EH				90	800	400		1200
Rice, Thos W. + Zella D.	5	Pt WH SW <sup>4</sup>				54	540	820		1360
Smith, Alfred.	6	Pt NW <sup>4</sup> Pt WH SW <sup>4</sup>				116	841	508	20	1870
						21	27	230		230
Whittington, Lucy Ellen	7	Pt NE <sup>4</sup>				36	62	250		250
Paxton, Mary	8	Pt NE <sup>4</sup> SE <sup>4</sup>				30	150	30		180

Alfred Smith has 116<sup>24</sup> acres, records show in 36-18-6 should be in 31-18-5

SECTION No. 31

Congressional Township No. 18, R. 5

SCALE: Forty rods to an inch, or ten rods to a space, Congress Land, which is one mile square for a section.  
Number of acres in this section, according to United States Survey, \_\_\_\_\_



|||

# MONTGOMERY COUNTY, INDIANA, 1932

Assessor's Plat-Book for Brown Township No. \_\_\_\_\_

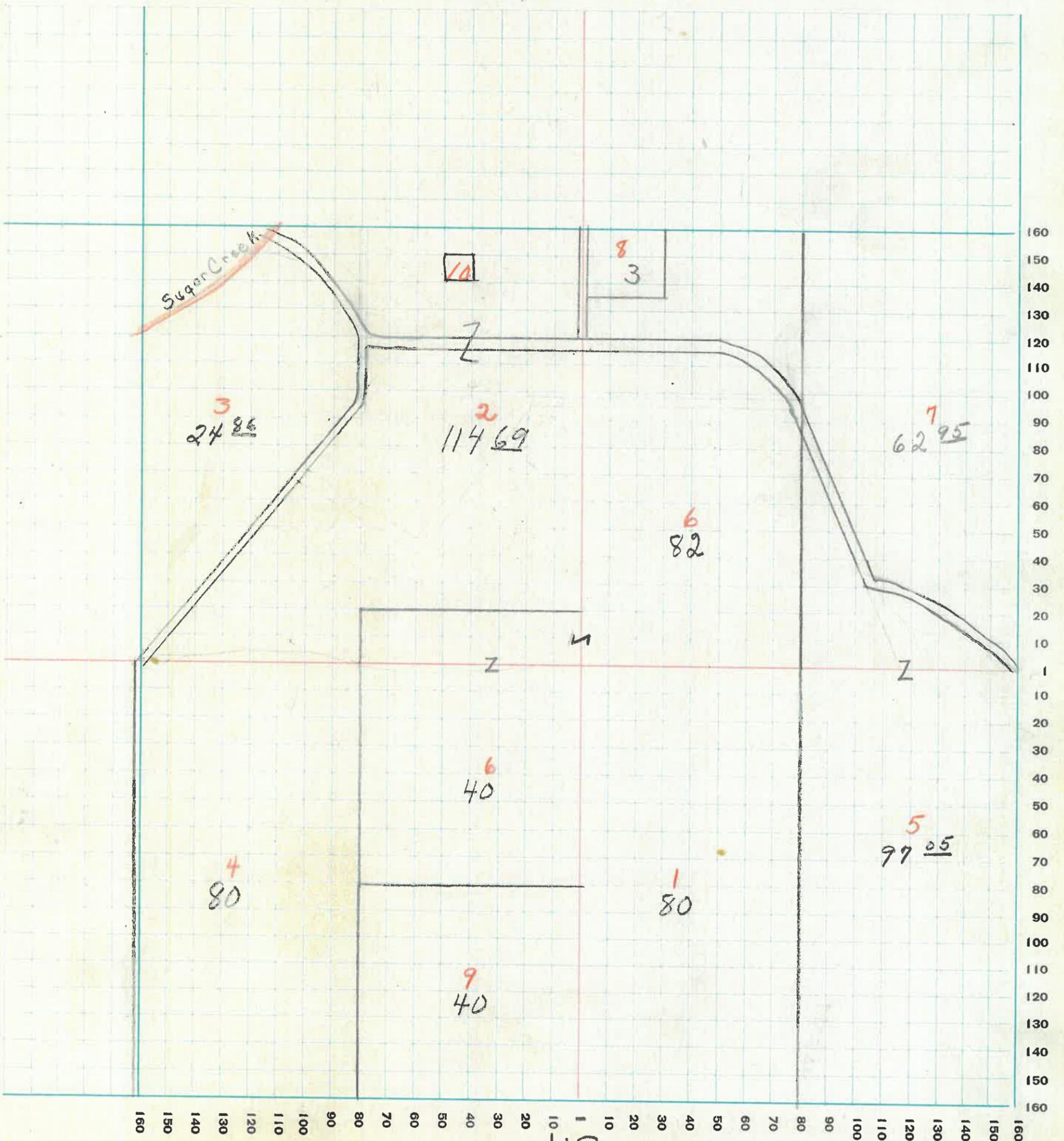
PT. WAYNE PLS. CO. PT. WAYNE, IND.

NAMES OF OWNERS	Number on Plat	DESCRIPTION	Section	Township	Range	Acres	Hundredths	Value of Lands	Value of Improvements	Value of Lands and Improvements
Aetna Life Ins. Co	1	WH SE <sup>4</sup>	32	18	5	80		1080	350	1430
Carine, Ollie R. + Cinderella L.	2	Pt Pt-F.R.				8555	1710	550		2260
						2914	30			30
Leavenworth, Clarence E. + Anna C.	3	Pt NW <sup>4</sup> FR Pt NW <sup>4</sup>				21	86	22		22
						3	60	20		80
Dietrich, Wm A. + Mina J. Watson	4	WH SW <sup>4</sup>				80		560	400	960
Pierce, Lizzie May	5	Pt SE <sup>4</sup> Pt EH				30		500	400	900
						67	05			
Pierce, Henry S.	6	Pt WH NE <sup>4</sup> NE <sup>4</sup> SW <sup>4</sup> Pt SE <sup>4</sup> NW <sup>4</sup>				77		400	400	800
						40				
						5				
Rush, Elizabeth	7	Pt NE <sup>4</sup>				62	95	200		200
Bean, Basil	8	Pt NH NE <sup>4</sup>				3		110	20	130
Scott, Abraham L.	9	SE <sup>4</sup> SW <sup>4</sup>				40		480	800	1280
Cemetery	10									

SECTION No. 32

Congressional Township No. 18, R. 5

SCALE: Forty rods to an inch, or ten rods to a space, Congress Land, which is one mile square for a section.  
Number of acres in this section, according to United States Survey, \_\_\_\_\_



113



# MONTGOMERY COUNTY, INDIANA, 1932

Assessor's Plat-Book for Brown

Township No. \_\_\_\_\_

PT. WAYNE FIG. CO. PT. WAYNE, IND.

NAMES OF OWNERS	Number on Plat	DESCRIPTION	Section	Township	Range	Acres	Hundredths	Value of Lands	Value of Improvements	Value of Lands and Improvements
Claypool, Melvred L.	1	SH NW 4 SE 4 SH SE 4 SW 4 Pt SW 4			36 18 6	20 20 15 11		170		170
Fisher, Josephine Et. al.	2	Pt NE 4 SE 4				30		120	20	140
Rice, Thomas W.	3	Pt SH				126 89		650		650



