

ASSESSOR'S  
PLAT BOOK  
1903.

Franklin, Twp.  
MONTGOMERY CO.

**Assessor's Plat Book  
Franklin Township  
Montgomery County,  
Indiana**

**1903**

Last Name	First Name	Page	Notes
Academy Street		88	Darlington
Adams Street		86	Darlington
alley		82	Dotted lines separate additions.
Armstrong	John A and E R	15	
Auman	Sarah E	15	
Baker	W S	61	
Banking Co The Peoples		83	Darlington
Beck	Chas R	69	
Beck	Wm T	69	
Bell	Geo R	83	Darlington
Bell	Geo R and W A Greene	83	Darlington
Best	John	15	
Biddle	Lawson and Jennie	41	
Binford	Joseph	57, 59, 63	
Binford	Thos E	15, 33	
Binford	Wm P	23	
Bink	Nora L	15	
Black	Daniel	3	
Black	William	15	
Bldg Assn-The Home		89	Darlington
Blue	Mary	83	Darlington
Bolser	M C	91	Darlington
Booher	Aneul	89	Darlington
Booher	Cyrus Jr	5, 7	
Booher	Cyrus Sr	91	Darlington
Booher	D V	87	Darlington
Booher	Eliz R	83, 87	Darlington
Booher	Elizabeth	19	
Booher	Elkanah	25	
Booher	Geo A	87, 91	Darlington
Booher	Geo W	5	
Booher	I and A J	83	Darlington
Booher	Ira	15, 91	
Booher	J M	75	
Booher	John and J G	75	
Booher	John C	3	
Booher	John M	5	
Booher	Jonathan	5	
Booher	Lucinda	83	Darlington
Booher	Luther	47	
Booher	M and L L	91	Darlington
Booher	Martha E	21	
Booher	N A and A S	83, 89	Darlington
Booher	Samuel	3	
Booher	W S	89	Darlington
Booher	William	15	
Boots	Martha A	15	
Bowen	Wm and Clara	23	
Bowers	A H	91	Darlington
Bowers	Abraham	17	
Bowers	J M	15	
Bowers	Jesse A	89	Darlington
Bowers	Silas L	15	
Bowers	Silas S	49	
Bowers	Wm N	15	
Bowers	Wm N	89	Darlington
Bowman	H W	69	
Bowman	Henry	71	
Brainard	Bert	91	Darlington
Bratton	John N	1, 23	
Brenton	Cyntha	15	
Bridge		2, 16, 24, 32, 34, 66, 70, 80	
Britton	Geo W and N C	35	
Broash	Jacob and Catherine	81	
Brothers	J S and M M	61	
Browsers	Jesse A	25	
Brown	Candace	11	
Brown	Francis G	25	
Brown	Wm and Nancy	25	
Browna	F G and M E	25	
Buchanan	Jas F	29, 31	
Buchanan	Wm A	31	
Buck	B H	13, 15	
Buck	Benj H	35	
Buck	G L	85	Darlington; Cox addition
Bundy	Eli	47	

Bundy	Marie E	27	
Bundy	Quincy	25	
Burk	G L	91	Darlington
Burroughs	Mary A	81	
Burroughs	Mary and Wm H	71	
Butler	C E and H L	59	
Butler	Chas E	59	
Butler	Effie S	45	
Butler	Hallie E	53	
Butler	I H	85, 91	Darlington; Cox addition
Butler	J M	93	Darlington
Butler	L A	45	
Butler	Lemuel	59, 61	
Butler	Mahlon	59	
Butler	Pleasant	37, 59, 85, 87	Darlington; Cox addition
Butler and Peterson		15, 35	
Cadwallader	Maria	83	Darlington
Cain	Ella J	15	
Cain	Newell	93	Darlington
Cain	Missouri	15	
Caldwell	J F and M E	23	
Caldwell	V A	81	
Campbell	Anna	57	
Campbell	F W	91	Darlington
Campbell	T M	83	Darlington
Campbell's Addition		84	Darlington
Carson	J E and S	89	Darlington
Carson	Theodore	87	Darlington
Cassity	Louis	93	Darlington
Caster	Indiana	21	
Castor	Abraham B	67	
Castor	Isaac N	67	
Cave	A N	91	Darlington
Caves Addition		90	Darlington
Chambers	E E and L	91	Darlington
Chambers	L M	91	Darlington
Chambers	William and Candace	11, 13	
Chambers	E E and L M	15	
Champion	Jennie	87	Darlington
Chesterson	Jas H	91	Darlington
Chesterson	W and Pet L	83, 91	Darlington
Chrisman	Matthias	13	
Chrisman	Nancy A	13	
Christian Church		21, 86	Darlington
Clay Street		82	Dotted lines separate additions.
closed alley		82	Dotted lines separate additions.
Clouser	Alfred F	21, 77, 79	
Clouser	Chas W	77	
Clouser	Daniel	77	
Clouser	Martha	51	
Clouser	Martin S	21	
Clouser	S P and I	21	
Coatney	John	81	
Coleman	Chas B	77	
Coleman	Marshall	73	
Coleman	Mary	77	
Coltrain	John D	3	
Coltrain	Mary A	1	
Condon	Eliza	15	
Conn	Wm	47	
Conrad	Geo W	11	
Conrad	Thos E	89	Darlington
Cook	Chas W	11	
Cook	Clevy M	29	
Cook	Frank L	11	
Cook	Abraham L	15	
Cook	Jos W	15	
Cooper	L	83	Darlington
Cope	Sarah	11	
Corbin	Mary A	15	
Corns	Joseph	15, 85	Darlington; Cox addition
Corporation line		84, 90, 92, 94	Darlington
Corporation line		86	Darlington; Cox addition
County Gravel Road		2, 4, 6, 8, 10, 12, 14, 16, 18, 20, 22, 24, 26, 28, 30, 32, 34, 36, 38, 40, 42, 44, 46, 48, 50, 52, 54, 56, 58, 60, 62, 64, 66, 68, 70, 72, 74, 76, 78, 80	
Covered bridge		14	
Cox	I N	7	
Cox	A F	67	

Cox	A M , O A, and L D	33	
Cox	Albert	5, 17	
Cox	E H and Jennie	35	
Cox	Elijah "Jr"	89	Darlington
Cox	Elijah Jr	15	
Cox	Elvira	91	Darlington
Cox	Emily	7, 17	
Cox	Hikla May	7	
Cox	Ira	7, 21	
Cox	Issac N	17, 19	
Cox	Jennie	87	Darlington
Cox	John H	83	Darlington
Cox	Thomas	83	Darlington
Cox Addition		86	Darlington
Cox and Lewis		83	Darlington
Craig	James M	21	
Craig	L H	83	Darlington
Craig	V E	91	Darlington
Craig	V E and S A	83	Darlington
Craig	Vincent E	29	
Crawford	Chas and Clara	63	
Cunningham	J E	85	Darlington; Cox addition
Cunningham	M B	87	Darlington
Custer	Mont and Eliz	31, 33	
Daggy	Elmer E	23	
Dain	M E	85	Darlington; Cox addition
Daughtery	Jas S	15	
Deck	Alfred	47	
Deck	Clara E	3	
Deck	Isaac	25	
Deck	Melissa	3	
Deck	Samuel	25, 27	
Deck Cemetery		3	
Decker	Rebecca	85	Darlington; Cox addition
Decker	Sam and wife	85	Darlington; Cox addition
Dennelsbeck	C K	83	Darlington
Dennelsbeck	M A	83	Darlington
Dickson	Josiah A	55	
Dirt Road		2, 4, 6, 8, 10, 12, 14, 16, 18, 20, 22, 24, 26, 28, 30, 32, 34, 36, 38, 40, 42, 44, 46, 48, 50, 52, 54, 56, 58, 60, 62, 64, 66, 68, 70, 72, 74, 76, 78, 80	
Dittamore	Rachel	15	
Dunbar	C B	83, 93	Darlington
Dunbar	L M	89	Darlington
Dunbar Addition		90	Darlington
Dunham	John W and Mary	81	
Dunham	Joseph	81	
Dunnington	A and R C	83	Darlington
Dunnington	Amelia	11, 13	
Durham	Susan	87	Darlington
Elliott	Mary A	15	
Elmore	Absalom	65	
Elmore	David E	65	
Endicott	Ann	21	
Engle	Sarah	55	
English	Sarah M	81	
Ex-Gov Mount's Residence		54	
Finney	John V	13	
Finney	John V and Adeline	15	
Flaningam	Ira and Alice	35	
Flaningam	Ira M	35	
Flaningam	Nancy A	89	Darlington
Flaningam	Rebecca	27	
Flaningam	Samuel	73	
Flaningam	W C and A	5	
Flaningham	Samuel	79	
Flannegan	John A	1	
Flat Creek School		53	
Flor	B O and L	89	Darlington
Ford	A L	89	Darlington
Ford	Phebe E	47	
Ford		8, 62, 64	
Foust	Caroline	85	Darlington; Cox addition
Foust	Sarah J	37, 59	
Francis	Geo W	37	
Francis	Geo W and F V	37	
Francis	Margaret	37	
Francis	W E	87	Darlington
Franklin Street		84, 88	Darlington

Friends Cemetery		17	
Friends Church		17, 59	
Fulwider	D and E	63	
Galloway	J M and B E	91	Darlington
Galloway	Mollie	89	Darlington
Garner	Thomas	47, 71	
Gasway		66	
Giffin	Eneline	85, 89	Darlington; Cox addition
Gobel	M F and M M	85	Darlington; Cox addition
Gobel	Matthias F	15	
Good timber		36	
Goss	Herman	3	
Graham	Saml A and Ira C	91	Darlington
Green	A R and J	15	
Green	A R and W Hunt	13	
Green	W H	83	Darlington
Greene	Mary	89	Darlington
Greene	W N	15	
Griffith	T J	85	Darlington; Cox addition
Griffith	Thomas	15	
Grimes	Anna M	13	
Guntle	George	75, 77	
Guntle	John	85	Darlington; Cox addition
Guntle	Williamson	91	Darlington
Hall	Amy A	57	
Hall	Laura E	83	Darlington
Hamilton	Elizabeth	87	Darlington
Hamilton	Ellen	83	Darlington
Hamilton	R J and J M	15, 89, 91	
Hampton	M D	1	
Hampton	Martin D	79	
Hampton	Mike J	23	
Hampton	Saml	3	
Hampton	Samuel	77, 91	
Hampton	Wm M	3, 83	
Harland	Willard P	33	
Harland	Wm A	33	
Harland	Wm G	15	
Harland	W P	83	Darlington
Harper	Harriet and Calista C Cox	85	Darlington; Cox addition
Harper	M J	71	
Harris	Caroline	19	
Harris	Frankin C	19	
Harris	Thos A	89	Darlington
Harris	Jordan	89	Darlington
Harrison Street		84	Darlington
Hatch	Eliza J	85	Darlington; Cox addition
Haycock	Arthur W	85	Darlington; Cox addition
Haycock	Jesse	85	Darlington; Cox addition
Haycock	May H	13	
Haycock	Nancy E	13	
Hays	Wm and E Russell	15	
Hazel Creek		2, 4, 6, 24, 26	
Hefner	Eliz	89	Darlington
Henderson	A J	45, 47	
Henderson	I A and Willard M	19	
Hewitt	John A	21	
Hewitt	Mary A	89	Darlington
Hiatt	Ira	89	Darlington
Hiatt	Mary A	83	Darlington
Hiatt	Sarah C	83	Darlington
Hiatt	Harvey N	87	Darlington
Hinshaw	Orlando D	43, 45	
Hitch	Eliza A	85	Darlington; Cox addition
Hole	Wm F and R E	35	
Hollingworth	Nancy J and Pearl Walters	83	Darlington
Honecker	Benj	83, 89	Darlington
Honey Creek		18	
Hoovers Addition		84	Darlington
Hopkins	Isaac	21	
Hubbard	Eliza H	85	Darlington; Cox addition
Hulets Add		92	Darlington
Hulett	John	83, 89, 91	Darlington
Hunt	Wilson	15	
Hurd's Graveyard		65	
Hutchens	Jesse	23	
Hutchings	Martha	57, 63	
Hutchinson	Miranda	89	Darlington
IOOF Cemetery		71, 94	Darlington
Jackman	Ann	91	Darlington

Jackman	J and Nancy	15	
Jackman	Sherman W	15	
Jackson	A E and Geo A	81	
Jewell	Geo W and Cora M	47	
Jewell	George W	49	
Johnson	Edna	55, 57	
Johnson	Henry S	55, 57	
Johnson	Mary D	81	
Johnson	Sam'l F	81	
Johnson	W B and M J	81	
Johnston	I N and M C	89	Darlington
Jones	Rebecca A	81	
Justus	Ethel	83	Darlington
K of P Cemetery		7	
Kashner	Abraham	83	Darlington
Kashner	Chas D	87	Darlington
Kashner	George	27, 89	Darlington
Kashner	J C and R G	85	Darlington; Cox addition
Kasner	Abraham	85	Darlington; Cox addition
Kenson	Missouri	81	
Kersey	John	91	Darlington
Kersey	Mattie and Jennie	91	Darlington
Kersey	Stephen G	83	Darlington
Kimler	Eva	65	
Kimler	W C	91	Darlington
Kimler	W C and Phebe More	65	
Kimsey	Ellen	15	
Kirkpatrick	J J	15	
Knettle	John A	27, 29, 43, 45	
Knottle	J A & S E	15	
Knox	Henry and Abbie Hutton	71	
Knox	Sam and Sarah	49	
LaFollette	F M	71	
LaFollette	J W	83	Darlington
LaFollette	Jas O and M E	51, 53	
LaFollette	Jos U	49	
LaFollette	Jos W	15	
LaFollette	Thos W Jr	47	
Lane	Mary A	15	
Lane		4, 14, 36, 72	
Largent	Geo W	93	Darlington
Larrick	Isaac	83	Darlington
Larrick	Robert H	7, 9, 15	
Layne	Theo M	83, 87	Darlington
Leachman	E E and L	91	Darlington
Lee	Newton J	11	
Lee	Rhoda	11	
Lee	Richard H	61	
LePage	Anna J	83	Darlington
Lewis	Daniel	13	
Lewis	M A and Daniel	15	
Little	L W	87	Darlington
Little	T H	87	Darlington
Little Sugar Creek		50, 52, 62, 64, 66, 68, 70	
Loback	C M	37	
Long	Oath and Nancy	65	
Lough	Sam'l J	27	
Lunch	W B	43	
Lutheran Cemetery		3	
Lutheran Church		3	
Lutz	John H and Esther	89	Darlington
Lye Creek		12	
Lynch	Geo B	15	
Lynch	W B	15, 53, 91, 93	
Lynch	Wm R	37, 39, 87	
M E Church		65	
M E Church		84	Darlington
Macy	Deborah and A	41	
Macy	Albert	89	Darlington
Madison Street		84, 88	Darlington
Mahorney	Zach	91	Darlington
Main Street		84	Darlington
Manning	Ida T	15	
Marsh	John F	89	Darlington
Marshall	Sarah A	91	Darlington
Martin	Bert S	85	Darlington; Cox addition
Martin	Eva A	19	
Martin	John	79	
Martin	Meta L	77	
Martin	Minor T	63	

Martin	Sarah J	89	Darlington
Martin	William	69	
Martin	Wm	71	
Martz	Chauncey N	9	
Martz	Jacob	87	Darlington
Martz	Jerome B	9	
Martz	Minta A "etal"	87	Darlington
McCafferty	A and C V	81	
McCafferty	Geo and C E	81	
McCain	John and Ann	15	
McCallister	D V	51	
McCallister	M S	49	
McCallister	Marshall S	81	
McClain	Anna E	85	Darlington; Cox addition
McClallister	D V	49	
McClaskey	E P	33, 39	
McClaskey	Wm P and Joe H	39	
McClellan	Alex	81	
McClelland	Tigl W	93	Darlington
McClure	John H	15	
McClure	Matilda	7	
McDaniel	Alice	39	
McDaniel	Cecrona	27	
McDaniel	Henry	41	
McDaniel	Ida M	39	
McDaniel	J R and I M	39	
McDowell	Grant	69	
McManama	Perry	1	
Meridan Street		82	Dotted lines separate additions.
Mikels	Eva Z	15	
Mikels	Hannah	87	Darlington
Mikels	J W	83	Darlington
Mikels	Joel W	27	
Mikels Family Cemetery		27	
Miles	Frank G	83	Darlington
Miles	Nannie E	7	
Miller	Philip	5, 7	
Miller	Samue T	45	
Miller	Sarah E	15, 85	
Miller	Wm C	45	
Milner	Geo H	15	
Milner	Henry C	91	Darlington
Milner	Saml P	89	Darlington
Moore	Jesse G	55	
Morrison	Otha	89	Darlington
Mote	A W	13	
Mote	John	35	
Mote	Martin and W H	75	
Mote	Mary A	35	
Mote Ford		76	
Mound		68	
Mount	Anna	83	Darlington
Mount	Annie	43	
Mount	Brainard	15	
Mount	Harry	53	
Mount	James A	43, 45, 51, 53	
Mount	Sarah D	89	Darlington
Mount	W B	43	
Mount	Wm H	51	
Mullen	Albert	41	
Mullen	A H	41	
Muphy	W H	91	Darlington
Needham	Arch F	45	
Needham	Josephus	25	
Needham	Lee P	23, 25, 45	
Nicely	Helen	45	
No 1 school house		77	
No 10 school		39	
No 11 school		59	
No 2 school		23	
No 3 school		45	
No 4 school		49	
No 5 school		65	
No 7 school		31	
No Ford		14	
O'Connor	Mary	61	
Old Salem Cemetery		43	
Original Plat		84	Darlington
Overpeck	Olive	85	Darlington; Cox addition
Owsley	Eliza E	91	Darlington

Owsley	Joel N	13	
Paddock	Ben H	75	
Paddock	Sam and Jennie	7,17, 28	
Painter	Sallie C	83	Darlington
Parrent	Dani B	83	Darlington
Parsons	Eliza J	83	Darlington
Patrick	Maria P	15, 87	Darlington
Patterson	R E and T S	71	
Peacock	Enoch	7, 17	
Peacock	N F and L P	85	Darlington; Cox addition
Peck	Wm T	63	
Peebles	Atwell D	57	
Peebles	Hannah M "etal"	15	
Peebles	R W	57, 59	
Peebles	W D	55, 57	
Perkins	W C	88	Darlington
Perkins addition		16	
Peterman	Laura J	15	
Peterson	Albert K	89	Darlington
Peterson	Jas A	91	Darlington
Peterson	John	89	Darlington
Peterson	J and J A	83	Darlington
Peterson & Seybold		83	Darlington
Petro	Sarah E	15, 89	Darlington
Petts	F M and M M	83	Darlington
Phorer	Ollie	91	Darlington
Pickering	Moses E	41	
Pickering	Rose	55	
Pickering	Rose M	41	
Pittman	Dani V	91	Darlington
Presbyterian Church		84	Darlington
Pritchard	C W and E D	85	Darlington; Cox addition
Public Gravel Road		82	Dotted lines separate additions.
Quigg	Francis	59	
Quillen	Melvina	85	Darlington; Cox addition
R R Property		94	Darlington
Ragsdale	J B and Flora	81	
Railroad		94	Darlington
Rankin	Nancy	81	
Raper	Clarissa	83	Darlington
Remley	James	11, 13	
Rhoades	Chris	55	
Rich	Frank	87	Darlington
Riggins	Jesse	71	
Riggins	Jessie	49	
Robbins	Harry O	91	Darlington
Rodman	W B	87	Darlington
Rome	Lucinda F	81	
Royer	Catharine	85	Darlington; Cox addition
RR land		94	Darlington
RR Property		92	Darlington
Russell	E H	15, 75	
Russell	Elijah	7	
Saidla	Alice M	91	Darlington
Saidla	Ethe B	57	
Saidla	John C & Ethel B	57	
Sands	M C	89	Darlington
Sands	M C and Wilson	91	Darlington
School lot		88	Darlington
School No 12		9	
School No 8		19	
Sellars	Julia C	91	Darlington
Seller	Wm A	39	
Sellers	M H	61	
Seybold	Geo	85, 89	Darlington; Cox addition
Shannon	C D	81	
Shannon	Joseph	71	
Shannondale		49, 71	
Shannondale Tel Co		49	
Shaver	Daniel	51, 53, 67, 69	
Shaver	Joseph	53	
Shaw	Jasper N	15	
Shaw	Rosa E	15	
Shumaker	John	11	
slough		12, 14	
Smalley	Elias	49	
Smith	Leathy	39	
some fine timber		6, 60	
some good timber		18, 34, 48, 68	
Sparger	Sarah J	85	Darlington; Cox addition

Spry	Jas and Priscilla	33	
Steel bridge		6, 8, 10, 18, 34, 78	
Stewart	A M and Ada	43	
Stewart	J H	43	
Stewart	James H	53	
Stewart	John A	43	
Stewart	Nellie "etal"	89	Darlington
Stewart	S B	81	
Stokes	Jas M	15	
Stokes		88	Darlington
Stout	Ira and W W Alston	91	Darlington
Stout	John and Eliz	85	Darlington; Cox addition
street		82	Dotted lines separate additions.
Sugar Creek		8, 10, 14, 74, 76, 78, 80	
Sweeney	J H and E C	35	
Taylor	W F and Flora B	33, 39	
Thomas	Henry H	55	
Thompson	C E	19, 91	Darlington
Thompson	Fred	23	
Thompson	L C	84	Darlington; Original plat
Thompson	L C	89	Darlington
Thompson	Margaret	84	Darlington: Hoover addition
Thornburgh	H H	15, 35, 37	
Thornburgh	J M	35, 37	
Thornburgh	John M	87	Darlington
Townsley	Peter	33, 93	
Tribbett	Albert G	45	
Tribbett	Chas E	19	
Tribbett	Clark E	17	
Tribbett	Frank H	21	
Tribbett	James W	17	
Trimble	John H	41	
Trout	Hannibal	65, 66	
Trout	Sherman	63, 65	
Trustees I OOF		81	
Trustees K P		81	
Twp Gravel Road		2, 4, 6, 8, 10, 12, 14, 16, 18, 20, 22, 24, 26, 28, 30, 32, 34, 36, 38, 40, 42, 44, 46, 48, 50, 52, 54, 56, 58, 60, 62, 64, 66, 68, 70, 72, 74, 76, 78, 80	
Vail	L C	81	
Vanarsdall	W C	7	
Vanarsdall	W C	9	
Vancleave	Jennie	15	
Vandalia R R		92	Darlington
Vannice	Minnie A	31	
Vannice	Wm C	31	
Vaughan	M M	91	Darlington
Very fine timber		36	
very valuable timber land		20	
Virts	Richard H	41, 55	
Walters	Pearl	84	Darlington: Original plat
Warren	Francis E	15	
Washington Street		82, 86	Dotted lines separate additions.
Weliever	C M	93	Darlington
Weliever	Thos J	93	Darlington
Wheeler	Jos E	55	
Wheeler	M C	91	Darlington
Wheeler	Mary A	15, 16	
Wheeler's Addition		94	Darlington
White	Rebecca	81	
Will	J	79	
Willow Dale Bridge		54	
Wilson	Amanda	7	
Willson	Jabez	7	
Winters	Jonathan	11	
Wisheart	H N	87	Darlington
Wisheart	Thos E	11	
Wood bridge		4, 26, 50, 54	
Woods Add.		82	Dotted lines separate additions.
Woody	A H	5, 19, 33	
Woody	Elwood	73, 79	
Woody	Guerney	29	
Woody	W C	79	
Young	A A	41	
Young	D K	13	
Young	E S and K	89	Darlington
Young	D K and N H	89	Darlington
Youngs	Albert A	39	
Youngs	Martha E	81	

Youngs	Ruth A	81	
Youngs	Thos T	81	
Youngs	Thos T and A B	81	
Zeigler	Harry and F	91	Darlington
Zeigler	Martin J	15, 25, 85	Darlington; Cox addition

Montgomery County, Indiana, 1903.

\*Assessor's Plat-Book for Franklin Township, No. \_\_\_\_\_

NAMES OF OWNERS	Number on Plat	DESCRIPTION	Section	Township	Range	Acres	Hundredths	Value of Land,	Value of Improve-ments,	Value of Lands and Improvements
Mr. Manana Perry	1	Pl. N <sup>2</sup> E <sup>4</sup>	1	19	3	57	88	1975	100	2075
Koltrain Mary C.	2	Pl. S <sup>2</sup> N <sup>4</sup>	1	"	"	80		2820	250	3070
Hampton M. D.	3	Pl. N <sup>2</sup>	1	"	"	197	03	7100	1800	8900
	3'									
	3"									
Flannegan John D.	4	Pl. S <sup>2</sup>	1	"	"	292		10935	900	11835
Brutton John A.	5	Pl. N <sup>2</sup> S <sup>4</sup>	1	"	"	28		1340		1340

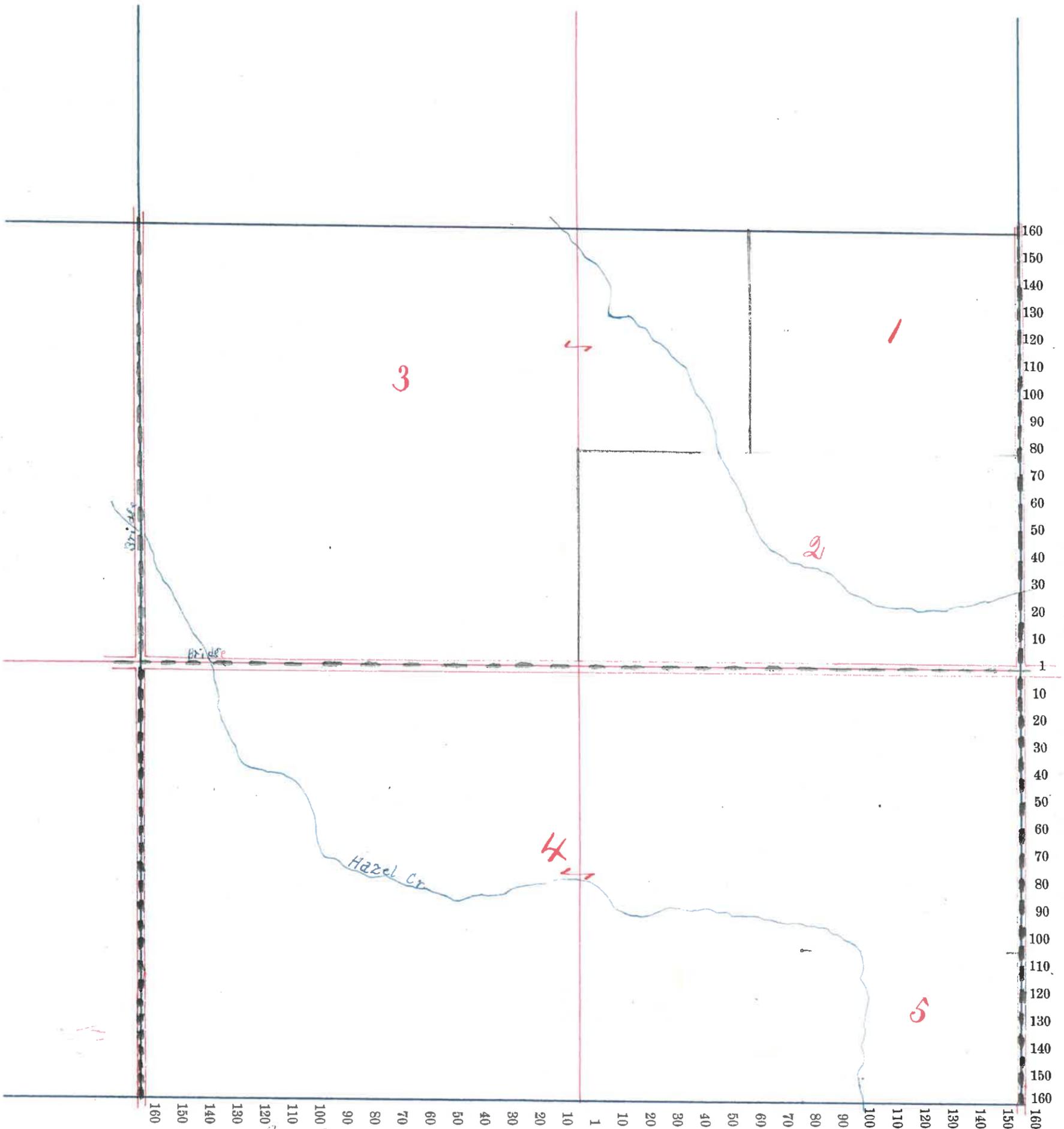
24100 2500 2721

Section No. 1

Congressional Township, No. 19 R. 3

SCALE:—Forty rods to an inch, or ten rods to a space, Congress Land, which is one mile square for a Section.

Number of acres in this Section, according to the UNITED STATES SURVEY, 654.91



Co. Gravel Road  
Sp. Dirt " — — — —  
2

# Montgomery County, Indiana, 1903.

Assessor's Plat-Book for Franklin Township, No. \_\_\_\_\_

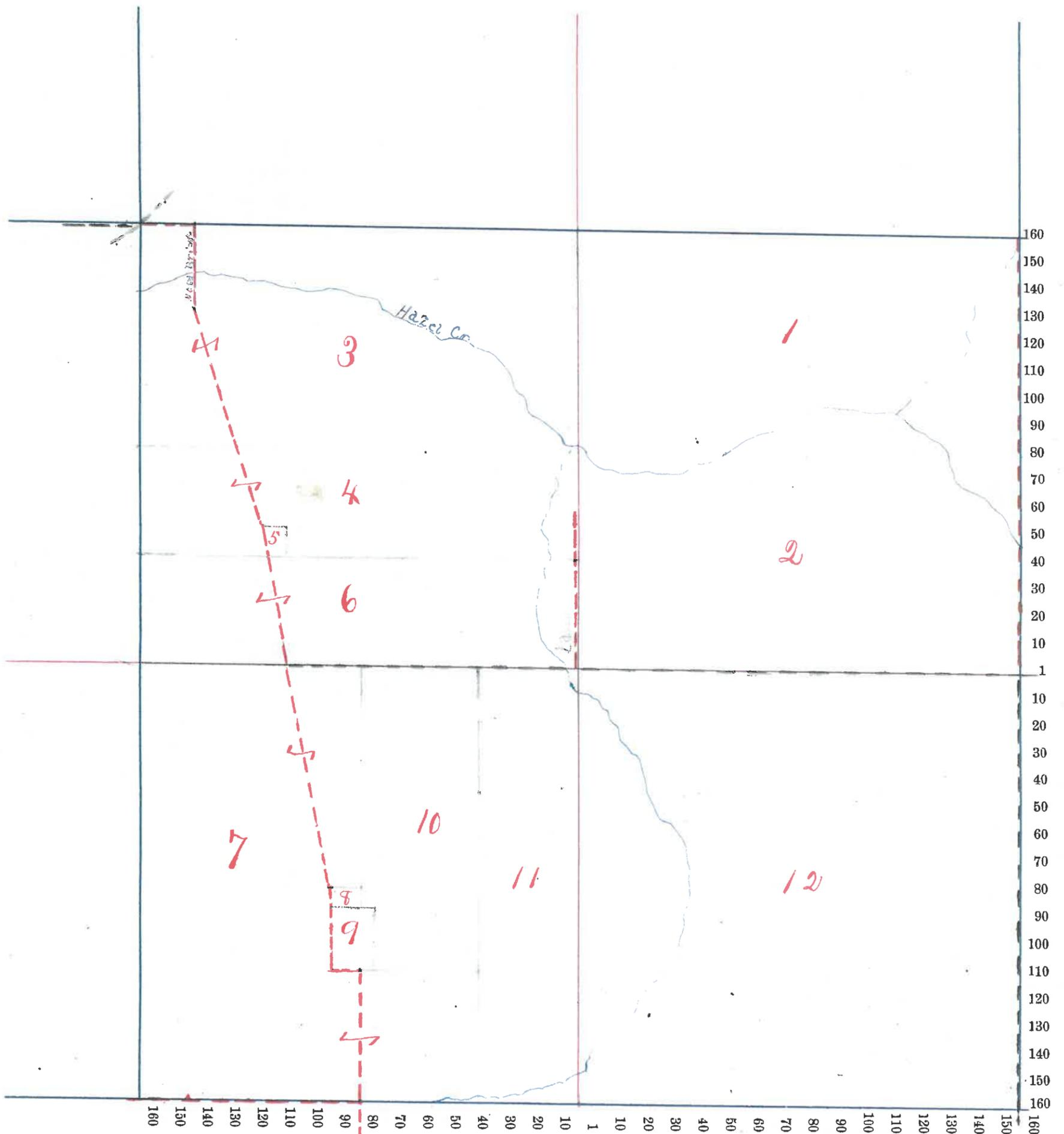
NAMES OF OWNERS	Number on Plat	DESCRIPTION			Section	Township	Range	Acres	Hundredths	Value of Land,	Value of Improve-ments,	Value of Lands and Improvements
Hampton Saml	1	N <sup>2</sup>		N <sup>E</sup> 4	2	19	3	85	79	2815	300	3115
Coltrain John D.	2	S <sup>2</sup>		N <sup>E</sup> 4	2	"	"	80		2760	600	3360
Hampton W <sup>12</sup> M.	3	N <sup>2</sup>		N <sup>W</sup> 4.	2	"	"	86	26	2800	400	3200
Deck Clara E.	4	N <sup>2</sup>	S <sup>2</sup>	N <sup>W</sup> 4.	2	"	"	40		1260	750	2010
Deck Cemetery	5											
Deck Melissa	6	S <sup>2</sup>	S <sup>2</sup>	N <sup>W</sup> 4	2	"	"	40		1250		1250
Booher John L.	7	Pt.	W <sup>2</sup>	S <sup>W</sup> 4.	2	"	"	90	49	3300	575	3875
Lutheran Church	8											
Lutheran Cemetery	9											
Black Daniel	10	Pt.	E <sup>2</sup>	S <sup>W</sup> 4	2	"	"	29	20	1500	150	1100
Goss Herman	11	Pt.	E <sup>2</sup>	S <sup>W</sup> 4	2	"	"	37	80	1240	60	1300
Booher Samuel	12			S <sup>E</sup> 4	2	"	"	160		5400	800	6200
3												

Section No. 2

Congressional Township, No. 19 R. 3

SCALE:—Forty rods to an inch, or ten rods to a space, Congress Land, which is one mile square for a Section.

Number of acres in this Section, according to the UNITED STATES SURVEY, 649.54



Co. Gravel Road. ---  
Sp. Rivt " ---

Montgomery County, Indiana, 1903.

Assessor's Plat-Book for Franklin Township, No. \_\_\_\_\_

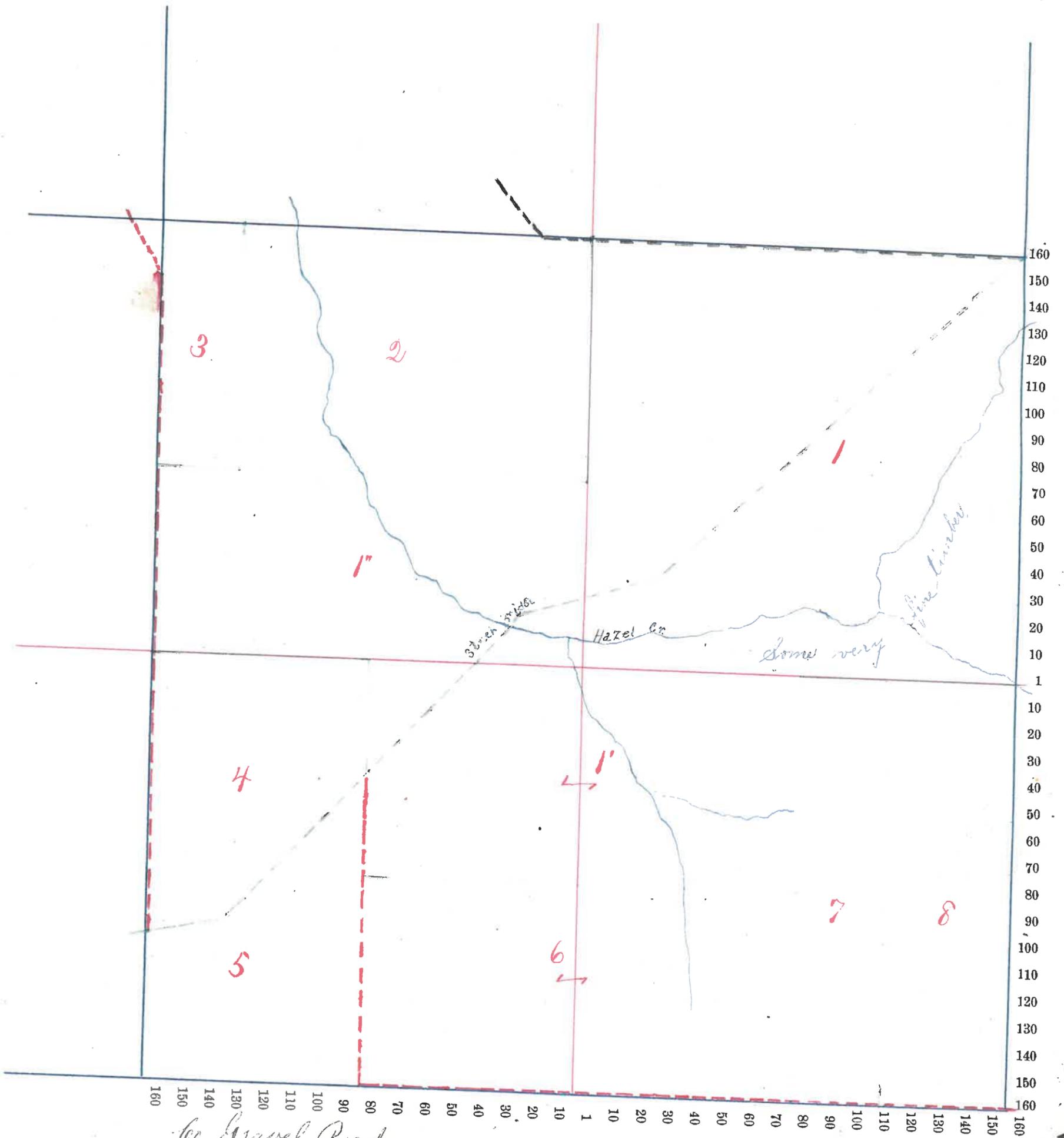
NAMES OF OWNERS	Number on Plat	DESCRIPTION	Section	Township	Range	Acres	Hundredths	Value of Land,	Value of Improve-ments,	Value of Lands and Improvements
✓ Cox Albert	1	N <sup>w</sup> 4	3	19	3	165		5600		5600
	1	NW 1/4 SE 1/4 NE 1/4 S10 1/4	"	"	"	80		3120	750	3870
	1	Pt. S 1/2 NW 1/4	"	"	"	70		2340	275	2615
✓ Booker John W.	2	Pt N <sup>w</sup> 4	3	19	3	80		2480	350	2830
✓ Miller Philip	3	Pt N <sup>w</sup> 4	3	"	"	15	85	390	325	715
✓ Flaningam W. C. 3A	4	Pt W <sup>2</sup> S <sup>w</sup> 4	3	"	"	43		1760	600	2360
✓ Booker Cyrus Jr.	5	Pt W <sup>2</sup> S <sup>w</sup> 4	3	"	"	37		1470	625	2095
✓ Booker Geo. W.	6	SE 4 S <sup>w</sup> 4	3	"	"					
Do.		S <sup>w</sup> 4 S <sup>e</sup> 4	"	"	"	80		3200	450	3650
7										
✓ Booker Jonathan	7	Pt E <sup>2</sup> S <sup>e</sup> 4	3	"	"	31	50	1150	150	1300
8										
✓ Woody A. St.	8	Pt E <sup>2</sup> S <sup>e</sup> 4	3	"	"	48	50	1800		1800

Section No. 3

Congressional Township, No. 19 R. 3

SCALE:—Forty rods to an inch, or ten rods to a space, Congress Land, which is one mile square for a Section.

Number of acres in this Section, according to the UNITED STATES SURVEY, 650.85



Gravel Road  
Dirt

6

# Montgomery County, Indiana, 1903.

Assessor's Plat-Book for Franklin Township, No. \_\_\_\_\_

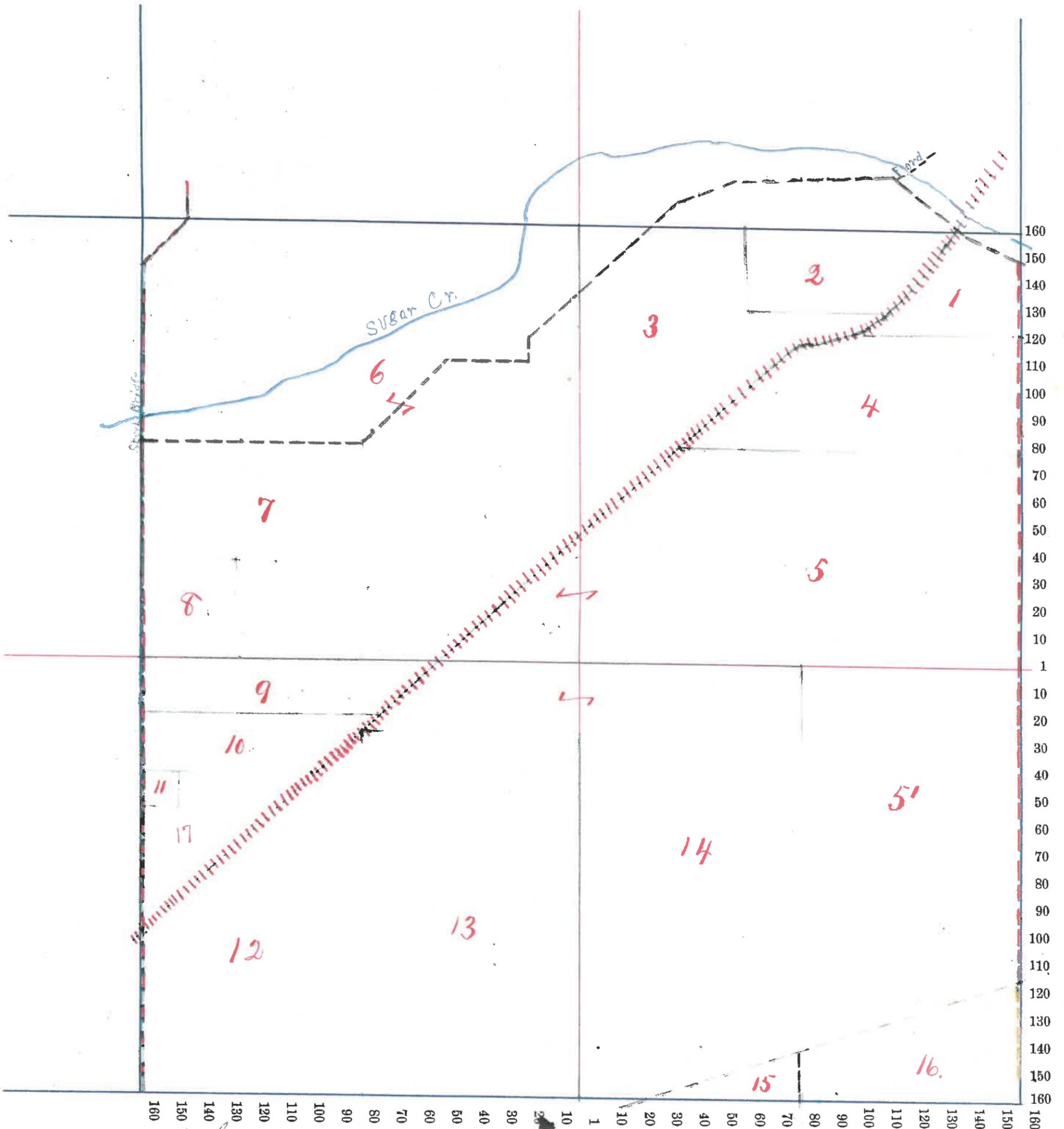
NAMES OF OWNERS	Number on Plat	DESCRIPTION	Section	Township	Range	Acres	Hundredths	Value of Land,	Value of Improve-ments,	Value of Lands and Improvements
Miller Philip	1	Pt NE 4	4	19	3	9	35	300		300
Russell Elijah	2	Pt NE 4	"	"	"	10		330	150	480
Vannarsdall W. C.	3	Pt W 2 NE 4	"	"	"	39	65	1250	25	1275
Paddock Saml & Jennie	4	Pt E 2 NE 4	"	"	"	25		775		775
Cox Ira	5	Pt S 2 NE 4	"	"	"	142		5900	300	6200
do.	5'	" E 2 SE 4	"	"	"					
Cox Emily	6	Pt NW 4	"	"	"	127		3550	300	3850
Wilson Jabez	7	Pt NW 4	"	"	"	32		900		900
K. of P. Cemetery	8									
Larrick Robert H.	9	Pt SW 4	"	"	"	14		460		460
Wilson Amanda	10	Pt SW 4	"	"	"	11	50	380	25	405
Miles Annie C.	11	Pt W 2 SW 4	"	"	"	1		35	325	360
Cox Hilda May	12	Pt W 2 SW 4	"	"	"	41		1365	525	1890
Paddock Saml & Jennie	13	" E 2 SW 4	"	"	"	62		2600	450	3050
Cox D. U.	14	Pt W 2 SE 4	"	"	"	105	91	4425		4425
Peacock Ernoch	15	Pt W 2 SE 4	"	"	"	3	40	140	400	540
Bocher Cyrus Jr.	16	Pt E 2 SE 4	"	"	"	18		775		775
McClure Matilda	17	" NW 4	"	"	"	14	50	400	75	475

Section No. 4

Congressional Township, No. 19 R. 3

SCALE:—Forty rods to an inch, or ten rods to a space, Congress Land, which is one mile square for a Section.

Number of acres in this Section, according to the UNITED STATES SURVEY, 657.82



Gravel Road. —  
" " —  
" " —

114  
30  
40  
104  
22.50  
171.50  
29.50  
201.00

Montgomery County, Indiana, 1903.

Assessor's Plat-Book for Franklin Township, No. \_\_\_\_\_

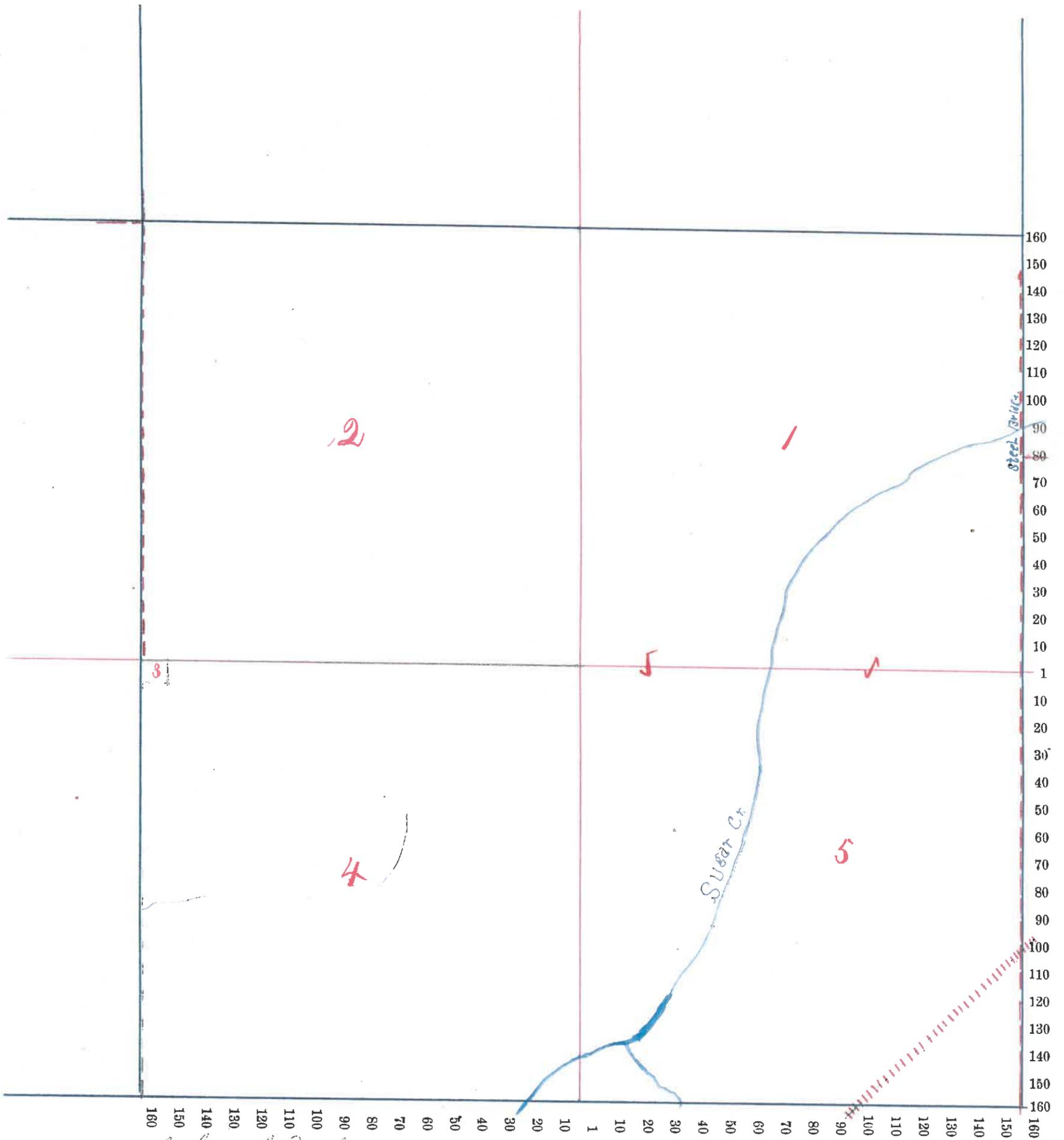
NAMES OF OWNERS	Number on Plat	DESCRIPTION	Section	Township	Range	Acres	Hundredths	Value of Land,	Value of Improve-ments,	Value of Lands and Improvements
Vanarsdall W.C.	1	Pl. N <sup>e</sup> 4	5	19	3	156	55	4500	250	4750
Martz Chauncey N.	2	" N <sup>w</sup> 4	"	"	"	168		5345	800	6145
School No 12	3									
Martz Jerome B.	4	" S <sup>w</sup> 4	"	"	"	159	50	5380	600	5980
Larrick Robt H.	5	" S <sup>e</sup> 4	"	"	"	195		5150	450	5600
						679 05				

Section No. 5

Congressional Township, No. 19 R. 3

SCALE:—Forty rods to an inch, or ten rods to a space, Congress Land, which is one mile square for a Section.

Number of acres in this Section, according to the UNITED STATES SURVEY, 679.65



Gravel Road. —  
" " —  
" " —  
10

# Montgomery County, Indiana, 1903.

Assessor's Plat-Book for Franklin

Township, No. \_\_\_\_\_

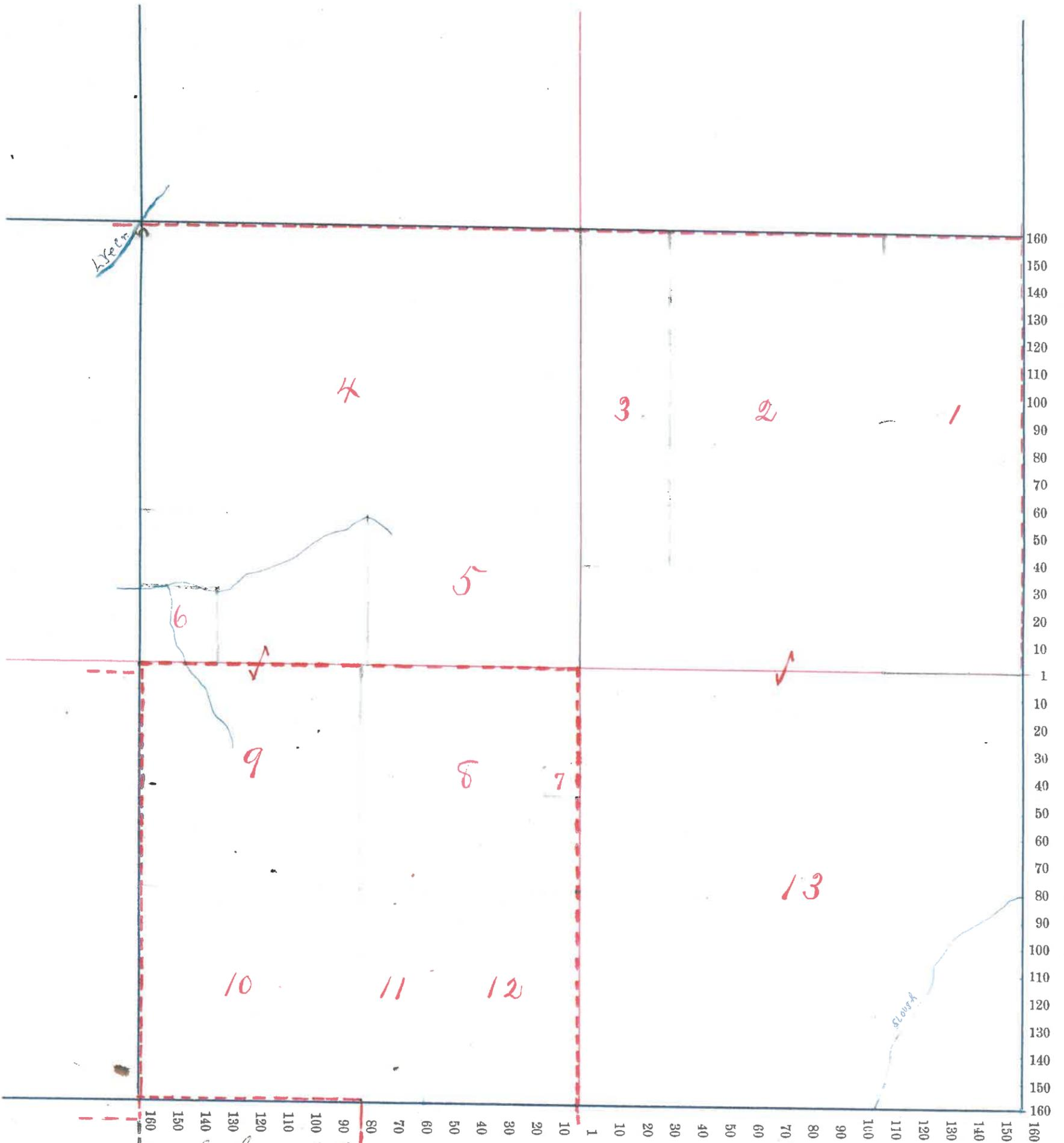
NAMES OF OWNERS	Number on Plat	DESCRIPTION	Section	Township	Range	Acres	Hundredths	Value of Land,	Value of Improve-ments,	Value of Lands and Improvements
Brown Candace	1	Pl E <sup>2</sup> NE <sup>4</sup>	6	19	3	50	1360	250	1610	
Cook Chas. W.	2	Pl NE <sup>4</sup>	6	"	"	69 53	1775	750	2525	
Cook Frank L.	3	Pl SE <sup>4</sup>	6	"	"	25 02	700	225	925	
Shumaker John	4	Pl NW <sup>4</sup>	6	"	"	112	3200	525		
Cope Sarah	5	Pl NW <sup>4</sup>	6	"	"	29	860	25	885	
Winters Jonathan	6	Pl NW <sup>4</sup>	6	"	"	5	90		90	
Lee Newton J.	7	Pl NW <sup>2</sup> SW <sup>4</sup>	6	"	"	1	40	175	215	
Lee Rhoda	8	" " SW <sup>4</sup>	6	"	"	39	1130		1130	
Conrad Geo. W.	9	Pl NW <sup>2</sup>	6	"	"	71	1930	400	2330	
Wisehart Thos. C.	10	Pl SW <sup>4</sup>	6	"	"	40	1060	275	1335	
Dunnington Amelia	11	Pl SW <sup>4</sup>	6	"	"	14 42	400		400	
Chambers W. W. d. Candace	12	Pl SW <sup>4</sup>	6	"	"	30	920	260	1180	
Remley James	13	Pl E <sup>2</sup>	6	"	"	188 36	6330	1400	7730	

Section No. 6

Congressional Township, No. 19 R. 3

SCALE:—Forty rods to an inch, or ten rods to a space, Congress Land, which is one mile square for a Section.

Number of acres in this Section, according to the UNITED STATES SURVEY, 674.33



Co. Gravel Road.  
Sp. Dist. "

12

# Montgomery County, Indiana, 1903.

Assessor's Plat-Book for Franklin Township, No. \_\_\_\_\_

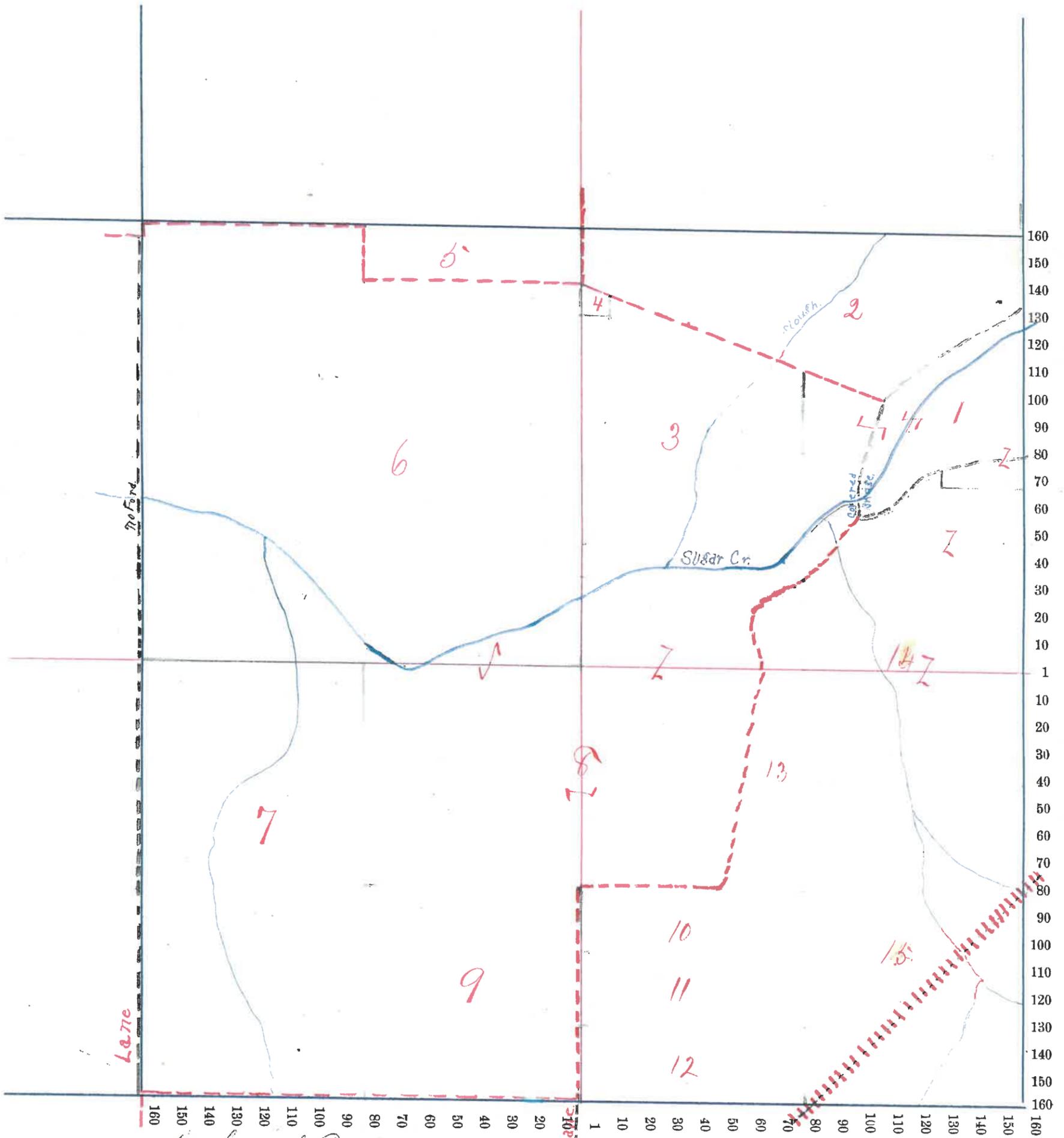
NAMES OF OWNERS	Number on Plat	DESCRIPTION	Section	Township	Range	Acres	Hundredths	Value of Land,	Value of Improve-ments,	Value of Lands and Improvements	
Green A. R. & W. Hunt	1	Pt 7 NE <sup>4</sup>	7	19	3	19	52	300	1000	1300	
Remley James	2	Pt 7 NE <sup>2</sup> NE <sup>4</sup>	"	"	"	40		1300		1300	
Chrisman Nancy A	3	Pt 7 NE <sup>4</sup>	"	"	"	41		1230		1230	
Chrisman Matthias	4	Pt 7 NW <sup>4</sup> NE <sup>4</sup>	"	"	"	1		50	375	425	
Chambers, William & Candace	5	Pt 7 NE <sup>4</sup> NW <sup>4</sup>	"	"	"	10		310		310	
Dunnington Amelia	6	Pt 10 NW <sup>4</sup>	"	"	"	15	6	4200	550	4750	
Grimes Anna M.	7	W <sup>2</sup> S W <sup>4</sup>	"	"	"	8	3	1300	300	1600	
Crosby Joel N.	8	NE <sup>4</sup> SW <sup>4</sup> Pt E <sup>2</sup>	"	"	"	8	1	76	1880	180	2060
Young D. K.	9	SE <sup>4</sup> S W <sup>4</sup>	"	"	"	40		1200	100	1300	
Moto A. W.	10	Pt S <sup>2</sup> W <sup>2</sup> SE <sup>4</sup>	"	"	"	12		300	175	475	
Haycock Nancy E.	11	" " " "	"	"	"	13		235	50	285	
Haycock May H.	12	" " " "	"	"	"	16		270		270	
Finney John V.	13	" W <sup>2</sup> E <sup>2</sup>	"	"	"	13	24	300	350	650	
Lewis Daniel	14	" E <sup>2</sup> E <sup>2</sup>	"	"	"	42	50	1000	100	1100	
Ruck B. H.	15	" E <sup>2</sup> E <sup>2</sup>	"	"	"	59	60	1300		1300	

Section No. 7

Congressional Township, No. 19 R. 3

SCALE:—Forty rods to an inch, or ten rods to a space, Congress Land, which is one mile square for a Section.

Number of acres in this Section, according to the UNITED STATES SURVEY, 627.62.



Co. Gravel Road. ---  
Sp. " " ---  
Dist. " ---  
14

# Montgomery County, Indiana, 1903.

Assessor's Plat-Book for

Franklin

Township, No. \_\_\_\_\_

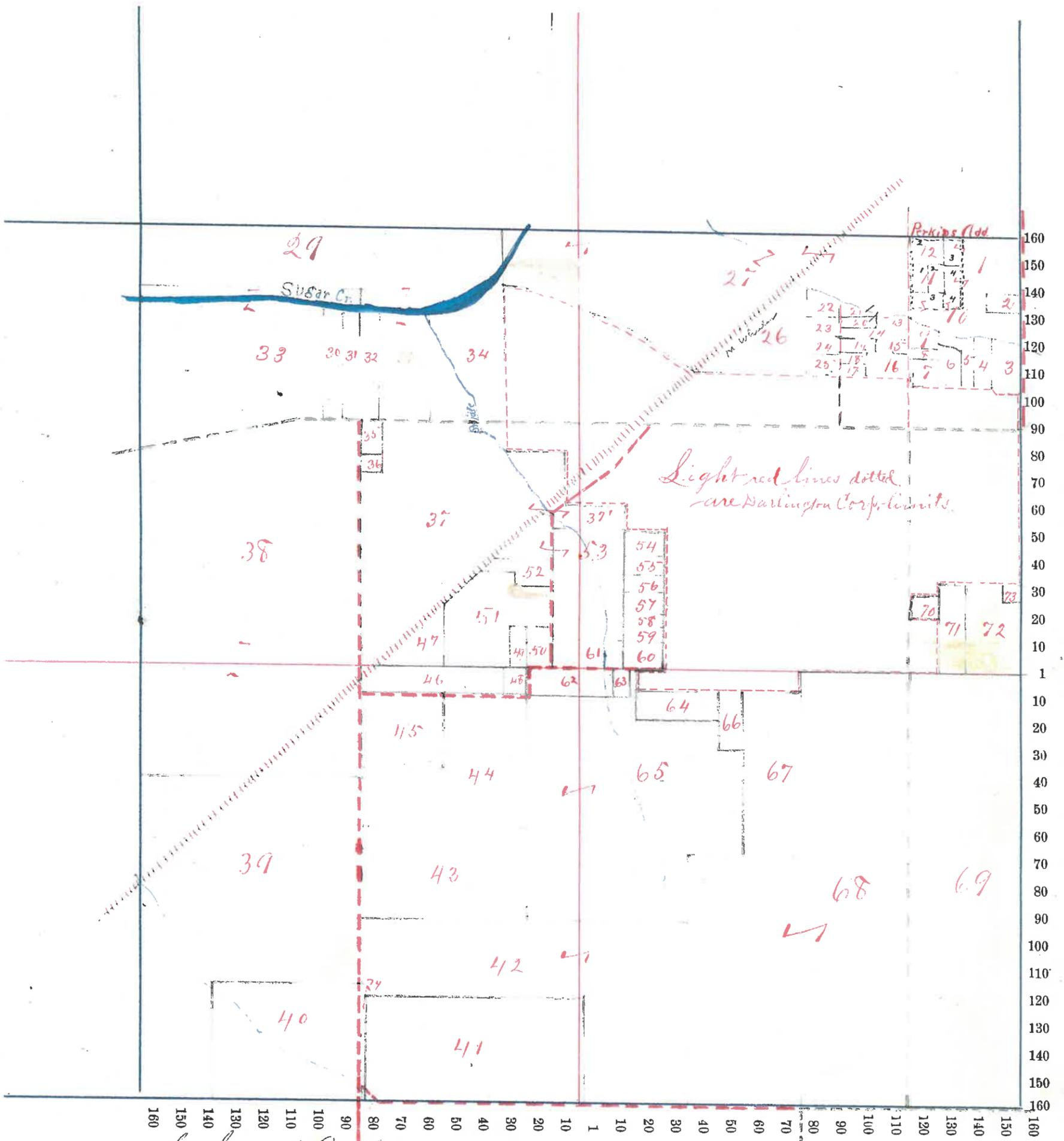
NAMES OF OWNERS	Number on Plat	DESCRIPTION	Section	Township	Range	Acres	Hundredths	Value of Land,	Value of Improve-ments,	Value of Lands and Improvements
Arman Sarah E.	12	Perkins add Lot 2						25	50	75
Armstrong John A. & C. B.	60	pt SW 1/4 SE 1/4	8	19	3	1	23	75	575	650
Bowers W. H.	69	E 2 E 2 SE 4	"	"	"	40		1680	350	2030
Boover J. M.	55	pt NW 1/4 NE 4	"	"	"		63	100	500	600
Best John	15	" NW 1/4	"	"	"		18	25	50	75
Black William	25	" "	"	"	"		20	40	200	240
Brenton Cynthia	36	" E 1/2 NW 1/4	"	"	"		34	50	125	175
Boover William	40	" W 1/2 SW 1/4	"	"	"	15		375	150	525
Bowers W. H.	54	" NE 1/4	"	"	"	1	60	125		125
Boots Martha A.	52	" "	"	"	"	5	65	325	800	1125
Bainford Thos E.	31	" NW 1/4 NW 1/4	"	"	"	2		100	550	650
Bowers Silas L.	57	" NW 1/4	"	"	"		50	100	500	600
Bink Nora L.	32	" E 1/2 NW 1/4	"	"	"	1	50	100	350	450
Butler Peterson	16	" NE 1/4	"	"	"		40	75		75
Buck B. H.	39	" S 1/4	"	"	"	45		1425	500	1925
Cox Elijah J.	67	" pt W 1/2 SE 1/4	"	"	"	4		180		180
Corbin Mary A.	2	" E 1/2 NE 1/4	"	"	"		50	80	150	230
Cook Abraham L.	14	" "	"	"	"		79	75	175	250
Cook Jos. W.	17	" NE 1/4	"	"	"		20	50	250	300
Condit Olga	10	" "	"	"	"	4	15	200	550	750
Boover Ida	15	Perkins 3-4	"	"	"		20	25	275	325
Cornis Joseph	72	pt SE 1/4 NE 1/4	"	"	"	7		120	100	220
Do	29	" NE 1/2 NW 1/4	"	"	"	21	70	625	475	1100
Cain Ella J.	23	" NE 1/4	"	"	"		61	75	125	200
Cain Mattie	22	" "	"	"	"		10	15	50	65
Chambers E. C. & M.	58	" "	"	"	"		50	75	300	375
Daugherty Jas S.	52	" E 1/2 NW 1/4	"	"	"	1	50	160	475	635
Dittamore Rachel	65	" S 1/2	"	"	"	35	37	1150	250	1400
Do	25	" NW 1/4 NW 1/4	"	"	"		25	50	300	350
Ellis Mary A.	63	" NW 1/4 SE 1/4	"	"	"		45	75	200	275
Finney John W. & Adeline	24	" NE 1/4 NE 1/4	"	"	"	1		50	25	75
Griffith Thomas	6	" "	"	"	"		50	50	375	425
Green A. R. & J.	35	" NW 1/4	"	"	"		28	25	10	35
Gobel Matthias J.	4	" E 1/2 NE 1/4	"	"	"		57	50	60	110
Green W. H.	13	" NW 1/4	"	"	"	19	52	600		600
Green A. R. & J.	33	" NW 1/4	"	"	"	29	75	960	200	1160
Hays W. & G. Russell	42	" S 1/2	"	"	"	20		700		700
Harland W. G.	41	" "	"	"	"		32	60	350	410
Hamilton R. J.	59	" W 1/2 NE 1/4	"	"	"	2		200	1550	1675
Do with J. M.	64	" SE 1/4	"	"	"		150	125		200
Hunt Wilson	30	" W 1/2 NW 1/4	"	"	"		92	110	175	285
Jackman J. & Nancy	46	" SW 1/4	"	"	"	45		30	75	105
Jackman Sherman W.	48	" "	"	"	"		37	65	550	615
Knute J. A. & S. E.	56	" NE 1/4	"	"	"	4	79	475		475
Kirkpatrick J. J.	51	" E 1/2 NW 1/4	"	"	"	65		2465	500	2965
Lewis M. A. & Daniel	38	" W 1/2	"	"	"		84	125		125
LaFollette Jos. W.	7	" NE 1/4 NE 1/4	"	"	"		30	15	40	55
Lane Mary	9	" NE 1/2	"	"	"	15	58	525		525
Larrison Robt. H.	27	" "	"	"	"		23	1000		1000
Lynch W. B.	37	" E 1/2 NW 1/4	"	"	"	10		10	25	35
Lynch Ellen	8	" NW 1/4 NE 1/4	"	"	"	4		225		225
Miller Sarah E.	45	" E 1/2 SW 1/4	"	"	"	20		100	200	300
Milner Geo. H.	70	" SE 1/4 NE 1/4	"	"	"	1	25	100	200	300
Mikels Eva J.	61	" NE 1/4	"	"	"		93	40		40
Mount Benjamin	5	" "	"	"	"	2	78	250	400	650
Murning Ida	49	" E 1/2 NW 1/4	"	"	"		70	70		70
McCain John W.	1	" NE 1/4 NE 1/4	"	"	"		65	65	200	265
Do	3	Perkins Add 3-4	"	"	"		103	100		100
McClure John H.	66	pt NW 1/4 SE 1/4	"	"	"	64		2700	425	3125
Petro Sarah	68	" SE 1/4	"	"	"		20	25	125	150
Peebles Hannah M. et al	20	" NW 1/4	"	"	"		50	25	20	45
Patrick Maria P.	21	" "	"	"	"		75	25		25
Peterson L. A. J.	74	" SW 1/4	"	"	"		40	100	425	525
Russell C. H.	71	" NE 1/4	"	"	"	2		225	425	650
Stokes Jas. M.	71	" S 1/2	"	"	"	1	62	40	75	110
Shaw Jasper N.	62	" NW 1/4	"	"	"	14	50	675	275	950
Shaw Hon. E.	47	" NW 1/4	"	"	"	14		660	275	935
Thornburgh H. H.	44	" SW 1/4	"	"	"	2	70	125		125
Vancleave Jennie	43	" SW 1/4	"	"	"		21	25	100	125
Wheeler Mary	26	" NE 1/4	"	"	"		16	20	100	120
Warren Francis E.	19	" "	"	"	"		50	100		150
Ziegler Martin J.	73	" "	"	"	"					
Lynch Geo. B.	11	Perkins 1-2	"	"	"					

Section No. 8

Congressional Township, No. 19 R. 3

SCALE:—Forty rods to an inch, or ten rods to a space, Congress Land, which is one mile square for a Section.

Number of acres in this Section, according to the UNITED STATES SURVEY, 494.43



Co. Gravel Road.

Dist

# Montgomery County, Indiana, 1903.

Assessor's Plat-Book for

Franklin

Township, No. \_\_\_\_\_

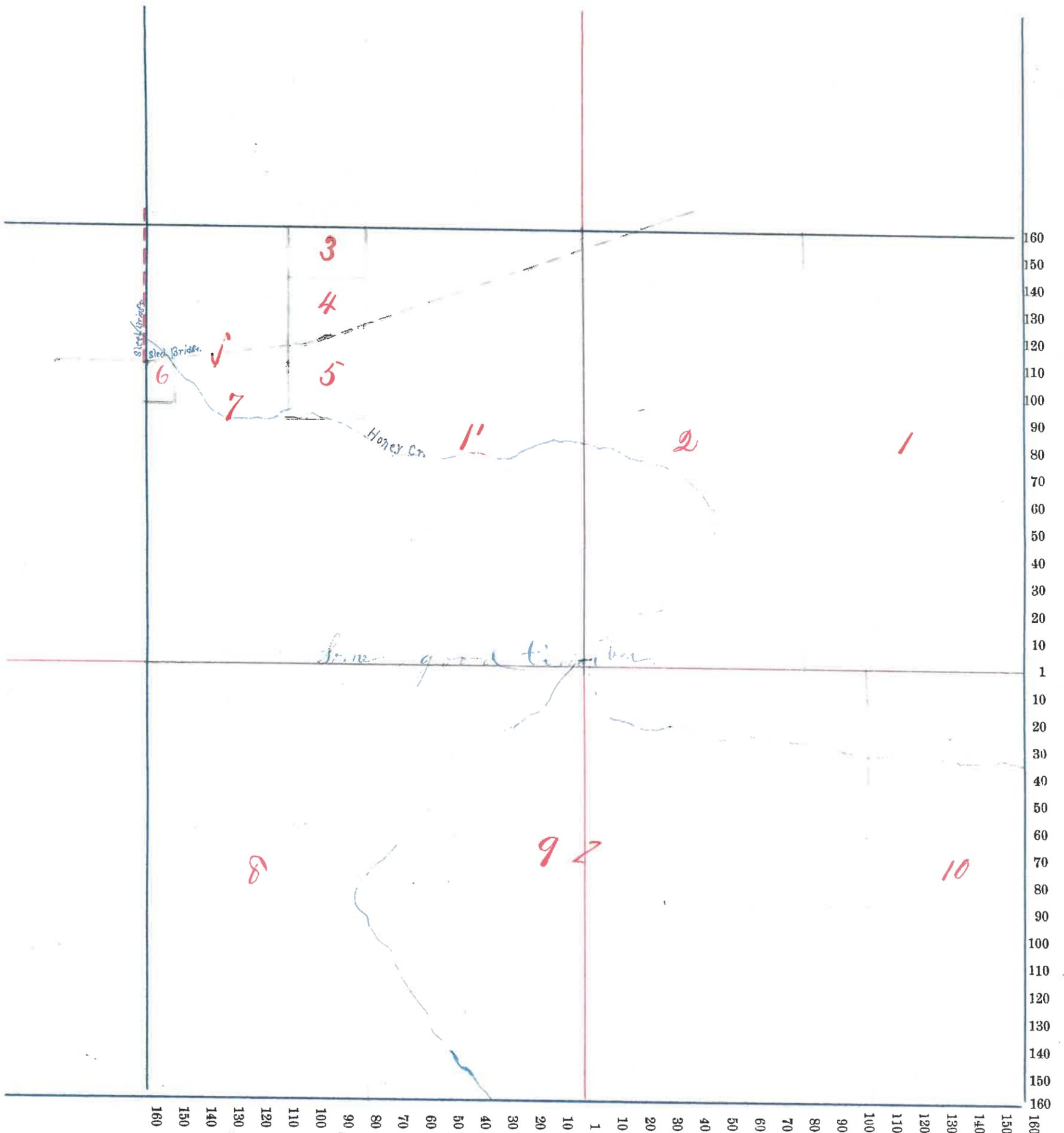
NAMES OF OWNERS	Number on Plat	DESCRIPTION	Section	Township	Range	Acres	Hundredths	Value of Land,	Value of Improve-ments,	Value of Lands and Improvements
✓ Cox Isaac H.	1									
	1	Pt A <sup>2</sup>	9	19	3	160		5900	2650	8550
✓ Peacock Enoch	2	" W <sup>2</sup> N <sup>W</sup> 4	9	"	"	80		2800	125	2925
✓ Friends Cemetery	3									
✓ Friends Church	4									
✓ Pudlock Saml <sup>l</sup> Jennie	5	Pt W <sup>2</sup> N <sup>W</sup> 4	9	"	"	475		250	500	7500
✓ Coy Albert	6	" " N <sup>W</sup> 4	"	"	"	1		100	900	1000
✓ Coy Emily	7	Pt W <sup>2</sup> N <sup>W</sup> 4	"	"	"	69		2630	1000	3630
✓ Bowers Abraham	8	" W <sup>2</sup> S <sup>W</sup> 4	9	"	"	80		3330		3330
✓ Tribbett James H.	9	Pt S <sup>2</sup>	9	"	"	182		936900	875	7775
✓ Tribbett Clark C.	10	" E <sup>2</sup> S <sup>E</sup> 4	"	"	"	5707		2055	50	2105

Section No. 9

Congressional Township, No. 19 R. 3

SCALE:—Forty rods to an inch, or ten rods to a space, Congress Land, which is one mile square for a Section.

Number of acres in this Section, according to the UNITED STATES SURVEY, 634.75



See Gravel Road  
Sp. dirt " 

# Montgomery County, Indiana, 1903.

Assessor's Plat-Book for Franklin Township, No. \_\_\_\_\_

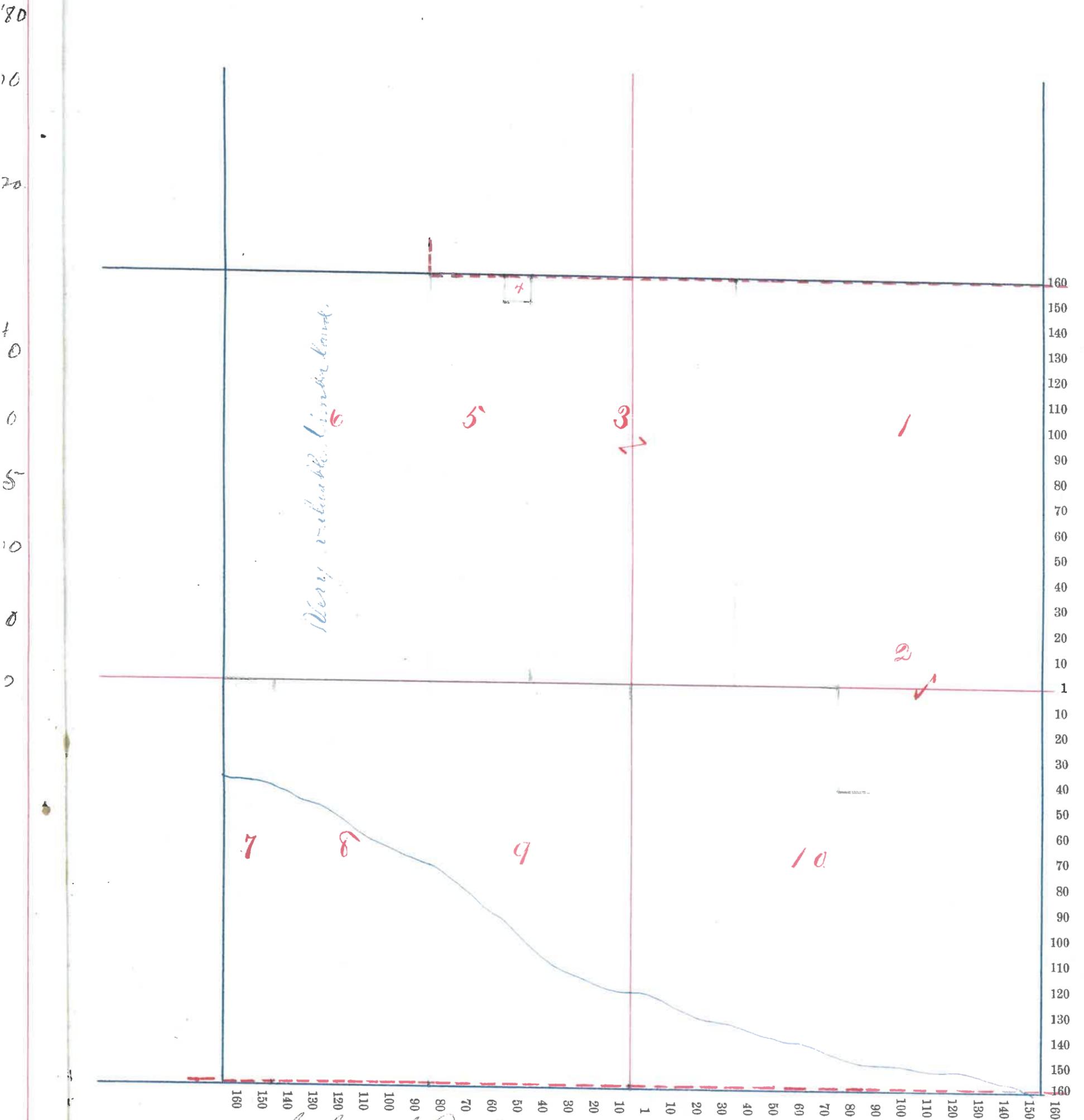
NAMES OF OWNERS	Number on Plat	DESCRIPTION	Section	Township	Range	Acres	Hundredths	Value of Land,	Value of Improve-ments,	Value of Lands and Improvements
Harris Franklin C.	1	Pt E <sup>2</sup> N <sup>E</sup> 4	10	19	3	90		3480		3480
Harris Caroline	2	" E <sup>2</sup>	"	"	"	50		1500	300	1800
Woody A. H.	3	W <sup>2</sup> W <sup>2</sup> N <sup>E</sup> 4	"	"	"	80		3120	1000	4120
"	"	E <sup>2</sup> E <sup>2</sup> N <sup>W</sup> 4	"	"	"					
School No 8	4									
Henderson D. A. and Willard W.	5	Pt E <sup>2</sup> N <sup>W</sup> 4	9	"	"	40		1360	300	1660
Cox Isaac W.	6	Pt W <sup>2</sup> N <sup>W</sup> 4	9	"	"	80		3600		3600
Fribbitt Chas. C.	7	Pt W <sup>2</sup> S <sup>W</sup> 4	9	"	"	20		740	75	815
Boher Elizabeth	8	Pt W <sup>2</sup> S <sup>W</sup> 4	9	"	"	60		2000		2000
Martin Eva A.	9	Pt E <sup>2</sup> S <sup>W</sup> 4	9	"	"	80		3020	50	3070
Thompson L. C.	10	Pt S <sup>E</sup> 4	9	"	"	140		5660	1000	6660

Section No. 10.

Congressional Township, No. 19 R. 3

SCALE:—Forty rods to an inch, or ten rods to a space, Congress Land, which is one mile square for a Section.

Number of acres in this Section, according to the UNITED STATES SURVEY, 640.



*Very valuable timber land.*

*Gravel Road*  
*Dirt*  
20

# Montgomery County, Indiana, 1903.

Assessor's Plat-Book for Franklin

Township, No. \_\_\_\_\_

NAMES OF OWNERS	Number on Plat	DESCRIPTION	Section	Township	Range	Acres	Hundredths	Value of Land,	Value of Improve-ments,	Value of Lands and Improvements
✓ <i>Caster Indiana</i>	1	<i>Plt E<sup>2</sup> NE<sup>4</sup></i>	11	19	3	40		1175	50	122
✓ <i>Coy Ira</i>	2	<i>Plt NE<sup>4</sup></i>	"	"	"	120		4400	250	46
✓ <i>Clouser Martin L.</i>	3	<i>NE<sup>4</sup> NW<sup>4</sup></i>	"	"	"	40		1600	250	185
✓ <i>Clouser Alfred F.</i>	4	<i>SE<sup>4</sup> NW<sup>4</sup></i>	"	"	"	40		1550		155
✓ <i>Hewitt John R.</i>	5	<i>W<sup>2</sup> NW<sup>4</sup></i>	"	"	"	80		3075	600	367
✓ <i>Tribbett Frank H.</i>	6	<i>W<sup>2</sup> SW<sup>4</sup></i>	"	"	"	80		3140	750	389
✓ <i>Craig James W.</i>	7	<i>E<sup>2</sup> SW<sup>4</sup></i>	"	"	"	80		2770	400	317
✓ <i>Clouser S.P. &amp; S.</i>	8	<i>Plt W<sup>2</sup> SE<sup>4</sup></i>	"	"	"	76	70	2040	200	224
✓ <i>Christian Church</i>	9		"	"	"					
✓ <i>Hopkins Isaac</i>	10	<i>Plt S<sup>2</sup> W<sup>2</sup> SE<sup>4</sup></i>	"	"	"	3		105	75	18
✓ <i>Endicott Ann</i>	11	<i>Plt E<sup>2</sup> SE<sup>4</sup></i>	"	"	"	79		2530	900	343
✓ <i>Booker Martha C.</i>	12	<i>Plt N<sup>2</sup> E<sup>2</sup> SE<sup>4</sup></i>	"	"	"	1		50	75	12



Montgomery County, Indiana, 1903.

Assessor's Plat-Book for Franklin Township, No. \_\_\_\_\_

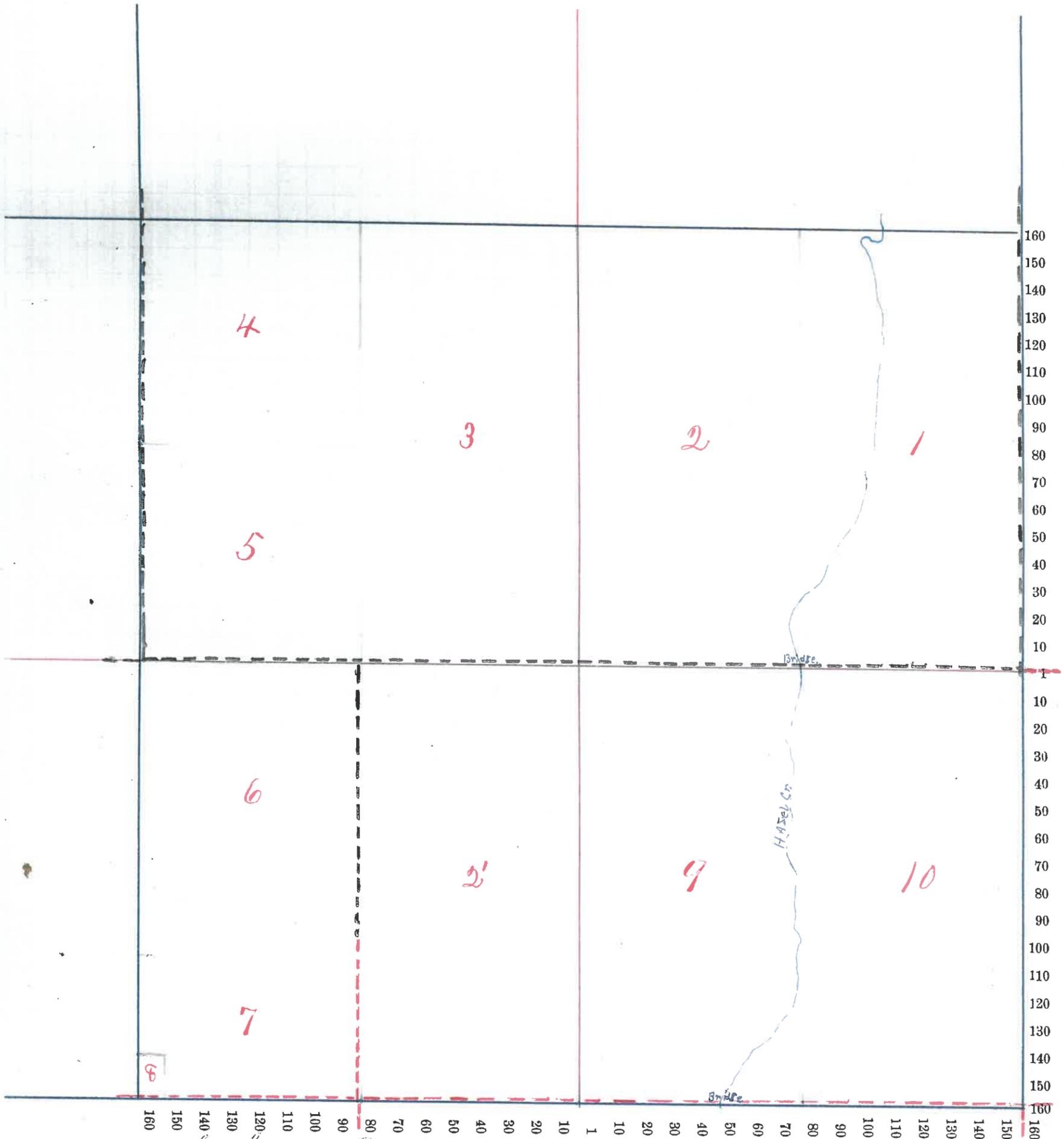
NAMES OF OWNERS	Number on Plat	DESCRIPTION		Section	Township	Range	Acres	Hundredths	Value of Land,	Value of Improve-ments,	Value of Lands and Improvements
✓ Bratton John A.	1	E <sup>2</sup>	NE 4	12	19	3	80		2340	275	2615
✓ Needham Lee P. Co.	2	W <sup>2</sup>	NE 4	"	"	"	80		2780	250	3030
	2'	E <sup>2</sup>	SW 4	"	"	"	80		2980	750	3730
✓ Binford Wm P.	3	E <sup>2</sup>	NW 4	"	"	"	80		2700	150	2850
✓ Duggy Elmer O.	4	NW 4	NW 4	"	"	"	40		1185	225	1410
✓ Hutchens Jesse	5	SW	NW 4	"	"	"	40		1260	225	1485
✓ Caldwell J. F. M. O.	6	Plt	W <sup>2</sup> SW 4	"	"	"	52	66	1800	300	2100
No 2. School	7										
✓ Bowen Wm & Clara	7	Plt	W <sup>2</sup> SW 4	"	"	"	26	33	710	150	860
✓ Hampton Mike J.	9	W <sup>2</sup>	SE 4	"	"	"	80		2860	600	3460
✓ Thompson Fred	10	E <sup>2</sup>	SE 4	"	"	"	79	50	3180	250	3430

Section No. 12

Congressional Township, No. 19 R. 3

SCALE:—Forty rods to an inch, or ten rods to a space, Congress Land, which is one mile square for a Section.

Number of acres in this Section, according to the UNITED STATES SURVEY, 638.99



Co. Gravel Road  
Sp. Dist

Montgomery County, Indiana, 1903.

Assessor's Plat-Book for Franklin Township, No. \_\_\_\_\_

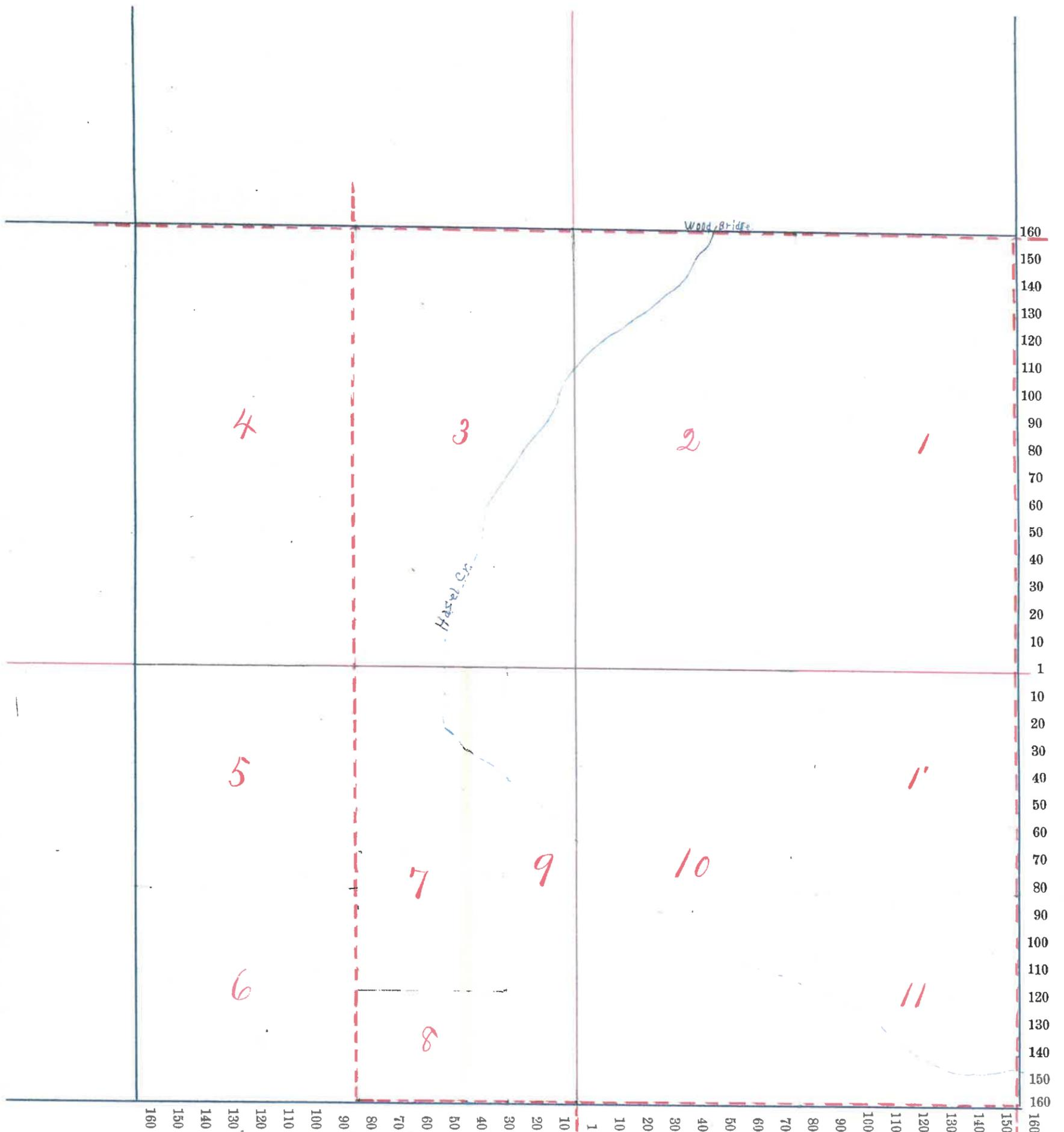
NAMES OF OWNERS	Number on Plat	DESCRIPTION	Section	Township	Range	Acres	Hundredths	Value of Land,	Value of Improve-ments,	Value of Lands and Improvements
Zeigler Martin J. Ac.	1 1'	E <sup>2</sup> NE <sup>4</sup> NE <sup>4</sup> SE <sup>4</sup>	13	19	3	80 40	1	4425	750	5175
Needham Josephus	2	N <sup>12</sup> NE <sup>4</sup>	"	"	"	80		3100	250	3350
Needham Lee P.	3	E <sup>2</sup> NW <sup>4</sup>	"	"	"	80		2900	250	3150
Bundy Quincy	4	N <sup>12</sup> NW <sup>4</sup>	"	"	"	80		2980	400	3380
Deek Samuel	5	NW <sup>4</sup> SW <sup>4</sup>	"	"	"	40		1480	450	1930
Boher Elkanah	6	SW <sup>4</sup> SW <sup>4</sup>	"	"	"	40		1480	650	2130
Brown W <sup>rd</sup> & Nancy	7	N <sup>12</sup> E <sup>2</sup> SW <sup>4</sup>	"	"	"	40		1475	225	1700
Brown Francis G.	8	P <sup>1</sup> SE <sup>4</sup> SW <sup>4</sup>	"	"	"	15		485		485
Brown F. G. & M. C.	9	SE <sup>4</sup> SW <sup>4</sup>	"	"	"	25		860	175	1035
Deek Isaac	10	N <sup>12</sup> SE <sup>4</sup>	"	"	"	80		2700	525	3225
Bowers Jesse A.	11	SE <sup>4</sup> SE <sup>4</sup>	"	"	"	40		1240	400	1640

Section No. 13.

Congressional Township, No. 19, R. 3

SCALE:—Forty rods to an inch, or ten rods to a space, Congress Land, which is one mile square for a Section.

Number of acres in this Section, according to the UNITED STATES SURVEY, 640



Co. Gravel Road  
Dirt  
26

Montgomery County, Indiana, 1903.

Assessor's Plat-Book for Franklin Township, No. \_\_\_\_\_

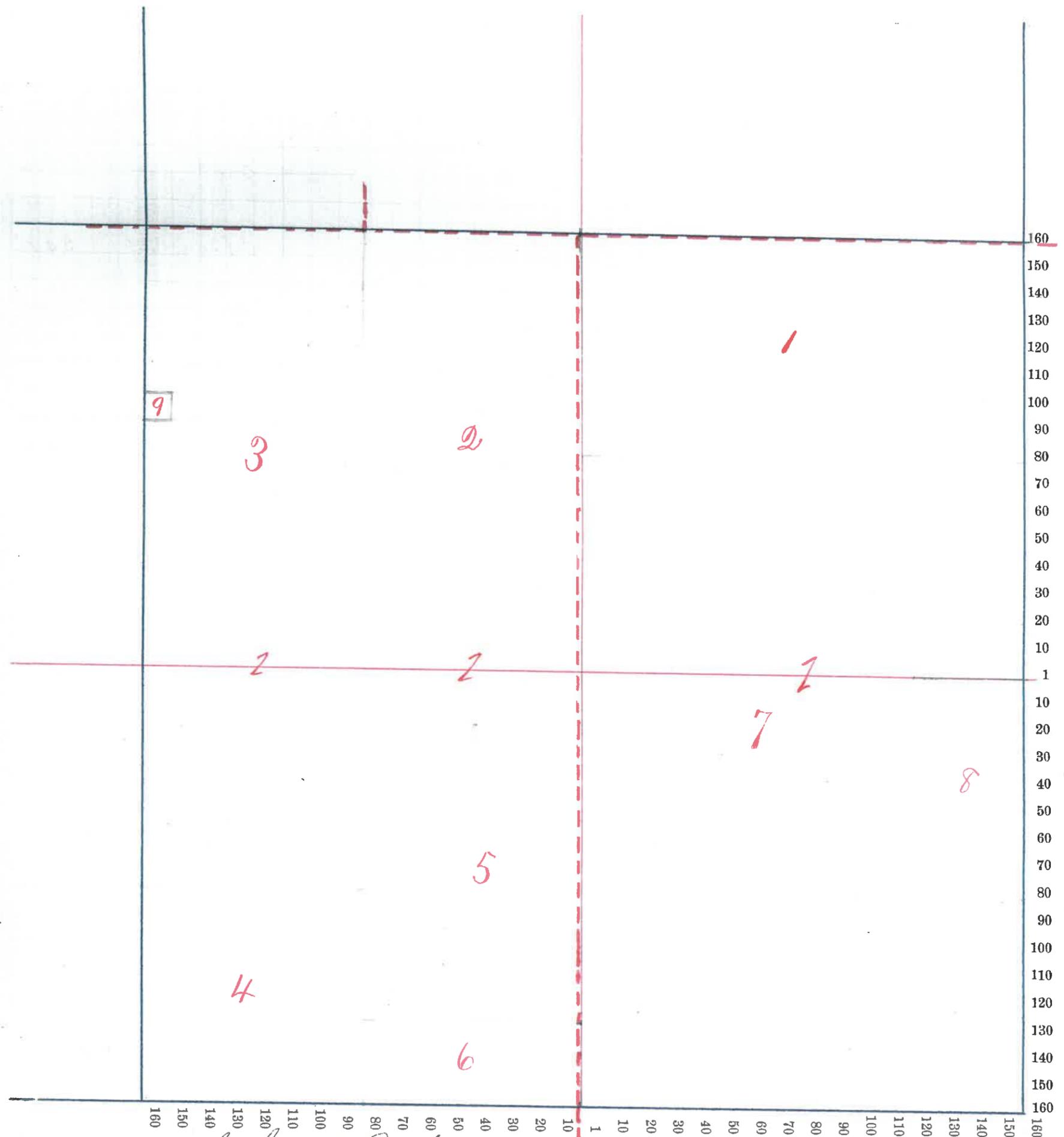
NAMES OF OWNERS	Number on Plat	DESCRIPTION	Section	Township	Range	Acre	Hundredths	Value of Land,	Value of Improve-ments,	Value of Lands and Improvements
McDaniel Cecrona	1	N <sup>2</sup> NE <sup>4</sup>	14	19	3	79	30	2590	225	2815
Mikels Joel W.	2	Plt E <sup>2</sup> NW <sup>4</sup>	"	"	"	91		3060	200	3260
Kashner George	3	Plt N <sup>2</sup>	"	"	"	120		4180	950	5130
Kucille John A.	4	SW <sup>4</sup> SW <sup>4</sup>	"	"	"	40		1280		1280
Lough Sam'l J.	5	Plt E <sup>2</sup> SW <sup>4</sup>	"	"	"	52	50	1800	300	2100
Bundy Marie C.	6	" " SW <sup>4</sup>	"	"	"	16	50	500	75	575
Flanigan Rebecca	7	Plt E <sup>2</sup>	"	"	"	220		7640	40	7680
Dick Samuel	8	E <sup>2</sup> NE <sup>4</sup> SE <sup>4</sup>	"	"	"	20		700		700
Mikels Family Com.	9									

Section No. 14

Congressional Township, No. 19 R. 3

SCALE:—Forty rods to an inch, or ten rods to a space, Congress Land, which is one mile square for a Section.

Number of acres in this Section, according to the UNITED STATES SURVEY, 639.30



Gravel Road. ---  
Dirt " ---  
28

# Montgomery County, Indiana, 1903.

Assessor's Plat-Book for Franklin Township, No. \_\_\_\_\_

NAMES OF OWNERS	Number on Plat	DESCRIPTION	Section	Township	Range	Acres	Hundredths	Value of Land,	Value of Improve-ments,	Value of Lands and Improvements
Sadlock Sam <sup>l</sup> Jennie	1	Plt E <sup>2</sup> E <sup>2</sup>	15	19	3	100		3700	125	3825
Woody Gurney	2	W <sup>2</sup> NE4	"	"	"	80		2850	575	3425
Cook Cleve M.	3	N <sup>W</sup> 4	"	"	"	160		5725	900	6625
Buchanan Jas. F.	4	W <sup>2</sup> S <sup>W</sup> 4	"	"	"	80		2860	150	3010
Craig Vincent C.	5	E <sup>2</sup> S <sup>W</sup> 4 <sup>2</sup> W <sup>2</sup> SE4	"	"	"	160		5120	250	5370
Knittle John A.	6	Plt E <sup>2</sup> SE4	"	"	"	60		2020	50	2070



# Montgomery County, Indiana, 1903.

Assessor's Plat-Book for Franklin Township, No. \_\_\_\_\_

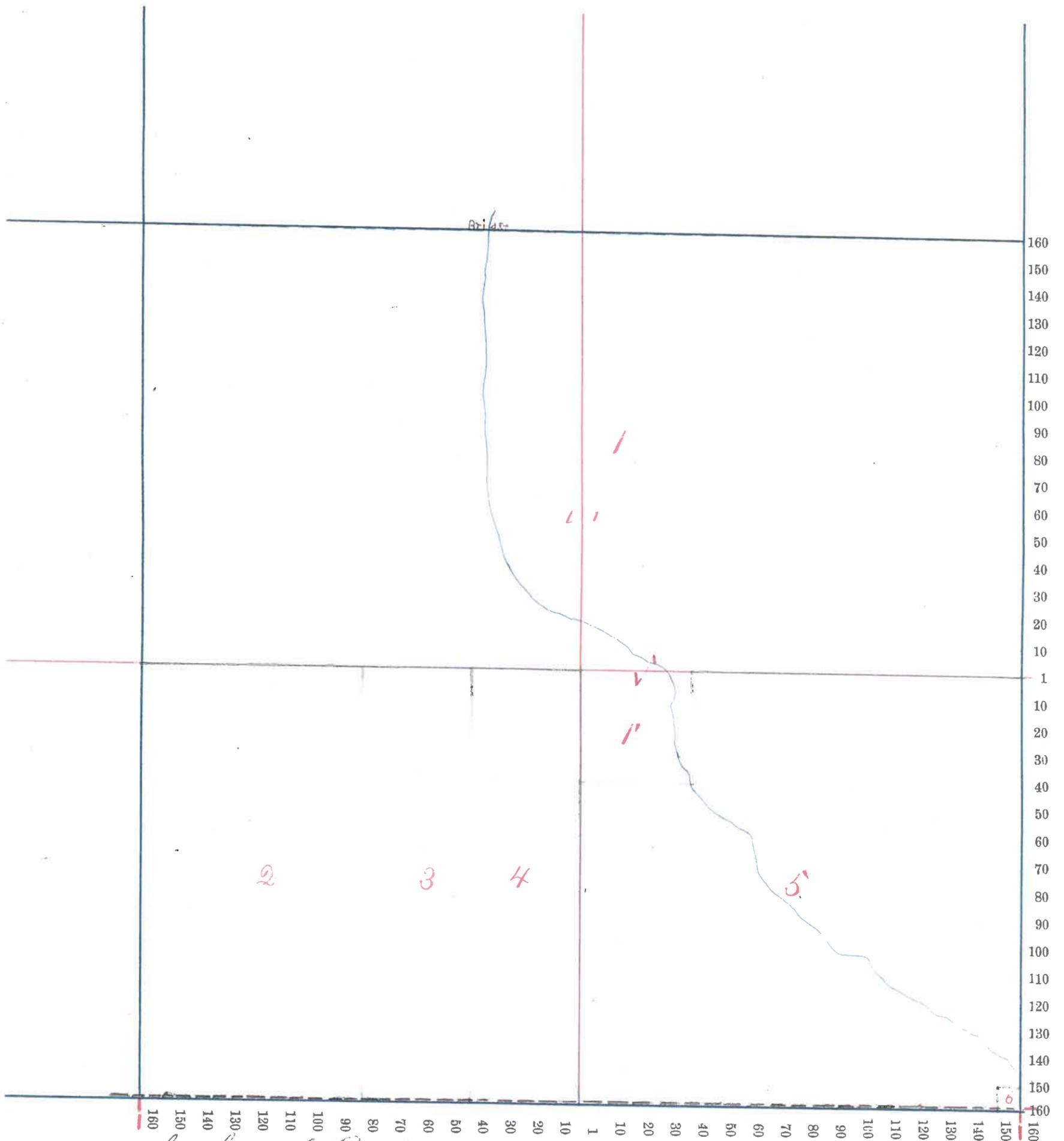
NAMES OF OWNERS	Number on Plat	DESCRIPTION	Section	Township	Range	Acres	Hundredths	Value of Land,	Value of Improve-ments,	Value of Lands and Improvements
Buchanan Wm. A.	1	N <sup>2</sup> E <sup>1</sup> N <sup>1</sup> 4 N <sup>1</sup> 4 SE <sup>4</sup>	16	19	3	330		12300	1500	13800
Cluster Mont. & Clif.	2	W <sup>2</sup> SW <sup>4</sup>	"	"	"	80		2780	400	3180
Quinnice Wm. C.	3	W <sup>2</sup> E <sup>2</sup> SW <sup>4</sup>	"	"	"	40		1500	200	1700
Quinnice Minnie	4	E <sup>2</sup> E <sup>2</sup> SW <sup>4</sup>	"	"	"	40		1400		1400
Buchanan Jas. F.	5	Plt SE <sup>4</sup>	"	"	"	149	50	5215	550	5765
No 7 School	6									

Section No. 16

Congressional Township, No. 19 R. 3

SCALE:—Forty rods to an inch, or ten rods to a space, Congress Land, which is one mile square for a Section.

Number of acres in this Section, according to the UNITED STATES SURVEY, 639.50



to Gravel Road —  
Sp. Dist "

# Montgomery County, Indiana, 1903.

Assessor's Plat-Book for Franklin Township, No. \_\_\_\_\_

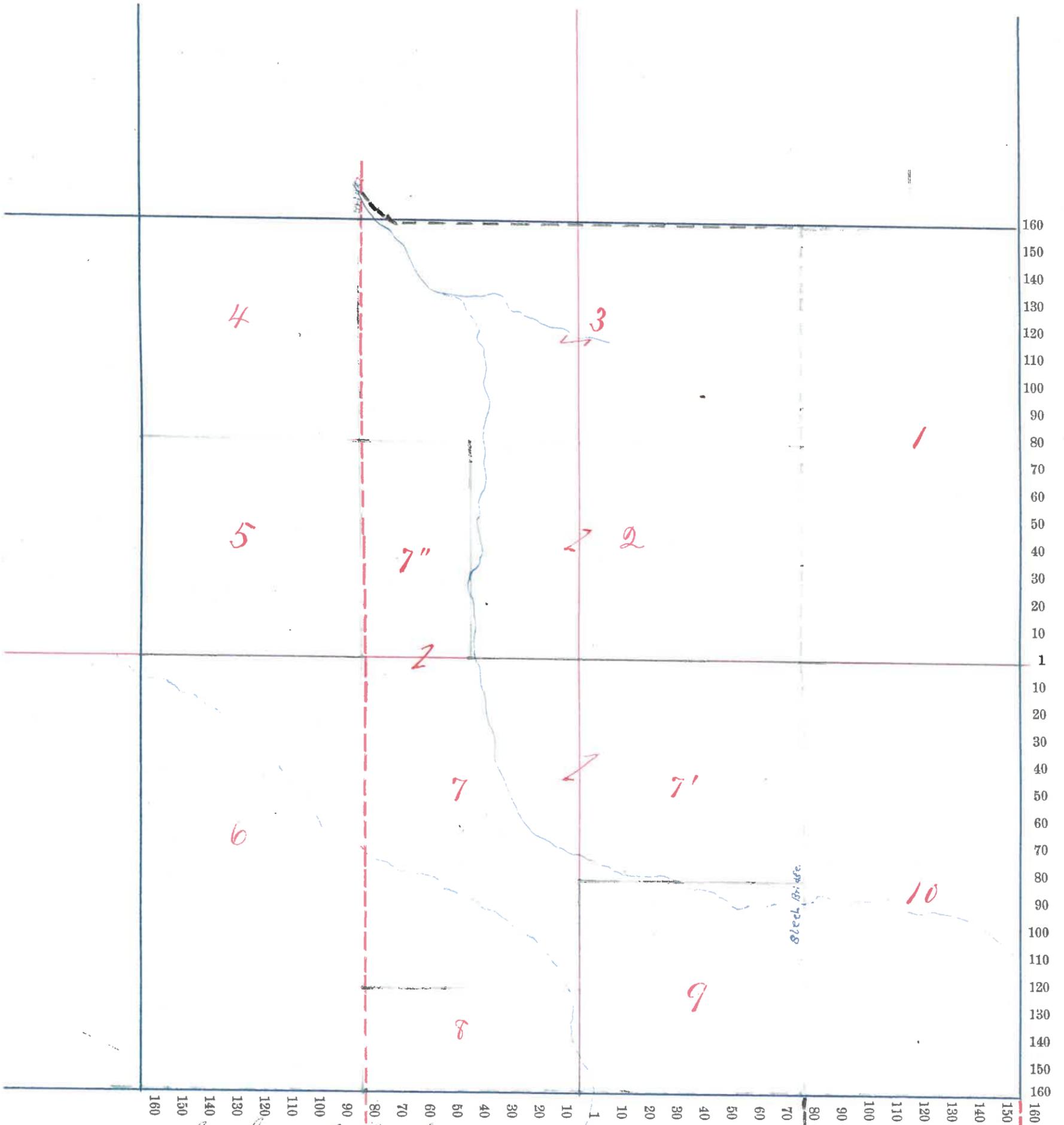
NAMES OF OWNERS	Number on Plat	DESCRIPTION	Section	Township	Range	Acres	Hundredths	Value of Land,	Value of Improve-ments,	Value of Lands and Improvements
Spry Jas. & Priscilla	1	E <sup>2</sup> NE <sup>4</sup>	17	19	3	50		2700	450	3150
Woody A. H.	2	PT NE <sup>2</sup>	17	"	"	60		1950	400	2350
Hurland Wm. G.	3	PT NE <sup>2</sup>	"	"	"	80		2500	125	2625
Townsley Peter	4	NE <sup>1/4</sup> NE <sup>1/4</sup>	"	"	"	40		1140	240	1380
Bisford T. E.	5	SW <sup>1/4</sup> NE <sup>1/4</sup>	"	"	"	40		1140		1140
Coyle A. M., C. A. & L. H.	6	NE <sup>2</sup> SW <sup>1/4</sup>	"	"	"	80		2370	450	2770
Hurland Willard P.	7	PT E <sup>2</sup> SW <sup>1/4</sup>	"	"	"	120		3500	100	3600
Do.	7'	NE <sup>1/4</sup> SE <sup>1/4</sup>	"	"	"					
Do.	7"	NE <sup>2</sup> SE <sup>1/4</sup> NE <sup>1/4</sup>	"	"	"					
Taylor W. F. & Flora B.	8	S <sup>2</sup> SE <sup>1/4</sup> SW <sup>1/4</sup>	"	"	"	20		600		600
McClaskey C. P.	9	SW <sup>1/4</sup> SE <sup>1/4</sup>	"	"	"	40		1560	200	1760
Custer Dyon & Eliz'	10	E <sup>2</sup> SE <sup>1/4</sup>	"	"	"	80		2670	175	2845

Section No. 17.

Congressional Township, No. 19 R. 3.

SCALE:—Forty rods to an inch, or ten rods to a space, Congress Land, which is one mile square for a Section.

Number of acres in this Section, according to the UNITED STATES SURVEY, 640.



Co. Gravel Road -  
Sp. " " -  
Dirt " "

34

# Montgomery County, Indiana, 1903.

Assessor's Plat-Book for Franklin Township, No. \_\_\_\_\_

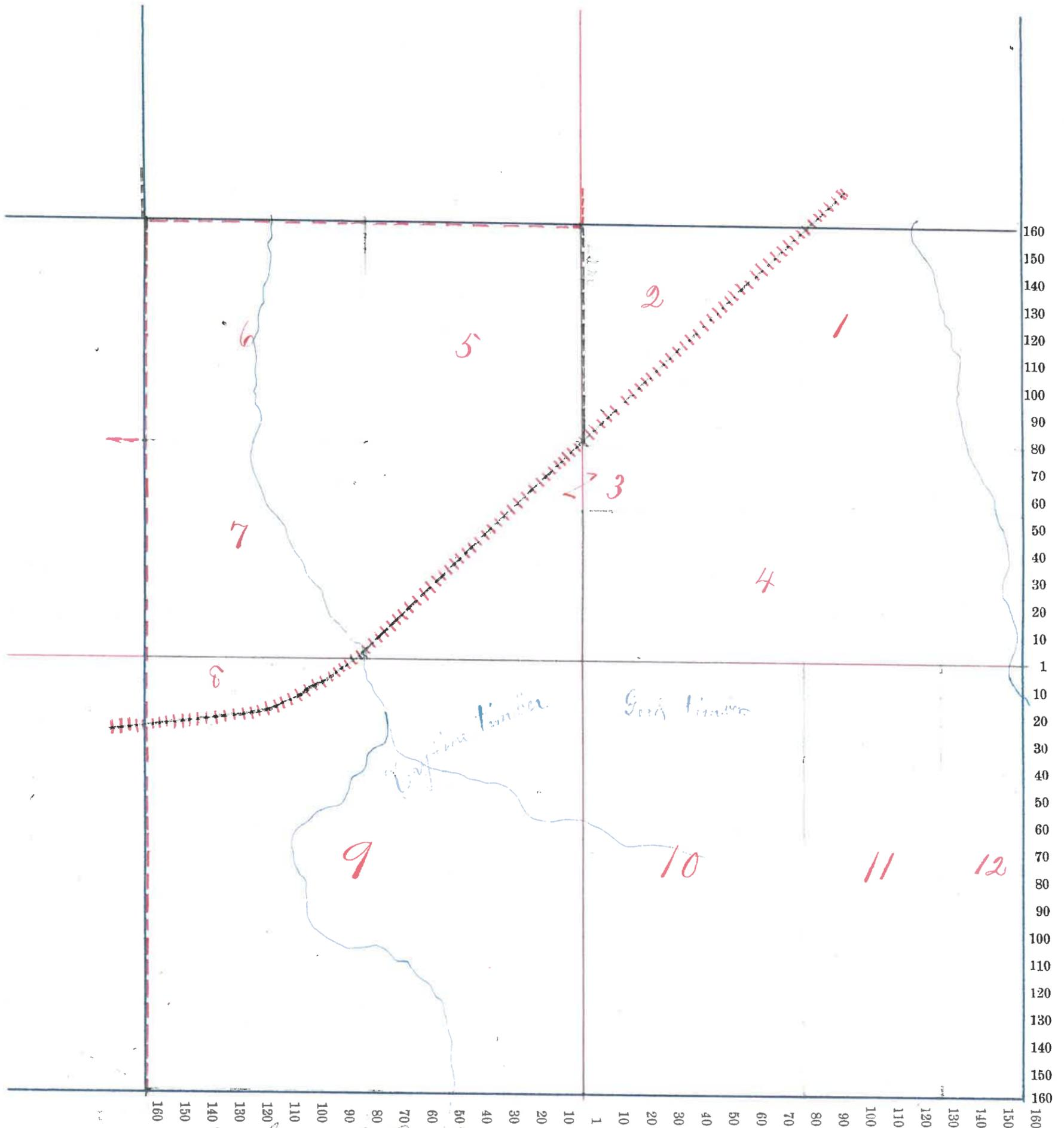
NAMES OF OWNERS	Number on Plat	DESCRIPTION	Section	Township	Range	Acres	Hundredths	Value of Land,	Value of Improve-ments,	Value of Lands and Improvements
✓ Buck Benj. H.	1	Pt NE4	18	14	3	65		1500		1500
✓ Butler B. H.	2	Pt NW4 NE4	"	"	"	13		480		480
✓ Mott John	3	Pt A <sup>2</sup>	"	"	"	51		1425	75	1500
✓ Mott Mary A.	4	Pt S <sup>2</sup> NE4	"	"	"	55		1150	150	1300
✓ Sweeney J. H. & C. L.	5	E <sup>2</sup> NW4	"	"	"	51		1765	175	1940
✓ Cole Wm. T. & R. C.	6	NW4 NW4	"	"	"	40		1260	220	1480
✓ Cox C. H. & Jennie	7	SW4 NW4	"	"	"	42	50	1300		1300
✓ Thornburgh H. H.	9	Pt SW4	"	"	"	153		5290	1200	6490
✓ Britton Geo. W. & A. G.	8	Pt NW <sup>2</sup> SW4	"	"	"	7		200	50	250
✓ Thornburgh J. W.	10	W <sup>2</sup> SE4	"	"	"	80		2840	500	3340
✓ Flanigan Dr. & Alice	12	Pt E <sup>2</sup> SE4	"	"	"	30		1120	450	1570
✓ " Dr. & Alice	11	" " "	"	"	"	50		1890		1890

Section No. 18.

Congressional Township, No. 19 R. 3.

SCALE:—Forty rods to an inch, or ten rods to a space, Congress Land, which is one mile square for a Section.

Number of acres in this Section, according to the UNITED STATES SURVEY, 638



Gravel Road  
Dirt  
36

# Montgomery County, Indiana, 1903.

Assessor's Plat-Book for Franklin Township, No. \_\_\_\_\_

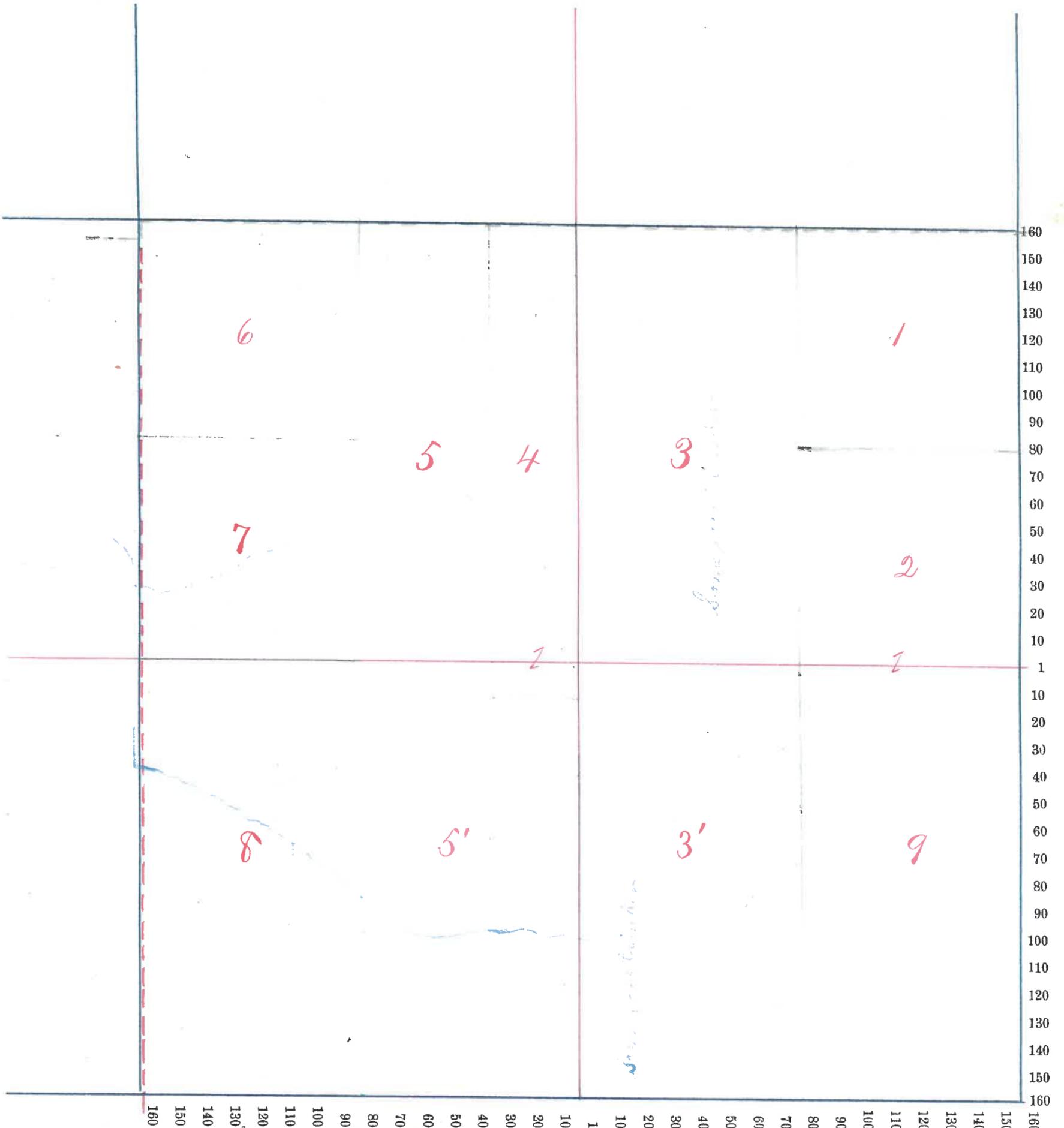
NAMES OF OWNERS	Number on Plat	DESCRIPTION	Section	Township	Range	Acres	Hundredths	Value of Land,	Value of Improve-ments,	Value of Lands and Improvements
Francis Geo. W.	1	NE <sup>4</sup> NE <sup>4</sup>	19	14	3	40		1380		1380
" Geo. W. & F. V.	2	Plt E <sup>2</sup> E <sup>2</sup>	"	"	"	41		1110	125	1235
Butler Pleasant No.	3	Q <sup>1</sup> NE <sup>4</sup>	"	"	"	80		2130		2130
	3'	W <sup>2</sup> SE <sup>4</sup>	"	"	"	80		2640	700	3340
Thornburgh J. W.	4	Plt E <sup>2</sup> W <sup>2</sup>	"	"	"	35		1250		1250
Thornburgh H. H. No.	5	Plt E <sup>2</sup> W <sup>2</sup>	"	"	"	50		1800	25	1825
	5'	" " SW <sup>4</sup>	"	"	"	75		2220		2220
Francis Margaret	6	SW <sup>4</sup> SW <sup>4</sup>	"	"	"	40		1250	225	1475
Loback C. M.	7	SW <sup>4</sup> SW <sup>4</sup>	"	"	"	42	50	1300		1300
Foust Sarah J.	8	W <sup>2</sup> SW <sup>4</sup>	"	"	"	80		2920	950	3870
Lynch W. R.	9	E <sup>2</sup> SE <sup>4</sup>				79		2800	525	3325

Section No. 19.

Congressional Township, No. 19 R. 3.

SCALE:—Forty rods to an inch, or ten rods to a space, Congress Land, which is one mile square for a Section.

Number of acres in this Section, according to the UNITED STATES SURVEY, 645.50



Co. Gravel Road.  
Dirt  
38

Montgomery County, Indiana, 1903.

Assessor's Plat-Book for Franklin Township, No. \_\_\_\_\_

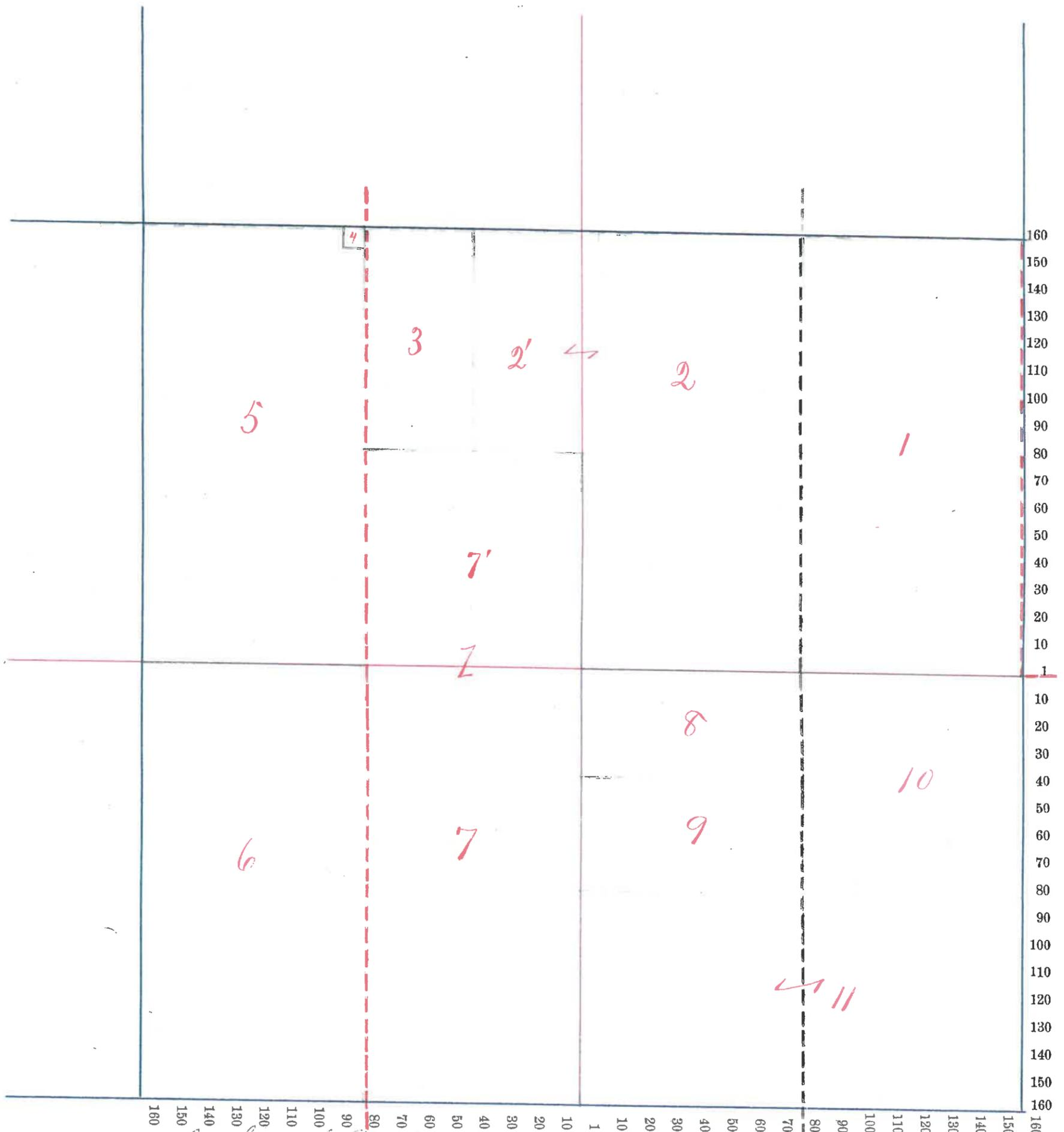
NAMES OF OWNERS	Number on Plat	DESCRIPTION	Section	Township	Range	Acres	Hundredths	Value of Land,	Value of Improve-	Value of Lands and
								ments,	Improvements	
✓ M. C. Blaskey W <sup>12</sup> P. & J. H.	1	C <sup>2</sup> NE4	20	19	3	80		2440	150	2590
✓ M. C. Blaskey C. P. No.	2	W <sup>2</sup> NE4	"	"	"	80		3160	550	3710
	2'	C <sup>2</sup> NE4 NW4	"	"	"	20		680		680
✓ Taylor W. F. & Flora B.	3	W <sup>2</sup> NE4 NW4	"	"	"	20		640	125	765
No 10 School	4									
✓ Smith Leahy	5	W <sup>2</sup> NW4	"	"	"	79	50	2660	300	2960
✓ Lynch W <sup>13</sup> R.	6	W <sup>2</sup> SW4	"	"	"	80		3040		3040
✓ Sellar W <sup>12</sup> C. No.	7	C <sup>2</sup> SW4	"	"	"	80		4380	600	4980
	7'	SE4 NW4	"	"	"	40				
✓ M. Daniel J. R. & D. M.	8	Pt NW4 SE4	"	"	"	19	50	670		670
✓ M. Daniel Ida M.	9	NE4 SE4	"	"	"	40		1265	125	1390
✓ M. Daniel Alice	10	Pt NW4 SE4	"	"	"	20		710	50	760
✓ Youngs Albert C.	11	S <sup>2</sup> SE4	"	"	"	80		2720		2720

Section No. 20.

Congressional Township, No. 19 R. 3.

SCALE:—Forty rods to an inch, or ten rods to a space, Congress Land, which is one mile square for a Section.

Number of acres in this Section, according to the UNITED STATES SURVEY, 639.50



*Go. Gravel Road*

*Dirt*

40

Montgomery County, Indiana, 1903.

Assessor's Plat-Book for Franklin Township, No. \_\_\_\_\_

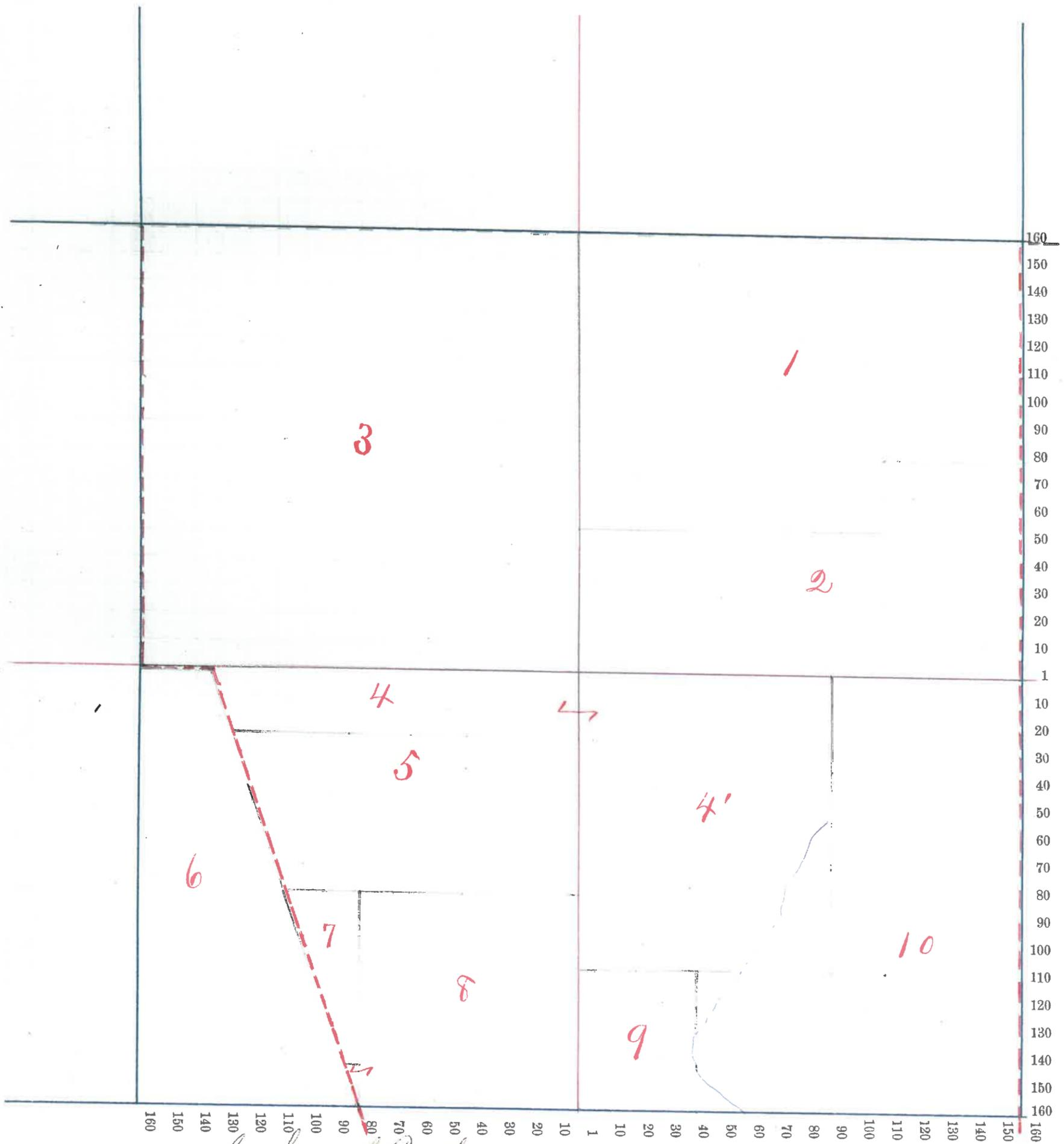
NAMES OF OWNERS	Number on Plat	DESCRIPTION	Section	Township	Range	Acres	Hundredths	Value of Land,	Value of Improve-	Value of Lands and
								ments,	Improvements	
Mullen Albert	1	PT NE <sup>4</sup>	21	19	3	99	34	3655	550	4205
Mullen A H.	2	PT S <sup>2</sup> NE <sup>4</sup>	"	"	"	60		2230	300	2530
McKuniel Henry	3	NW <sup>4</sup>	"	"	"	160		5240	600	5840
Biddle Lawson & Jennie Do	4 4'	PT N <sup>2</sup> SW <sup>4</sup> SE <sup>4</sup>	"	"	"	20 60		575 1680	450	1025 1680
Macy Deborah & A	5	" N <sup>2</sup> SW <sup>4</sup>	"	"	"	40		1160	300	1460
Youngs A. A.	6	" W <sup>2</sup> SW <sup>4</sup>	"	"	"	47	50	1285	200	1585
Pickering Moses E.	7	" E <sup>2</sup> SW <sup>4</sup> SW <sup>4</sup>	"	"	"	8		240		240
Pickering Rose M.	8	PT S <sup>2</sup> SW <sup>4</sup>	"	"	"	40	50	1340	160	1500
Virts R. H.	9	" SW <sup>4</sup> SE <sup>4</sup>	"	"	"	14		480		480
Trimble John H.	10	" SE <sup>4</sup>	"	"	"	86	33	2340	500	2840

Section No. 21.

Congressional Township, No. 19 R. 3.

SCALE:—Forty rods to an inch, or ten rods to a space, Congress Land, which is one mile square for a Section.

Number of acres in this Section, according to the UNITED STATES SURVEY, 639.67



Co. Gravel Road ———  
Dirt - - - - -  
42

# Montgomery County, Indiana, 1903.

Assessor's Plat-Book for Franklin Township, No. \_\_\_\_\_

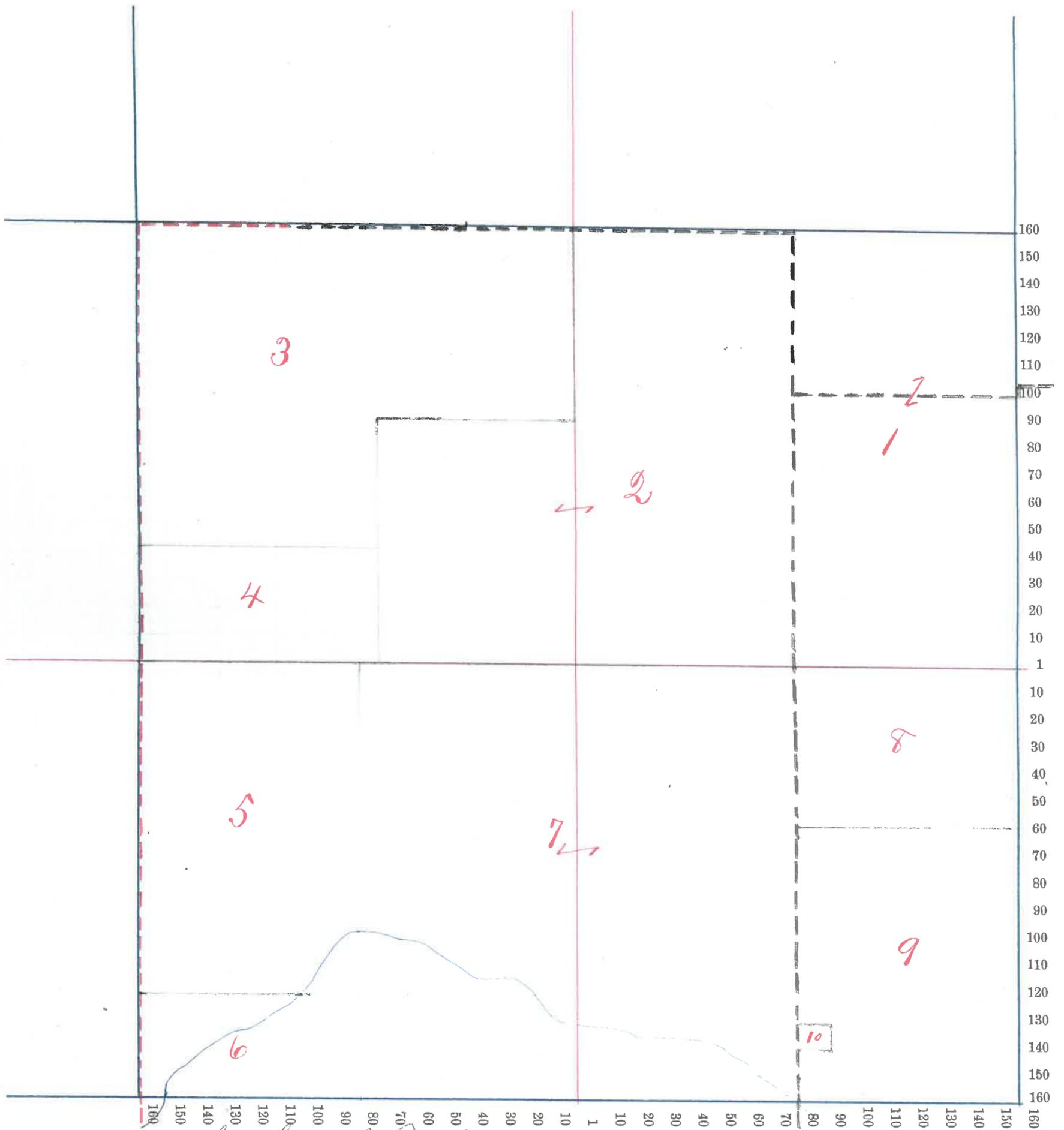
NAMES OF OWNERS	Number on Plat	DESCRIPTION	Section	Township	Range	Acres	Hundredths	Value of Land,	Value of Improve-ments,	Value of Lands and Improvements
Knittle John C.	1	E <sup>2</sup> NE4	22	19	3	80		2760	700	3460
Stewart John C.	2	Pt N <sup>2</sup>	"	"	"	120		4140	725	4865
Mount W. B.	3	Pt N <sup>1</sup> 4	"	"	"	96		3600	550	4150
Mount Annie	4	Pt N <sup>1</sup> 2 N <sup>1</sup> 4	"	"	"	24		900		900
Stewart A. M. <sup>and</sup> Ada	5	Pt Pt <sup>2</sup> S <sup>1</sup> 4	"	"	"	60		2120	275	2395
Stewart J. H.	6	Pt Pt <sup>2</sup> S <sup>1</sup> 4	"	"	"	20		710		710
Lynch W. B.	7	E <sup>2</sup> S <sup>1</sup> 4	"	"	"	80	}	5160	1000	6160
Do.	7'	Pt <sup>2</sup> SE4	"	"	"	80				
Hinshaw Orlando	8	Pt E <sup>2</sup> SE4	"	"	"	28 64		785	75	860
Mount James C.	9	" E <sup>2</sup> SE4	"	"	"	51 20		1880		1880
Old Salem Cemetery	10									

Section No. 22.

Congressional Township, No. 19 R. 3.

SCALE:—Forty rods to an inch, or ten rods to a space, Congress Land, which is one mile square for a Section.

Number of acres in this Section, according to the UNITED STATES SURVEY, 639.84



Co. Gravel Road.  
Twp. "Dist "

44

# Montgomery County, Indiana, 1903.

Assessor's Plat-Book for Franklin Township, No. \_\_\_\_\_

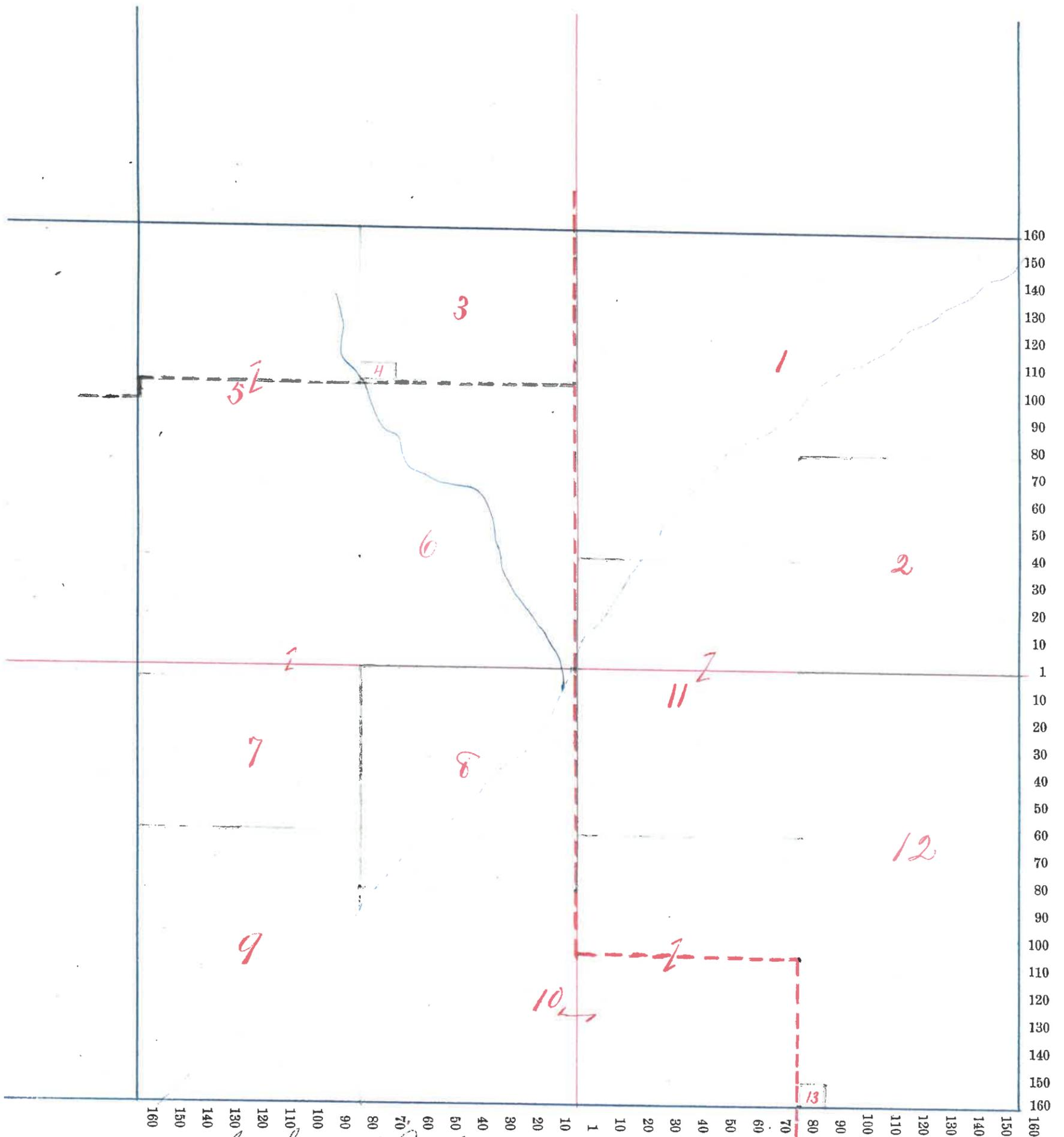
NAMES OF OWNERS	Number on Plat	DESCRIPTION	Section	Township	Range	Acres	Hundredths	Value of Land,	Value of Improve-ments,	Value of Lands and Improvements
Tribbett Albert E.	1	Plt C <sup>2</sup>	23	19	3	100		3700	800	4500
Stedham S. P.	2	SE4 NE4	"	"	"	40		1100		1100
Butler Effie S.	3	Plt NE4 NW4	"	"	"	22	50	790		790
Butler S. R.	4	" " NW4	"	"	"	50		20	160	180
Knittle John C.	5	Plt NW2 NW4	"	"	"	60		2140		2140
Shiller Wm L.	6	Plt NW2	"	"	"	79		2600	475	3075
Hinshaw Orlando	7	Plt NW4 SW4	"	"	"	26	17	780		780
Tracy Helen	8	NE4 SW4	"	"	"	40		1380		1380
Mount James A.	9	Plt SW4	"	"	"	52		1875		1875
Miller Samuel T.	10	Plt S <sup>2</sup>	"	"	"	90		2750	300	3050
Stedham Arch F.	11	Plt C <sup>2</sup>	"	"	"	49	25	1745	425	2170
Henderson A. J.	12	C <sup>2</sup> SE4	"	"	"	79	50	2920	600	3520
No 3 School	13									

Section No. 23.

Congressional Township, No. 19 R. 3.

SCALE:—Forty rods to an inch, or ten rods to a space, Congress Land, which is one mile square for a Section.

Number of acres in this Section, according to the UNITED STATES SURVEY, 639.92



*to Gravel Road*  
*Sp. " " "*  
*Dirt " "*  
46

Montgomery County, Indiana, 1908.

Assessor's Plat-Book for Franklin

Township, No. \_\_\_\_\_

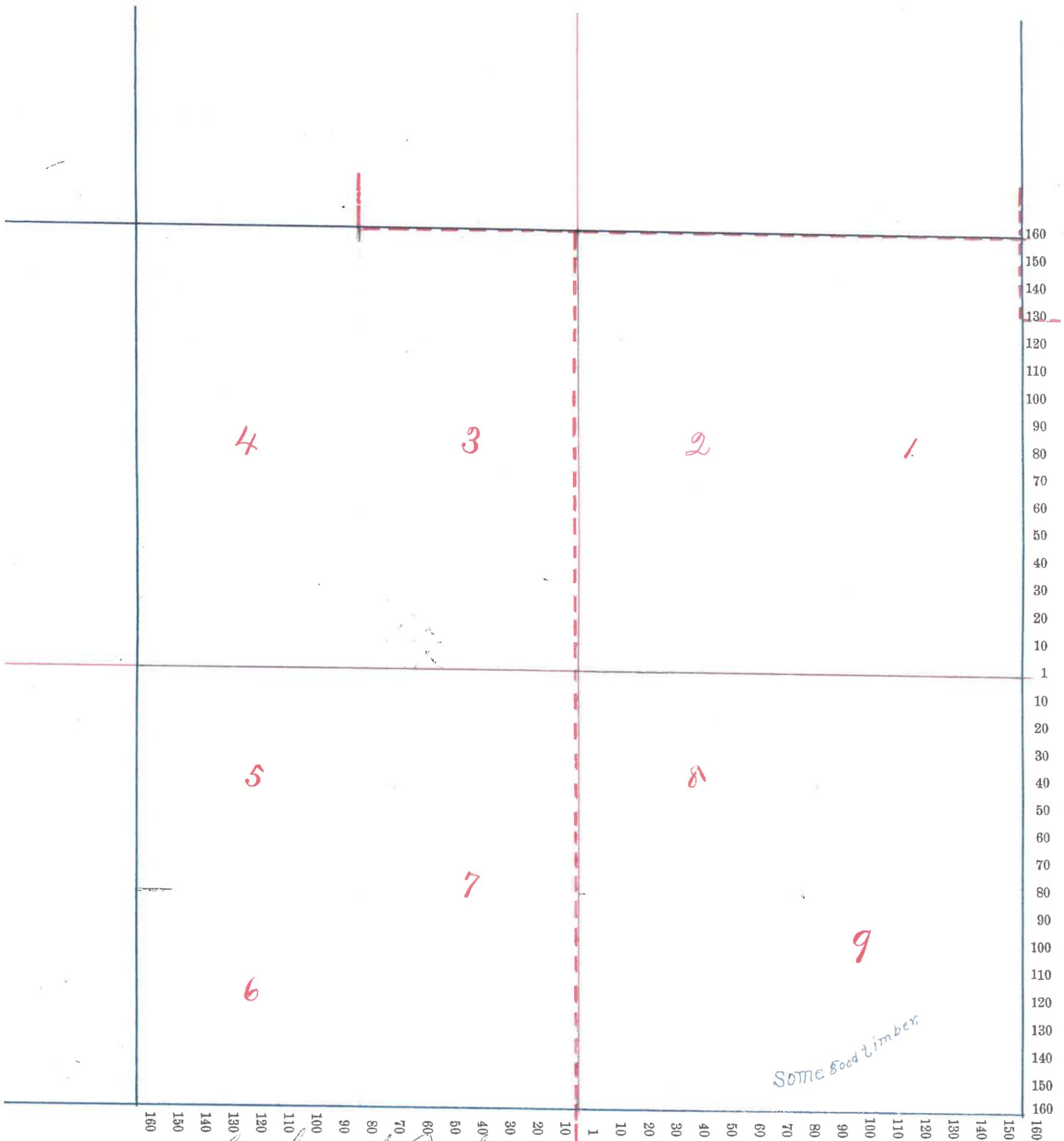
NAMES OF OWNERS	Number on Plat	DESCRIPTION	Section	Township	Range	Acres	Hundredths	Value of Land,	Value of Improve-ments,	Value of Lands and Improvements
LaFollette Thos. W. Jr.	1	E <sup>2</sup>	NE4	24	19	3	80	2620	500	3120
Ford Phibe E.	2	W <sup>2</sup>	NE4	"	"	"	80	2830	350	3180
Booker Luther	3	E <sup>2</sup>	NW4	"	"	"	80	2820	1600	4420
Dick Alfred	4	W <sup>2</sup>	NW4	"	"	"	80	2560	550	3110
Henderson A. J.	5	NW4	SW4	"	"	"	40	1280		1280
Jewell Geo. W. & Coram.	6	SW4	SW4	"	"	"	40	1160		1160
Bundy Eli	7	E <sup>2</sup>	SW4	"	"	"	80	2950	375	3225
Conr W <sup>2</sup>	8	NW4	SE4	"	"	"	40	1150	10	1160
Garner Thomas	9	SE	SE4	"	"	"	120	4175	700	4875

Section No. 24.

Congressional Township, No. 19 R. 3.

SCALE:—Forty rods to an inch, or ten rods to a space, Congress Land, which is one mile square for a Section.

Number of acres in this Section, according to the UNITED STATES SURVEY, 640.



*Co. Gravel Road.*

*Dirt*

*48*

*Some Good Timber*

# Montgomery County, Indiana, 1903.

Assessor's Plat-Book for Franklin Township, No. \_\_\_\_\_

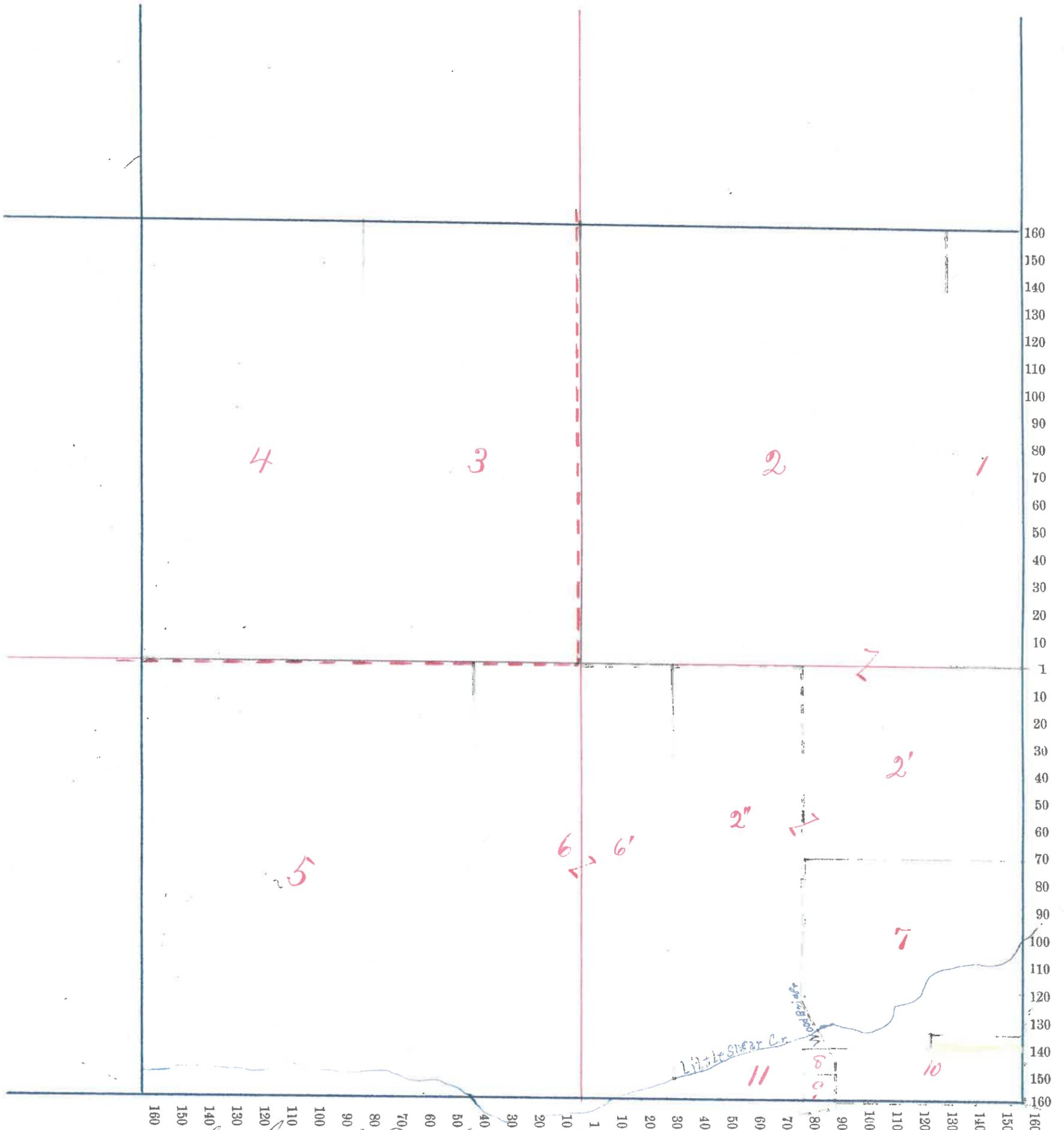
NAMES OF OWNERS	Number on Plat	DESCRIPTION	Section	Township	Range	Acres	Hundredths	Value of Land,	Value of Improve-ments,	Value of Lands and Improvements
✓ LaFollette Jos. A.	1	Plt E <sup>2</sup> E <sup>2</sup> NE4	25	19	3	27		725	450	1175
✓ Bowers Silas S.	2	Plt NE4	"	"	"	133		4500	700	5200
No.	2'	Plt E <sup>2</sup> SE4	"	"	"	35		1370		1370
No.	2"	" W <sup>2</sup> SE4	"	"	"	42		1630		1630
✓ Jewell George W.	3	E <sup>2</sup> NW4	"	"	"	80		2880	1150	4030
✓ Knox Sam <sup>r</sup> & Sarah	4	W <sup>2</sup> NW4	"	"	"	80		2930	550	3480
✓ McCallister D. V.	5	Plt SW4	"	"	"	120		4460	400	4860
✓ Smalley Elias M.	6	E <sup>2</sup> E <sup>2</sup> SW4	"	"	"	40				
No.	6'	Plt W <sup>2</sup> W <sup>2</sup> SE4	"	"	"	33		2880	700	3580
✓ McCallister M. S.	7	Plt E <sup>2</sup> SE4	"	"	"	36	37	1280		1280
✓ Shannondale Tel. Co.	8	Plt SE4	"	"	"		96	40	160	200
No 4 School	9									
Shannondale	10	Plt E <sup>2</sup> SE4	"	"	"					
✓ Riggins Jessie	11	Plt W <sup>2</sup> SE4	"	"	"	2		80		80

Section No. 25.

Congressional Township, No. 19 R. 3.

SCALE:—Forty rods to an inch, or ten rods to a space, Congress Land, which is one mile square for a Section.

Number of acres in this Section, according to the UNITED STATES SURVEY, 629.33



Co. Gravel Road  
Sp. " " " "



# Montgomery County, Indiana, 1903.

Assessor's Plat-Book for Franklin Township, No. \_\_\_\_\_

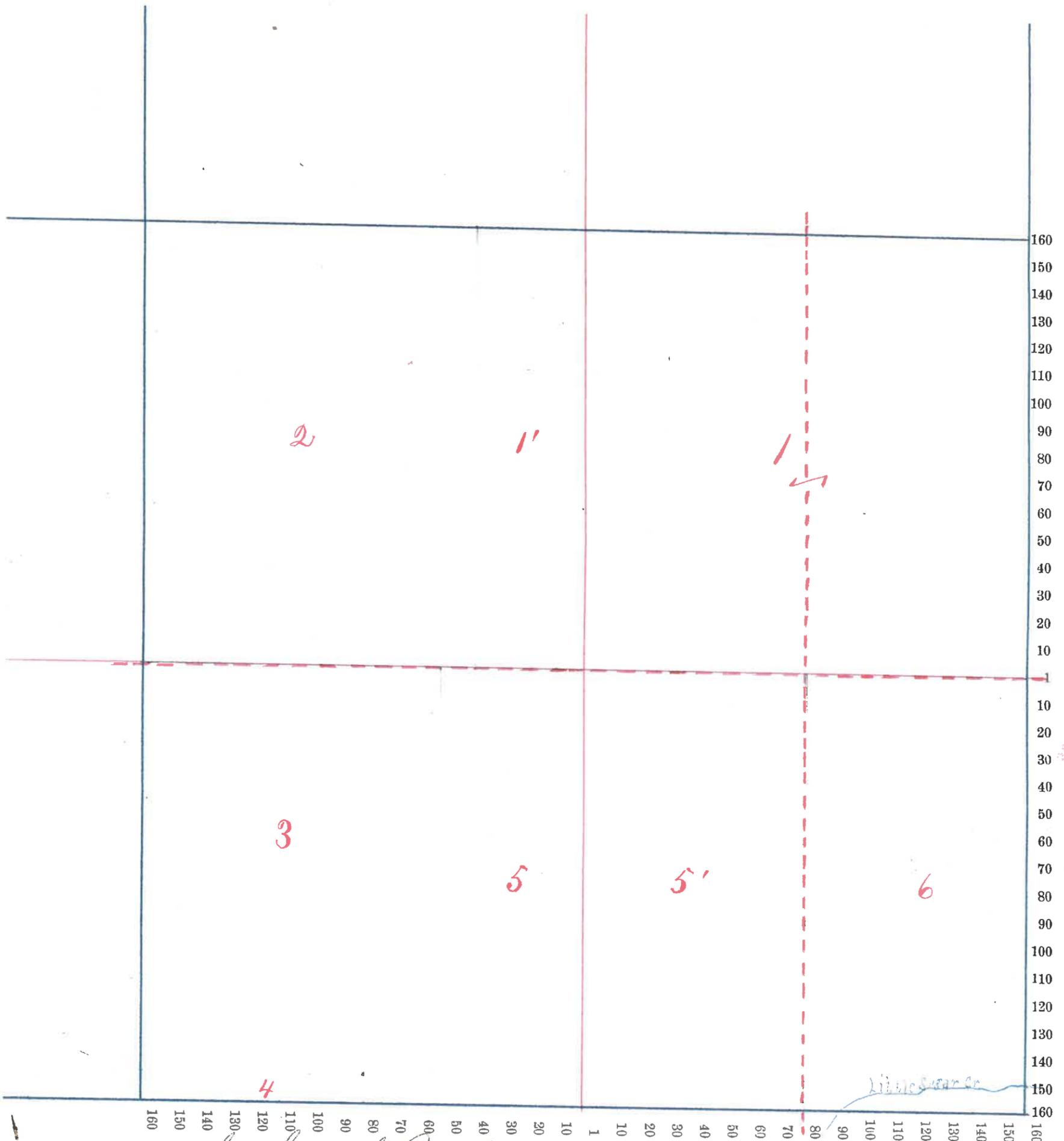
NAMES OF OWNERS	Number on Plat	DESCRIPTION	Section	Township	Range	Acres	Hundredths	Value of Land,	Value of Improve-ments,	Value of Lands and Improvements
✓ Mount W. H. St. Do.	1	NE4	26	19	3	160		5700	1000	8070
	1'	Pt. E <sup>2</sup> NW4	"	"	"	40		1370		
✓ Mount James A.	2	Pt. NW4	"	"	"	120		4160		4160
✓ LaFollette Jas. C. M. & Co.	3	Pt. SW4	"	"	"	101		3300		3300
✓ Shaver Harvil	4	Pt. SW4	"	"	"	5	50	180		180
✓ Clouser Martha Do.	5	W <sup>2</sup> SE4	"	"	"	80		2600	450	3050
	5'	Pt. E <sup>2</sup> SW4	"	"	"	53	50	1665		1665
✓ McCallister D. V.	6	E <sup>2</sup> SE4	"	"	"	80		2830	100	2930

Section No. 26.

Congressional Township, No. 19 R. 3.

SCALE:—Forty rods to an inch, or ten rods to a space, Congress Land, which is one mile square for a Section.

Number of acres in this Section, according to the UNITED STATES SURVEY, 640



Go Gravel Road

Dirt

Lime Sugar Co

52

# Montgomery County, Indiana, 1903.

Assessor's Plat-Book for Franklin Township, No. \_\_\_\_\_

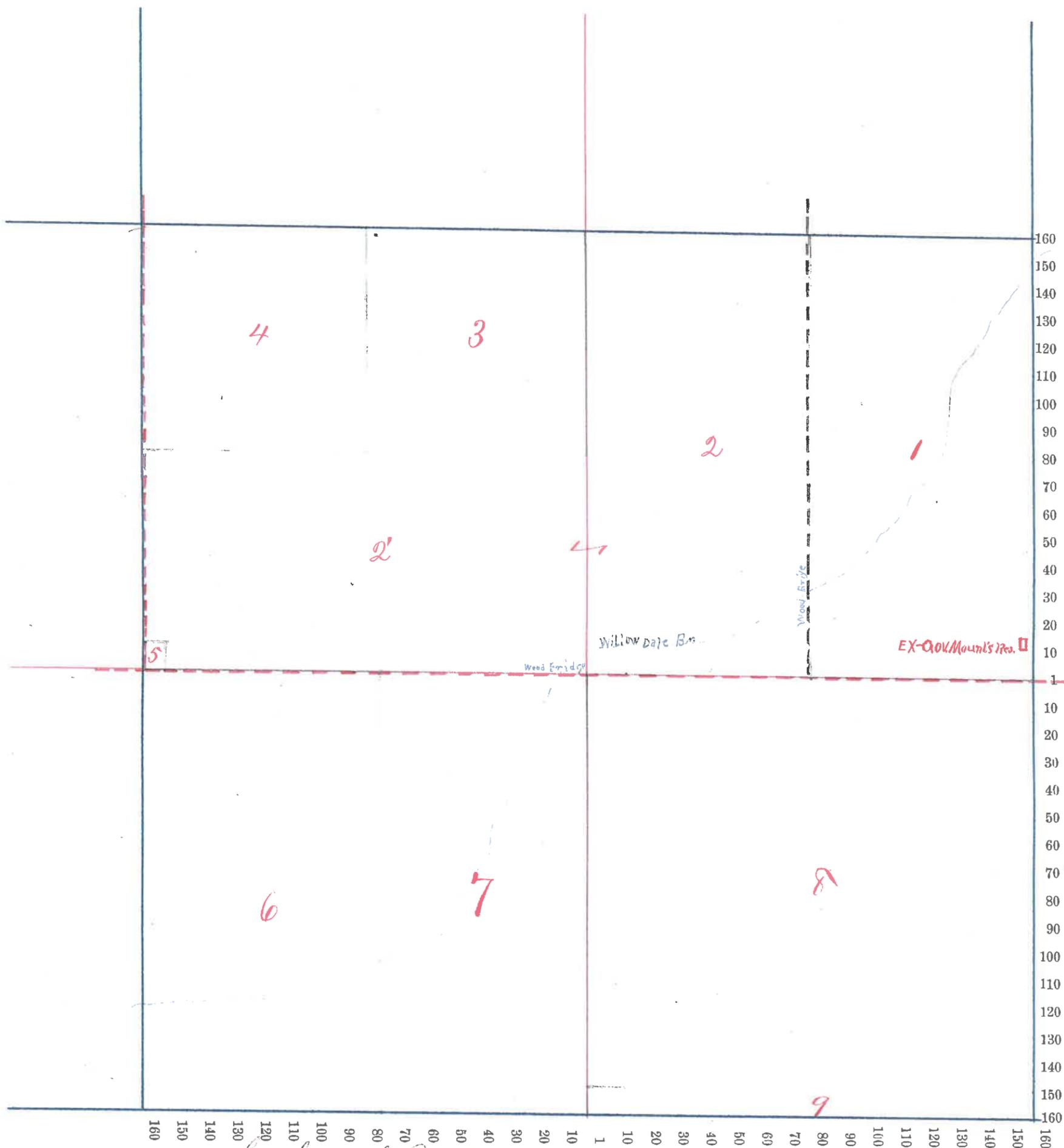
NAMES OF OWNERS	Number on Plat	DESCRIPTION	Section	Township	Range	Acres	Hundredths	Value of Land,	Value of Improve-ments,	Value of Lands and Improvements
Mount Jas. A.	1	E <sup>2</sup> NE4	27	19	3	80		2960	3000	5960
Shaver Joseph Do.	2	W <sup>2</sup> NE4	"	"	"	80		2840		2840
	2'	S <sup>2</sup> NW4	"	"	"	80		2840	100	2940
Lynch W. B.	3	NE4 NW4	"	"	"	40		1400		1400
Stewart James H.	4	NW4 NW4	"	"	"	40		1380	40	1420
Flat Creek School	5									
Butler Hallie C.	6	Pt S <sup>1</sup> NW4	"	"	"	83		3150	200	3350
Mount Harry	7	Pt E <sup>2</sup> S <sup>1</sup> NW4	"	"	"	75		2500		2500
LaFollette Jas. O. & M. C.	8	Pt SE4	"	"	"	149		5300	875	6175
Shaver Daniel	9	Pt S <sup>2</sup> SE4	"	"	"	11		400		400

Section No. 27.

Congressional Township, No. 19 R. 3.

SCALE:—Forty rods to an inch, or ten rods to a space, Congress Land, which is one mile square for a Section.

Number of acres in this Section, according to the UNITED STATES SURVEY, 639.50



Co. Gravel Road

Dirt

54

# Montgomery County, Indiana, 1903.

Assessor's Plat-Book for Franklin Township, No. \_\_\_\_\_

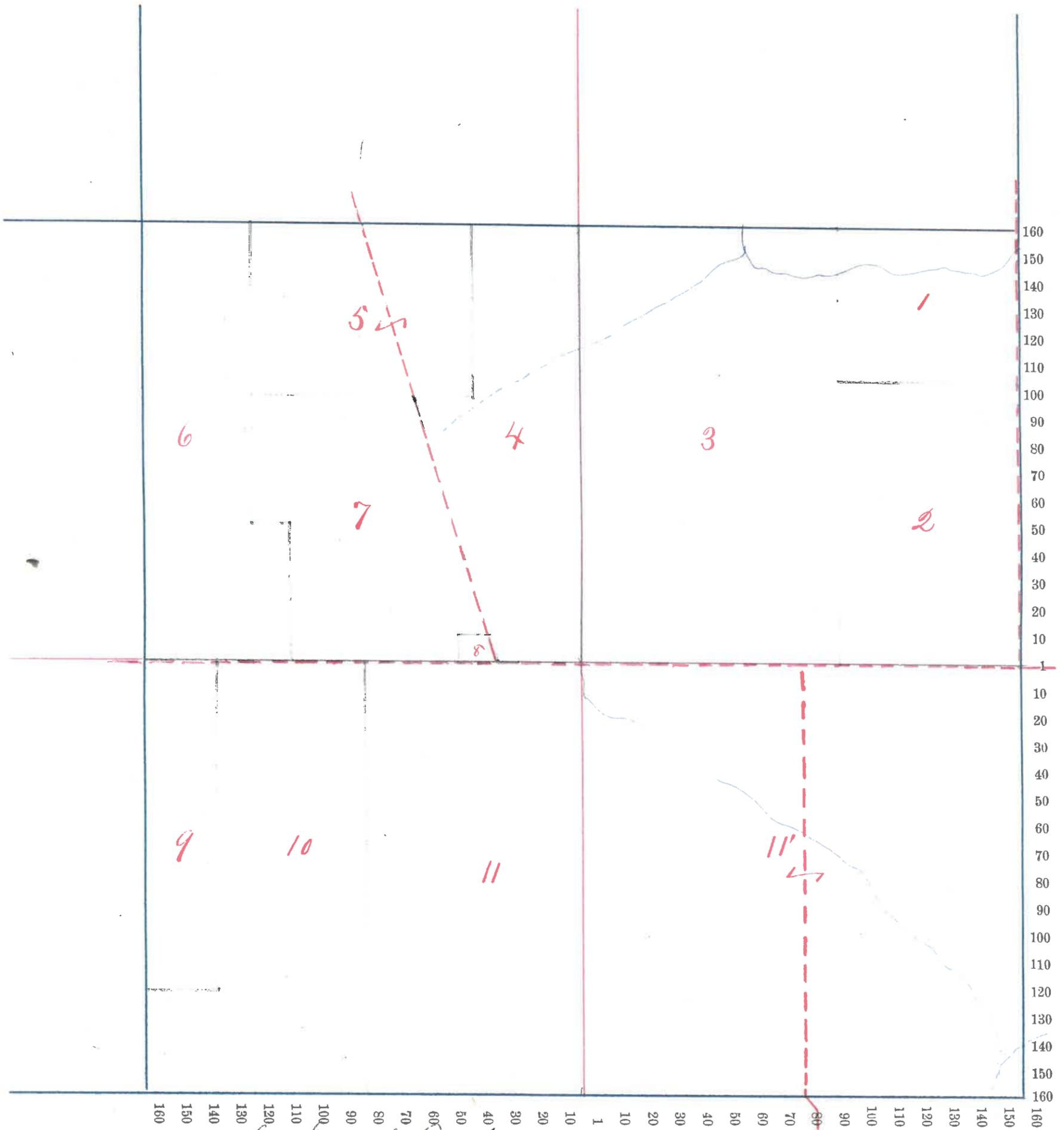
NAMES OF OWNERS	Number on Plat	DESCRIPTION	Section	Township	Range	Acres	Hundredths	Value of Land,	Value of Improve-ments,	Value of Lands and Improvements
Rhoades Chris	1	Pt E <sup>2</sup> NE4	28	19	3	22		700		700
Moore Jesse G.	2	Pt E <sup>2</sup> NE4	"	"	"	43		1340	25	1365
Virts Richard H.	3	Pt NE4	"	"	"	95		3400	800	4200
Pickering Rose M.	4	Pt E <sup>2</sup> NW4	"	"	"	40		1300	50	1350
Dickson Josiah H.	5	Pt N <sup>2</sup> NW4	"	"	"	34		1110	500	1610
Peebles W. H.	6	Pt W <sup>2</sup> NW4	"	"	"	44		1445		1445
Whaler Jos. E.	7	Pt S <sup>2</sup> NW4	"	"	"	41		1375	65	1440
Engle Sarah	8	Pt S <sup>2</sup> NW4	"	"	"	1		40	10	50
Johnson Edna	9	Pt W <sup>2</sup> SW4	"	"	"	20	25	650		650
Johnson Henry S.	10	Pt W <sup>2</sup> SW4	"	"	"	59	75	1800	50	1850
Thomas Henry H.	11	E <sup>2</sup> SW4	"	"	"	80		2860		2860
Do.	11'	SE4	"	"	"	160		5270	650	5870

Section No. 28.

Congressional Township, No. 19 R. 63.

SCALE:—Forty rods to an inch, or ten rods to a space, Congress Land, which is one mile square for a Section.

Number of acres in this Section, according to the UNITED STATES SURVEY, 640.



Gravel Road  
Dirt



Montgomery County, Indiana, 1903.

Assessor's Plat-Book for Franklin Township, No. \_\_\_\_\_

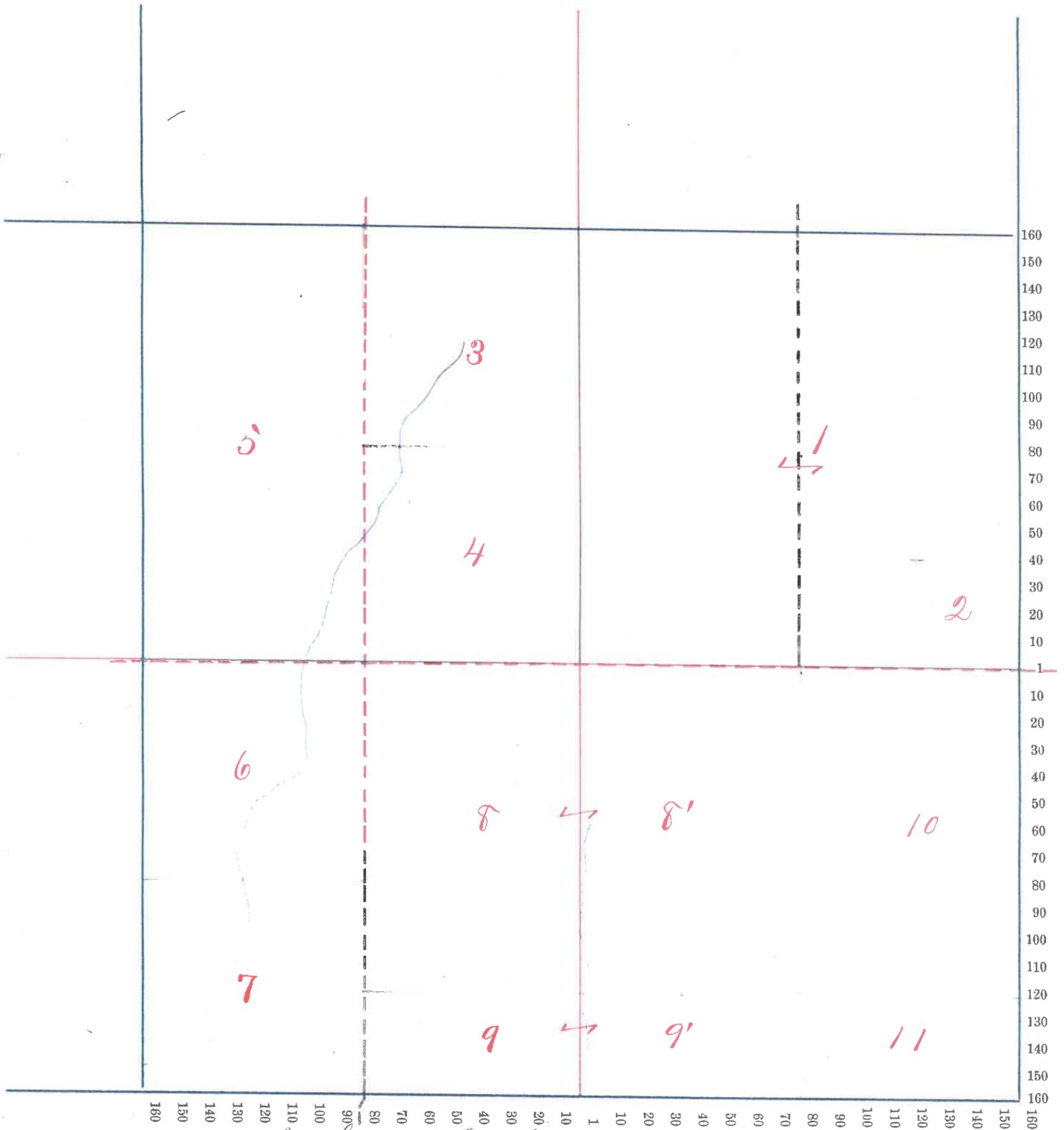
NAMES OF OWNERS	Number on Plat	DESCRIPTION	Section	Township	Range	Acres	Hundredths	Value of Land,	Value of Improve-ments,	Value of Lands and Improvements
Peebles Atwill A.	1	Plt NE4	29	19	3	150		5375	200	5575
Peebles Walter A.	2	Plt E <sup>2</sup> NE4	"	"	"	10		365	460	825
Saidla Ethel B	3	NE4 NW4	"	"	"	40		1400	140	1400
Campbell Anna	4	SE4 NW4	"	"	"	40		1300	275	1575
Peebles R. W.	5	W <sup>2</sup> NW4	"	"	"	80		2820	800	3620
Saidla John C. & Ethel B.	6	NW4 SW4	"	"	"	40		1380	140	1520
Bingford Joseph	7	SW4 SW4	"	"	"	40		1420		1420
Wall Amy C.	8	Plt E <sup>2</sup> SW4	"	"	"	60		2100		2100
No.	8'	W <sup>2</sup> SE4	"	"	"	60		1960	150	2110
Hutchings Martha	9	Plt E <sup>2</sup> SW4	"	"	"	20		660		660
No.	9'	W <sup>2</sup> SE4	"	"	"	20		720		720
Johnson Edna	10	Plt E <sup>2</sup> SE4	"	"	"	60		1960	460	2420
Johnson Henry S.	11	Plt E <sup>2</sup> SE4	"	"	"	20		670		670

Section No. 29.

Congressional Township, No. 19 R. 3.

SCALE:—Forty rods to an inch, or ten rods to a space, Congress Land, which is one mile square for a Section.

Number of acres in this Section, according to the UNITED STATES SURVEY, 640.



Co. Gravel Road.  
Sp. Dist "

58

Montgomery County, Indiana, 1903.

Assessor's Plat-Book for Franklin Township, No. \_\_\_\_\_

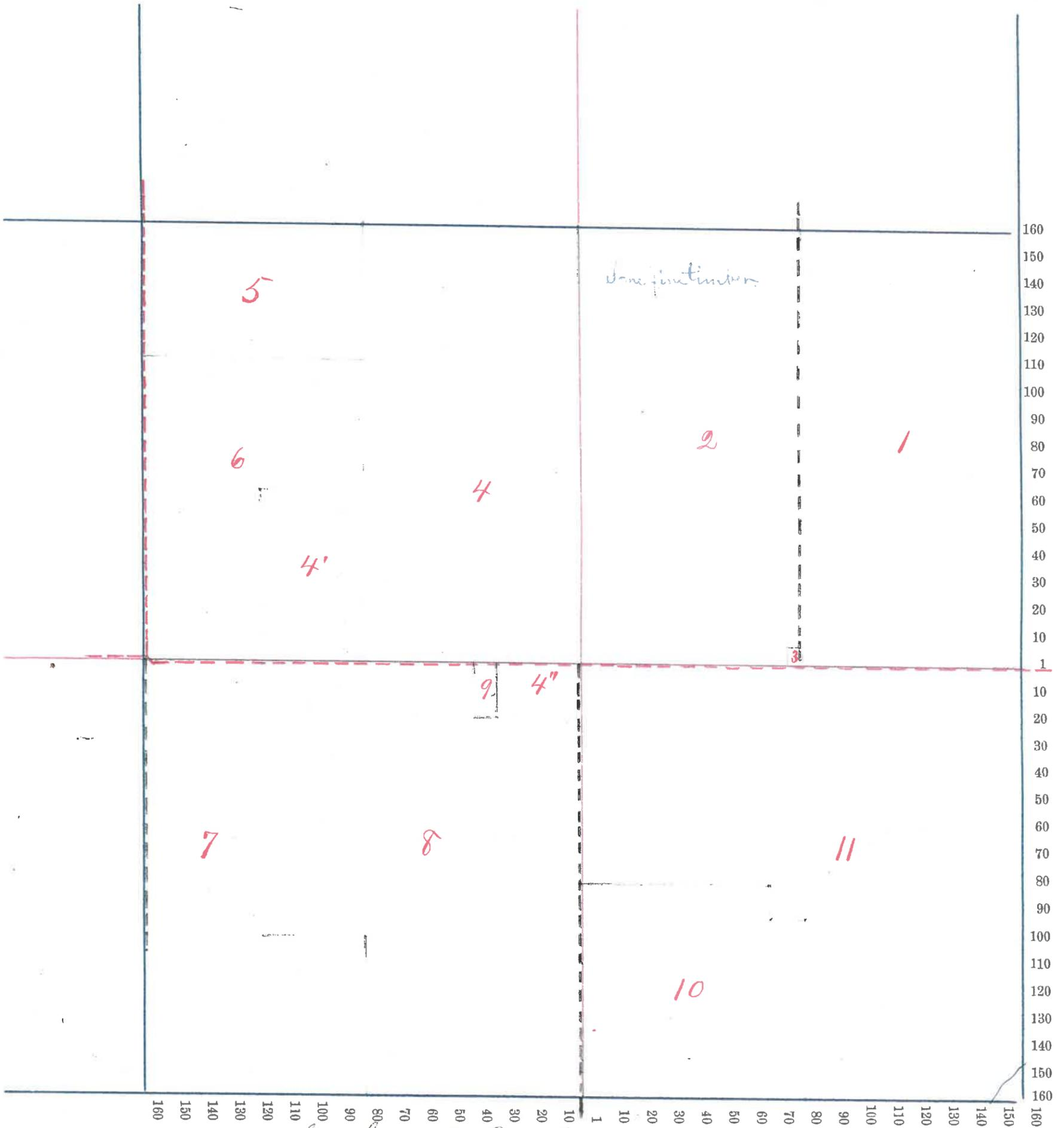
NAMES OF OWNERS	Number on Plat	DESCRIPTION	Section	Township	Range	Acres	Hundredths	Value of Land,	Value of Improve-ments,	Value of Lands and Improvements
✓ Pebles R. W.	1	E <sup>2</sup> NE4	30	19	3	80		2780		2780
✓ Butler Pleasant	2	W <sup>2</sup> NE4	"	"	"	79	70	3000		3000
No 11 School	3									
✓ Butler Chas. E.	4	E <sup>2</sup> NW4	"	"	"	79	63			
Do.	4 <sup>1</sup> / <sub>4</sub>	Pt W <sup>2</sup>	"	"	"	19		3700	1025	4725
✓ Foust Sarah J.	5	Pt N <sup>2</sup> NW4	"	"	"	25		850		850
✓ Prigg Francis	6	Pt W <sup>2</sup> NW4	"	"	"	42	50	1425	200	1625
✓ Butler C. E. & H. L.	7	Pt W <sup>2</sup> SW4	"	"	"	53	35	1975	200	2175
✓ Butler Muhlou	8	Pt SW4	"	"	"	105		3940	350	4290
Friends' Church	9									
✓ Butler Samuel	10	Pt W <sup>2</sup> SE4	"	"	"	39		1280	50	1360
✓ Binford Joseph	11	Pt SE4	"	"	"	121		4570	100	4670

Section No. 30.

Congressional Township, No. 19 R. 3.

SCALE:—Forty rods to an inch, or ten rods to a space, Congress Land, which is one mile square for a Section.

Number of acres in this Section, according to the UNITED STATES SURVEY, 644.18



Co. Gravel Road.  
Sp. "Dirt" "  
60

# Montgomery County, Indiana, 1903.

Assessor's Plat-Book for Franklin Township, No. \_\_\_\_\_

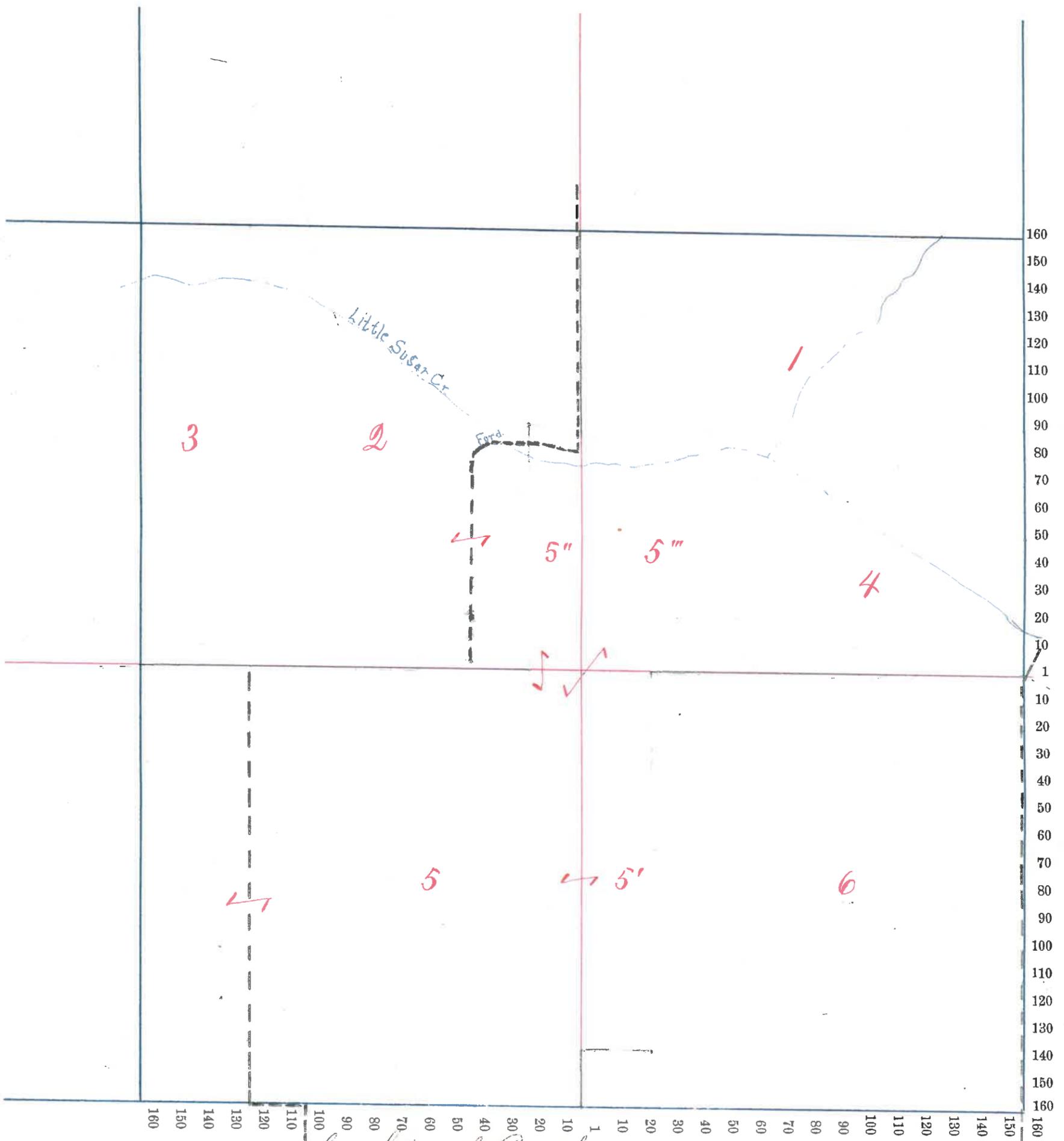
NAMES OF OWNERS	Number on Plat	DESCRIPTION	Section	Township	Range	Acres	Hundredths	Value of Land,	Value of Impr. ve-ments,	Value of Lands and Improvements
Butler Samuel	1	Pt N <sup>2</sup>	31	19	3	110		3300	50	3350
Brothers J. S. & M. M.	2	Pt N <sup>W</sup> 4	"	"	"	108		3900	250	4150
Sellers M. H.	3	Pt W <sup>2</sup> N <sup>W</sup> 4	"	"	"	40			1575	1575
Baker W. S.	4	Pt S <sup>2</sup> NE4	"	"	"	30		725	400	1125
Lee Richard H.	5	S <sup>W</sup> 4	"	"	"	160		5900	450	
Do.	5	Pt W <sup>2</sup> W <sup>2</sup> SE4	"	"	"	20		680		
Do.	5	" E <sup>2</sup> E <sup>2</sup> N <sup>W</sup> 4	"	"	"	12		440		
Do.	5	" W <sup>2</sup> NE4	"	"	"	29		1000		8470
Blomvor Mary	6	Pt SE4	"	"	"	140		4430	230	4660

Section No. 31

Congressional Township, No. 19 R. 3.

SCALE:—Forty rods to an inch, or ten rods to a space, Congress Land, which is one mile square for a Section.

Number of acres in this Section, according to the UNITED STATES SURVEY, 649.



Co. Gravel Road.

Dirt

62

# Montgomery County, Indiana, 1903.

Assessor's Plat-Book for Franklin Township, No. \_\_\_\_\_

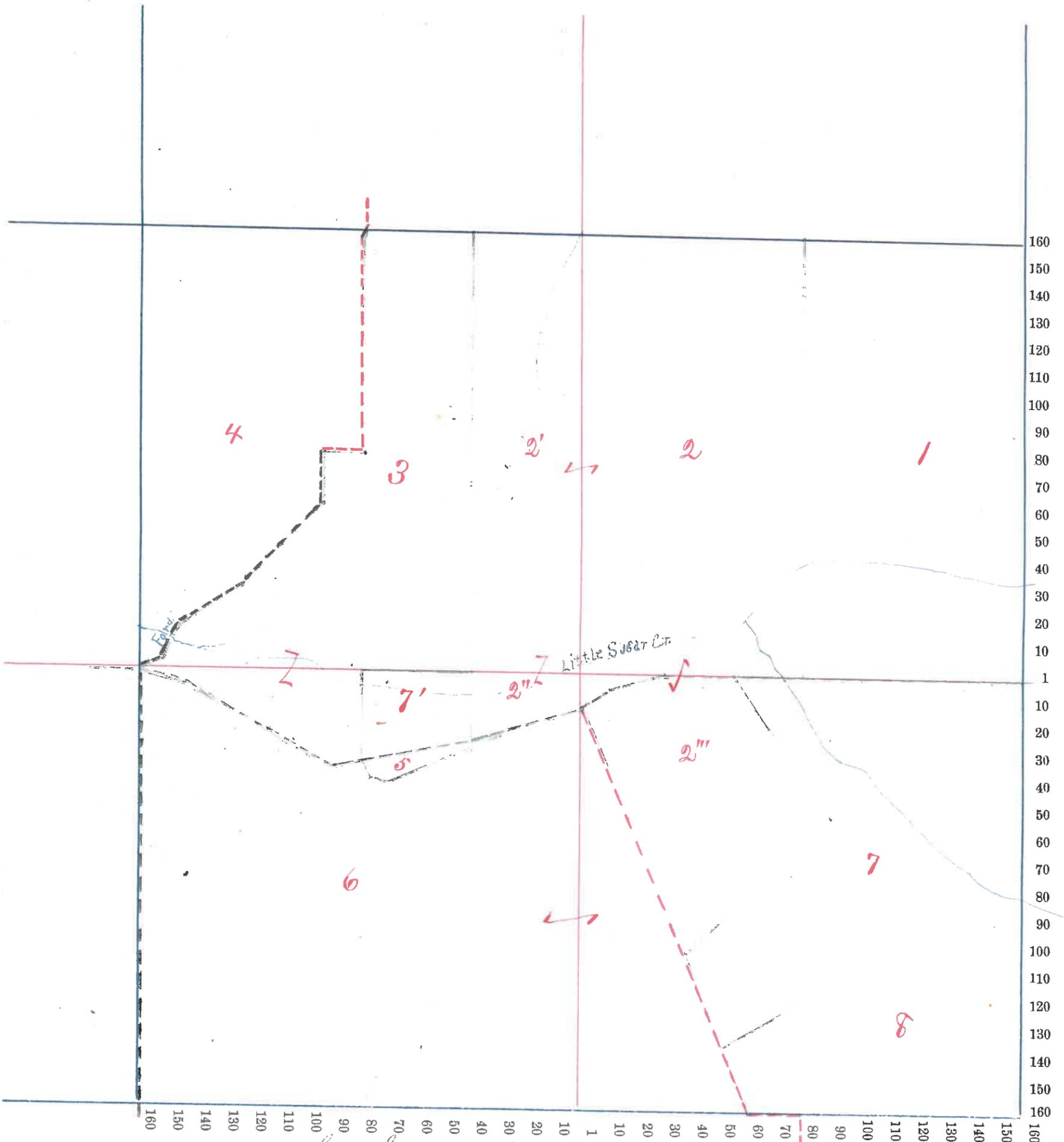
NAMES OF OWNERS	Number on Plat	DESCRIPTION	Section	Township	Range	Acres	Hundredths	Value of Land,	Value of Improve-ments,	Value of Lands and Improvements
Beck Wm J.	1	E <sup>2</sup> NE 4	32	19	3	80		2140	200	2340
Hutchings Martha	2	W <sup>2</sup> NE 4	"	"	"	80		2240	550	2790
Do	2'	E <sup>2</sup> E <sup>2</sup> NW 4	"	"	"	40		1360		1360
Do.	2"	PT NE <sup>2</sup> SW 4	"	"	"	130		40		40
Do.	2'''	" SE 4	"	"	"	40		1600		1600
Martin Minor J.	3	PT W <sup>2</sup>	"	"	"	6250		1860	200	2060
Binford Joseph.	4	PT W <sup>2</sup> NW 4	"	"	"	5750		2050		2050
Fulwider David E.	5	PT NE 4 SW 4	"	"	"	85		50	25	75
Crawford Chas C. & Co.	6	PT S <sup>2</sup>	"	"	"	160		6280	550	6830
Trout Sherman	7	PT SE 4	"	"	"	8742		3500	2150	5650
Do.	7'	" NE 4 S. 1/4	"	"	"	479		50		50
Trout Hannibal	8	" SE 4	"	"	"	3507		1380		1380

Section No. 32

Congressional Township, No. 19 R. 3.

SCALE:—Forty rods to an inch, or ten rods to a space, Congress Land, which is one mile square for a Section.

Number of acres in this Section, according to the UNITED STATES SURVEY, 644.64



to Gravel Road.  
Tp.

"Dirt"  
64



# Montgomery County, Indiana, 1903.

Assessor's Plat-Book for Franklin Township, No. \_\_\_\_\_

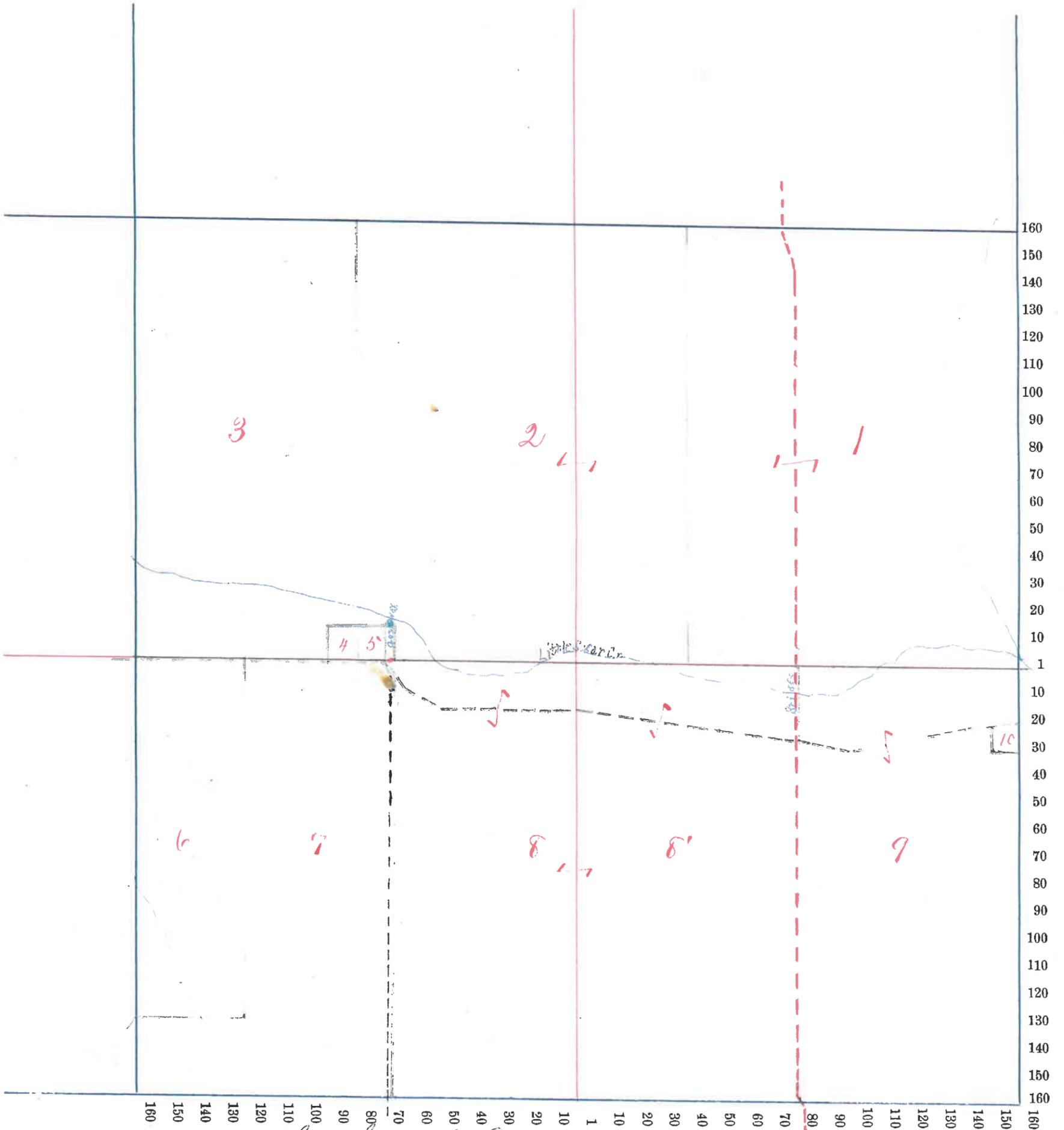
NAMES OF OWNERS	Number on Plat	DESCRIPTION	Section	Township	Range	Acres	Hundredths	Value of Land,	Value of Improve-ments,	Value of Lands and Improvements
Kimler W. G. and Phoebe Moore	1	Pl- NE 4	33	19	3	120	25	3350	400	3750
Olmore Absalom	2	Pl- N 2	"	"	"	118	30	3000	600	3600
Kimler Eva	3	Qr <sup>2</sup> NW 4	"	"	"	79		2180		2180
No 5 School	4									
Mc. C. Church	5									
Trout Sherman	6	Pl- Qr <sup>2</sup> Qr <sup>2</sup> SW 4	"	"	"	33	50	1360	175	1535
Trout Hannibal	7	Pl- SW 4	"	"	"	56	45	2280		2280
Olmore David C.	8	Pl- E <sup>2</sup> SW 4	"	"	"	68	49	2620		2620
Do.	8'	Qr <sup>2</sup> SE 4	"	"	"	80		3150	750	3900
Long Cath <sup>rs</sup> Nancy	9	Pl- E <sup>2</sup> SE 4	"	"	"	80		2520	350	2870
Hurds' Graveyard	10									

Section No. 33.

Congressional Township, No. 19 R. 3.

SCALE:—Forty rods to an inch, or ten rods to a space, Congress Land, which is one mile square for a Section.

Number of acres in this Section, according to the UNITED STATES SURVEY, 635.99



Co. Gravel Road.

Sp

Dirt

66

Montgomery County, Indiana, 1903.

Assessor's Plat-Book for Franklin Township, No. \_\_\_\_\_

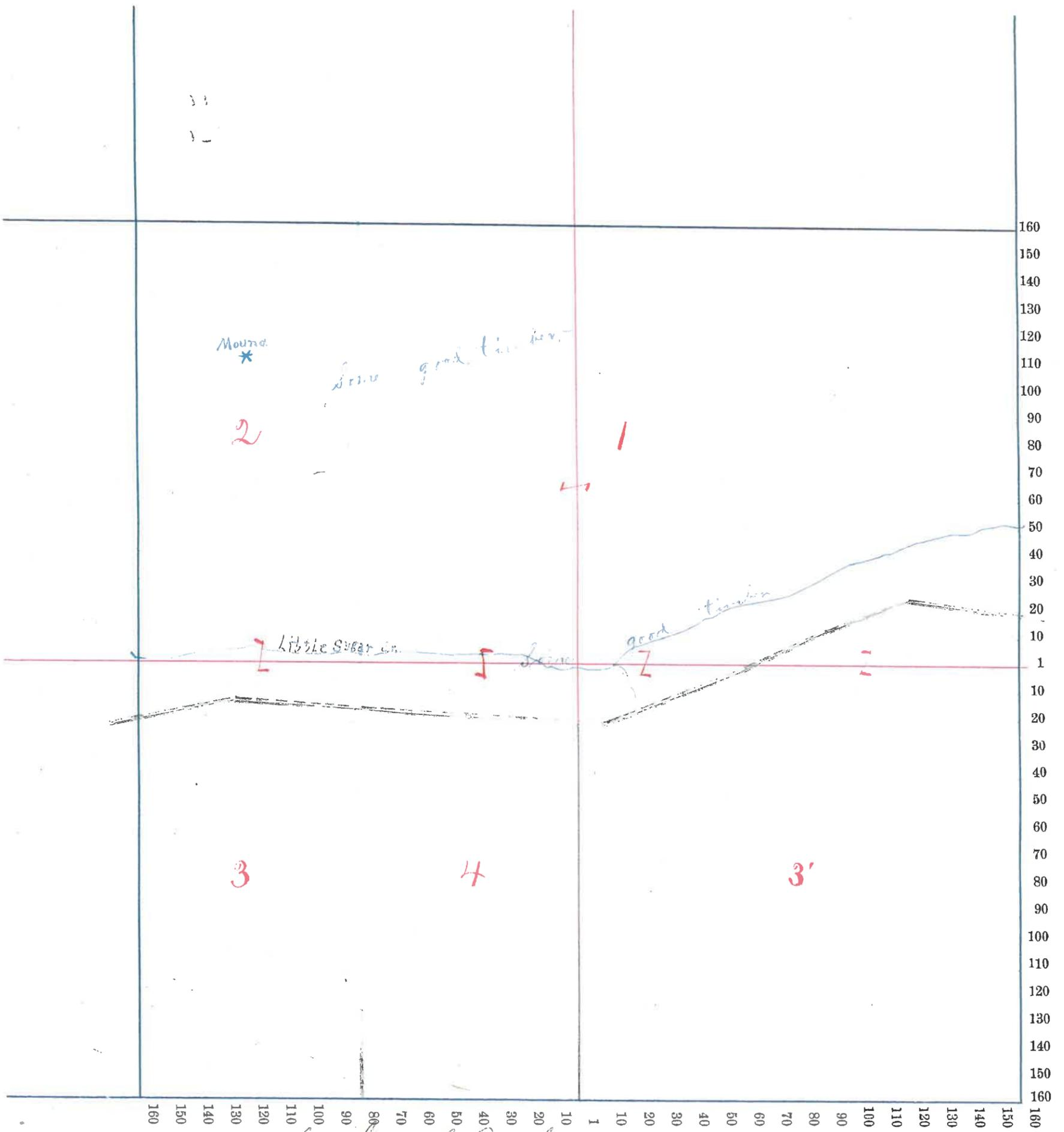
NAMES OF OWNERS	Number on Plat	DESCRIPTION	Section	Township	Range	Acres	Hundredths	Value of Land,	Value of Improve- ments,	Value of Lands and Improvements
Shaver Daniel	1	Pt	34	19	3	246	508945	1450	10395	
Caster Isaac A.	2	Pt W <sup>2</sup> N <sup>2</sup>	"	"	"	88	3060		3060	
Caster Abraham B. do.	3	Pt W <sup>2</sup> S <sup>W</sup> 4	"	"	"	72	2400	1550	3950	
	3'	Pt E <sup>2</sup>	"	"	"	164	5030	450	5480	
Cox A. F.	4	Pt E <sup>2</sup> S <sup>W</sup> 4	"	"	"	70	202260	400	2660	

Section No. 34.

Congressional Township, No. 19 R. 3.

SCALE:—Forty rods to an inch, or ten rods to a space, Congress Land, which is one mile square for a Section.

Number of acres in this Section, according to the UNITED STATES SURVEY, 640.70



Co. Gravel Road.

" Dirt " 28

377  
326  
377

89  
43  
3

Montgomery County, Indiana, 1903.

Assessor's Plat-Book for Franklin Township, No. \_\_\_\_\_

NAMES OF OWNERS	Number on Plat	DESCRIPTION	Section	Township	Range	Acres	Hundredths	Value of Land,	Value of Improve-ments,	Value of Lands and Improvements
Bowman J. W. Do	1 1'	Pt N <sup>1</sup> / <sub>2</sub> " S <sup>1</sup> / <sub>2</sub>	35/9	3	238	8125	425	8550	4815	4815
Shaver Daniel	2	Pt N <sup>1</sup> / <sub>4</sub> E <sup>1</sup> / <sub>4</sub>	"	"	73	70	2760	2760	2760	2760
McDowell Grant	3	Pt. N <sup>1</sup> / <sub>2</sub>	"	"	98	57	3200	450	3650	3650
Martin William	4	NE <sup>1</sup> / <sub>4</sub> SE <sup>1</sup> / <sub>4</sub>	"	"	110	1120	340	1460	1460	1460
Beck Wm. J.	5	Pt. SE <sup>1</sup> / <sub>4</sub>	"	"	19	13	585	585	585	585
Beck Thomas R.	6	SE <sup>1</sup> / <sub>4</sub> SE <sup>1</sup> / <sub>4</sub>	"	"	140	1200	1200	1200	1200	1200

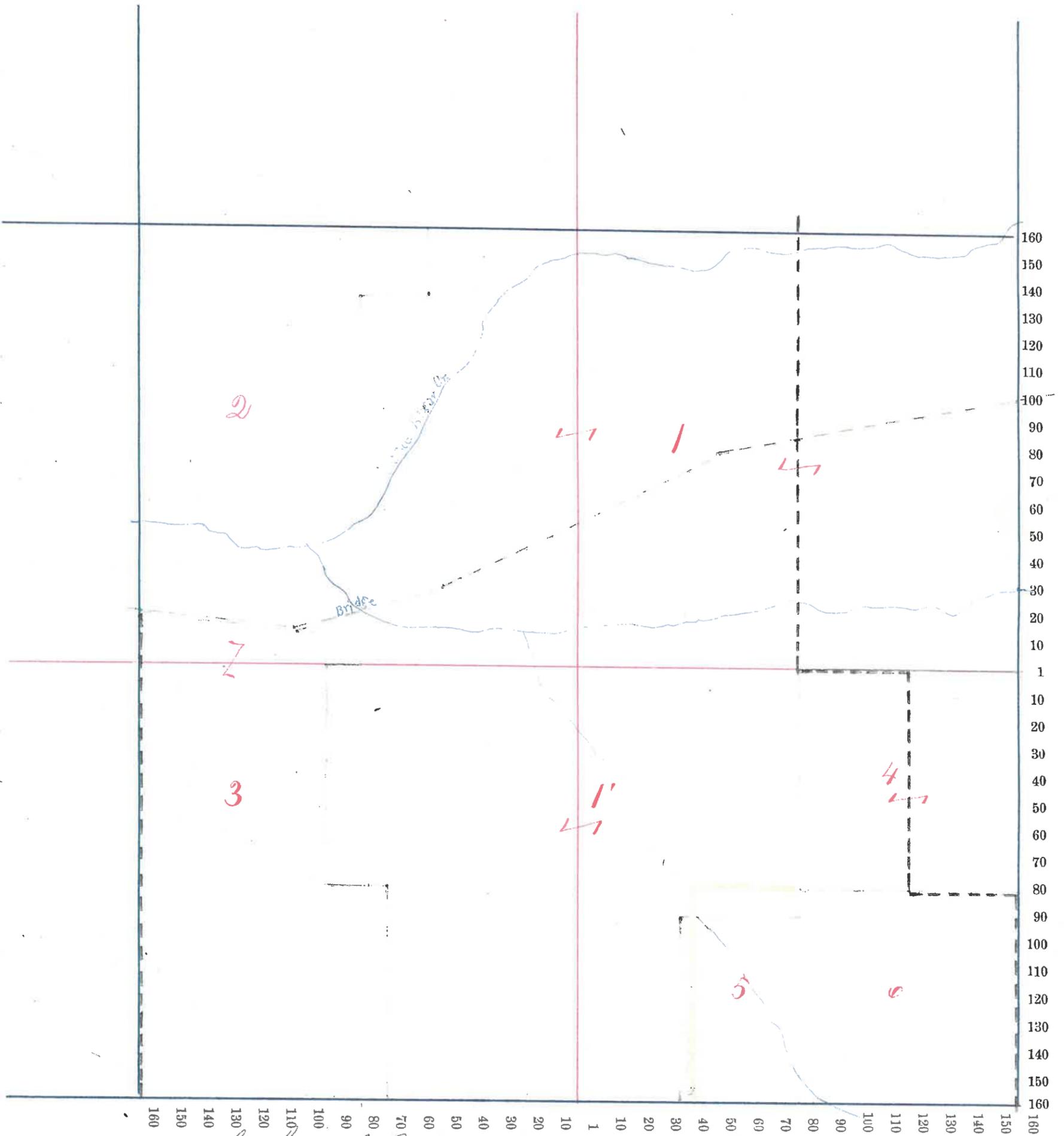
0-39

Section No. 35.

Congressional Township, No. 19 R. 3.

SCALE:—Forty rods to an inch, or ten rods to a space, Congress Land, which is one mile square for a Section.

Number of acres in this Section, according to the UNITED STATES SURVEY, 641.23



Co. Gravel Road

"Dirt"

70

Montgomery County, Indiana, 1903.

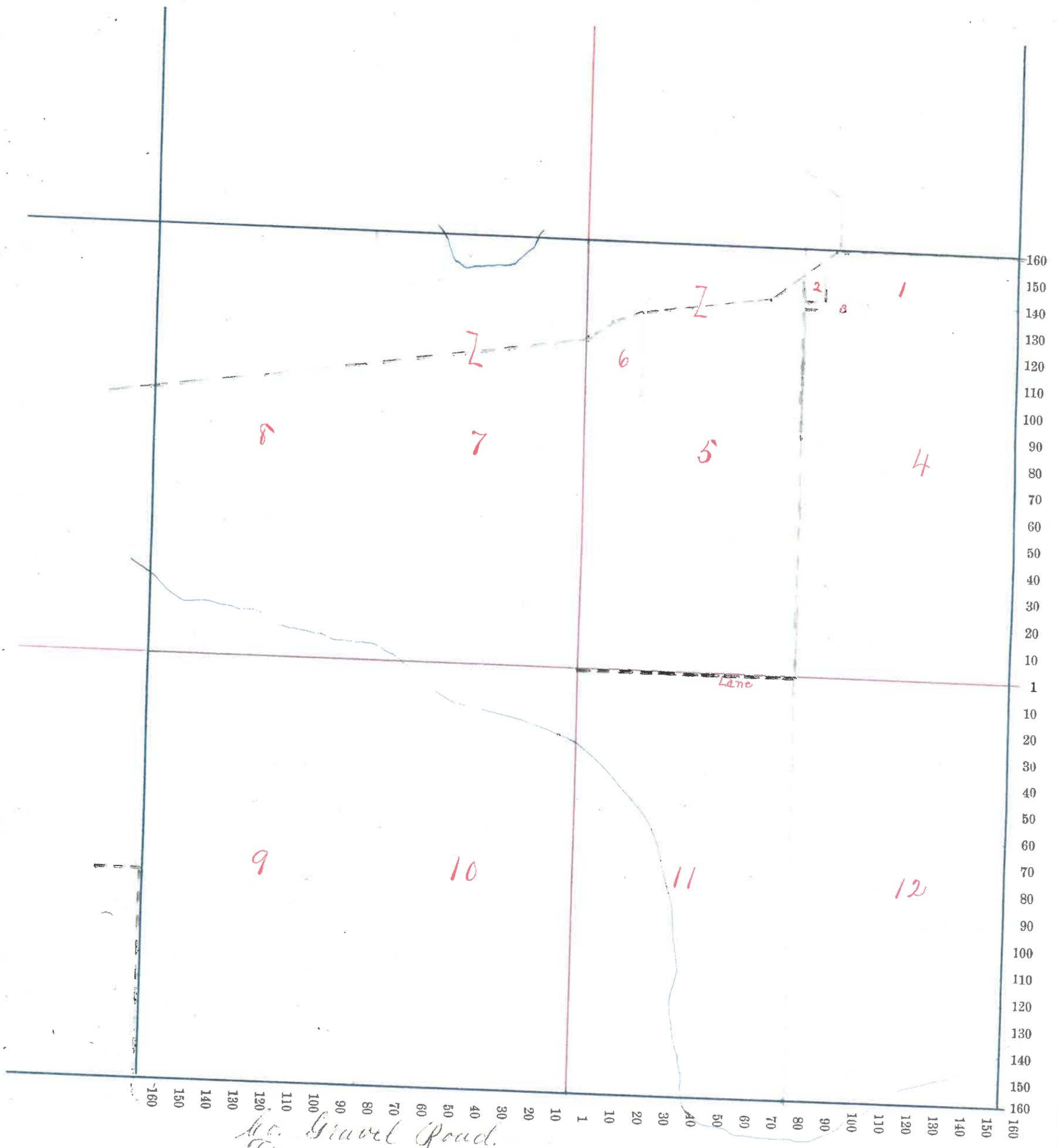
Assessor's Plat-Book for Franklin Township, No. ....

NAMES OF OWNERS	Number on Plat	DESCRIPTION	Section	Township	Range	Acres	Hundredths	Value of Land,	Value of Improve-ments,	Value of Lands and Improvements
Shannon Dale	1									
Harpur M. J.	2	Plt W <sup>2</sup> W <sup>2</sup> NE <sup>4</sup>	36	19	3	1	54	100	60	160
La Follette F. M.	3	" " " "	"	"	"		57	25		25
Shannon Joseph	4	Plt E <sup>2</sup> NE <sup>4</sup>	"	"	"	70		2220	450	2670
Riggins Jesse	5	Plt W <sup>2</sup> NE <sup>4</sup>	"	"	"	78		2600	400	3000
D. C. F. Cemetery	6					3				
Knob Henry & Abbie Knott	7	E <sup>2</sup> NW <sup>4</sup>	"	"	"	80		2750	575	3325
Brownman Henry	8	W <sup>2</sup> NW <sup>4</sup>	"	"	"	80		2750	600	3350
Martin Wm	9	W <sup>2</sup> SW <sup>4</sup>	"	"	"	80		2540		2540
Patterson R. Q. & T. L.	10	E <sup>2</sup> SW <sup>4</sup>	"	"	"	80		2320	325	2645
Burroughs Mary Wm 36	11	W <sup>2</sup> SE <sup>4</sup>	"	"	"	80		2600	625	3225
Garner Thomas	12	E <sup>2</sup> SE <sup>4</sup>	"	"	"	80		2780	450	3230

Section No. 36

Congressional Township, No. 19 R. 3

SCALE:—Forty rods to an inch, or ten rods to a space, Congress Land, which is one mile square for a Section.  
Number of acres in this Section, according to the UNITED STATES SURVEY, 630.11



No. Gravel Road.  
Sp. Dirt

72

# Montgomery County, Indiana, 1903.

Assessor's Plat-Book for Franklin Township, No. \_\_\_\_\_


NAMES OF OWNERS	Number on Plat	DESCRIPTION	Section	Township	Range	Acres	Hundredths	Value of Land,	Value of Improve-ments,	Value of Lands and Improvements
Manning Samuel	1	Pt. S <sup>1</sup> / <sub>2</sub>	25	26	3	23	77	700		700
Woody Elwood	2	" SE <sup>1</sup> / <sub>4</sub> SE <sup>1</sup> / <sub>4</sub>	"	"	"	27	3	75		75
Coleman Marshall	3	" SE <sup>1</sup> / <sub>4</sub> , SE <sup>1</sup> / <sub>4</sub>	"	"	"	10		350		350

Section No. 25

Congressional Township, No. 20 R. 3.

SCALE:—Forty rods to an inch, or ten rods to a space, Congress Land, which is one mile square for a Section.

Number of acres in this Section, according to the UNITED STATES SURVEY, 36.



74

# Montgomery County, Indiana, 1903.

Assessor's Plat-Book for Franklin Township, No. \_\_\_\_\_

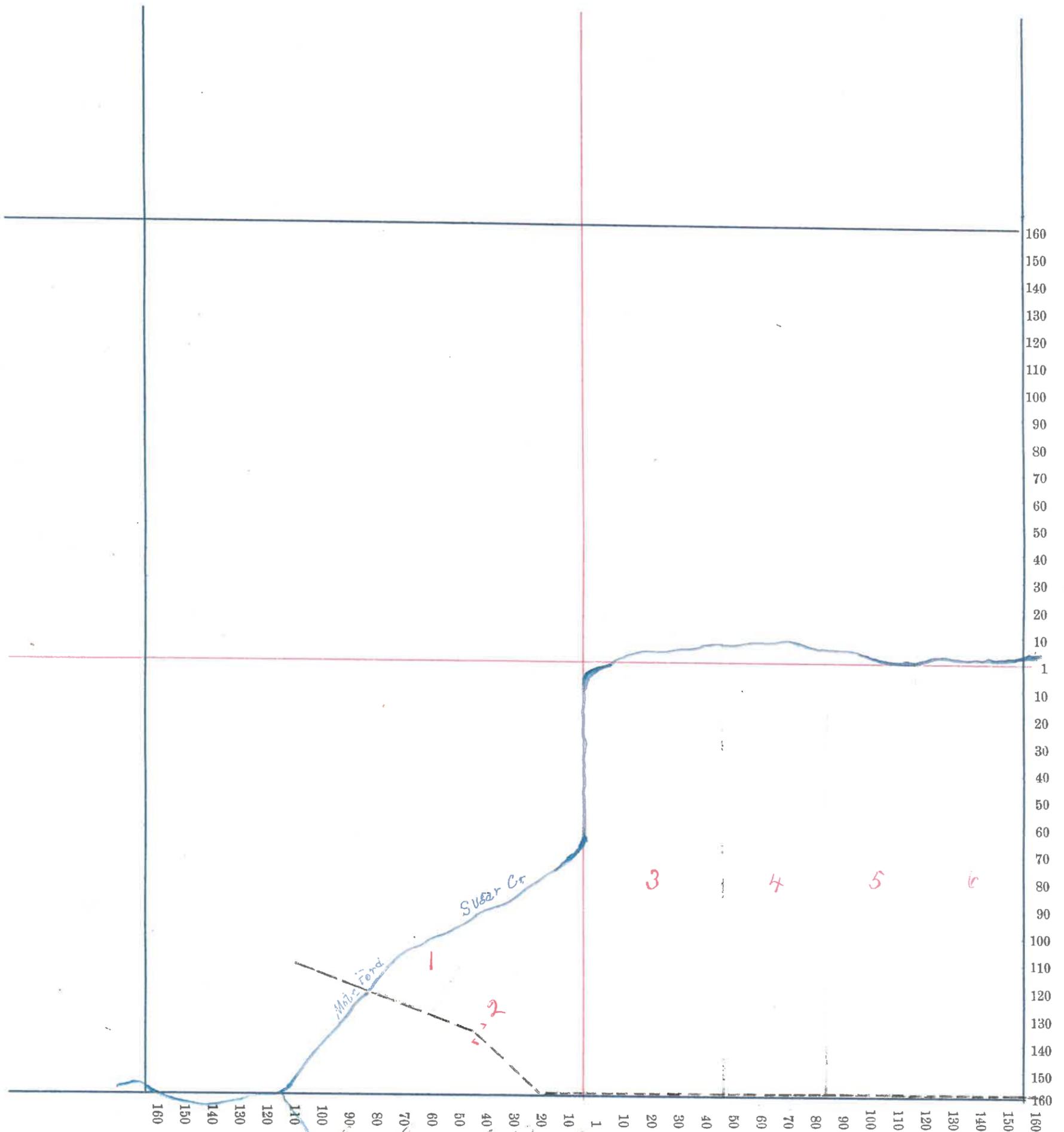
NAMES OF OWNERS	Number on Plat	DESCRIPTION	SECTION			Acres	Hundredths	Value of Land,	Value of Improve-ments,	Value of Lands and Improvements
			Section	Township	Range					
Mote Martin & W. H.	1	PT SW <sup>4</sup>	34	20	3	4 20	25		25	
Booker J. M.	2	" "	"	"	"	37 80	900		900	
Booker John & J. G.	3	" SE <sup>4</sup>	"	"	"	50	1025		102.5	
Russell E. H.	4	" "	"	"	"	37	1025		1025	
Paddock Ben H.	5	" "	"	"	"	33	1050		1050	
Emtle George	6	E <sup>1</sup> / <sub>2</sub> E <sup>1</sup> / <sub>2</sub> SE <sup>4</sup>	"	"	"	40	1400	850	2250	

Section No. 34.

Congressional Township, No. 20, R. 3.

SCALE:—Forty rods to an inch, or ten rods to a space, Congress Land, which is one mile square for a Section.

Number of acres in this Section, according to the UNITED STATES SURVEY, 203.



Co. Gravel Road.

Dirt " " 96

# Montgomery County, Indiana, 1903.

Assessor's Plat-Book for Franklin Township, No. \_\_\_\_\_

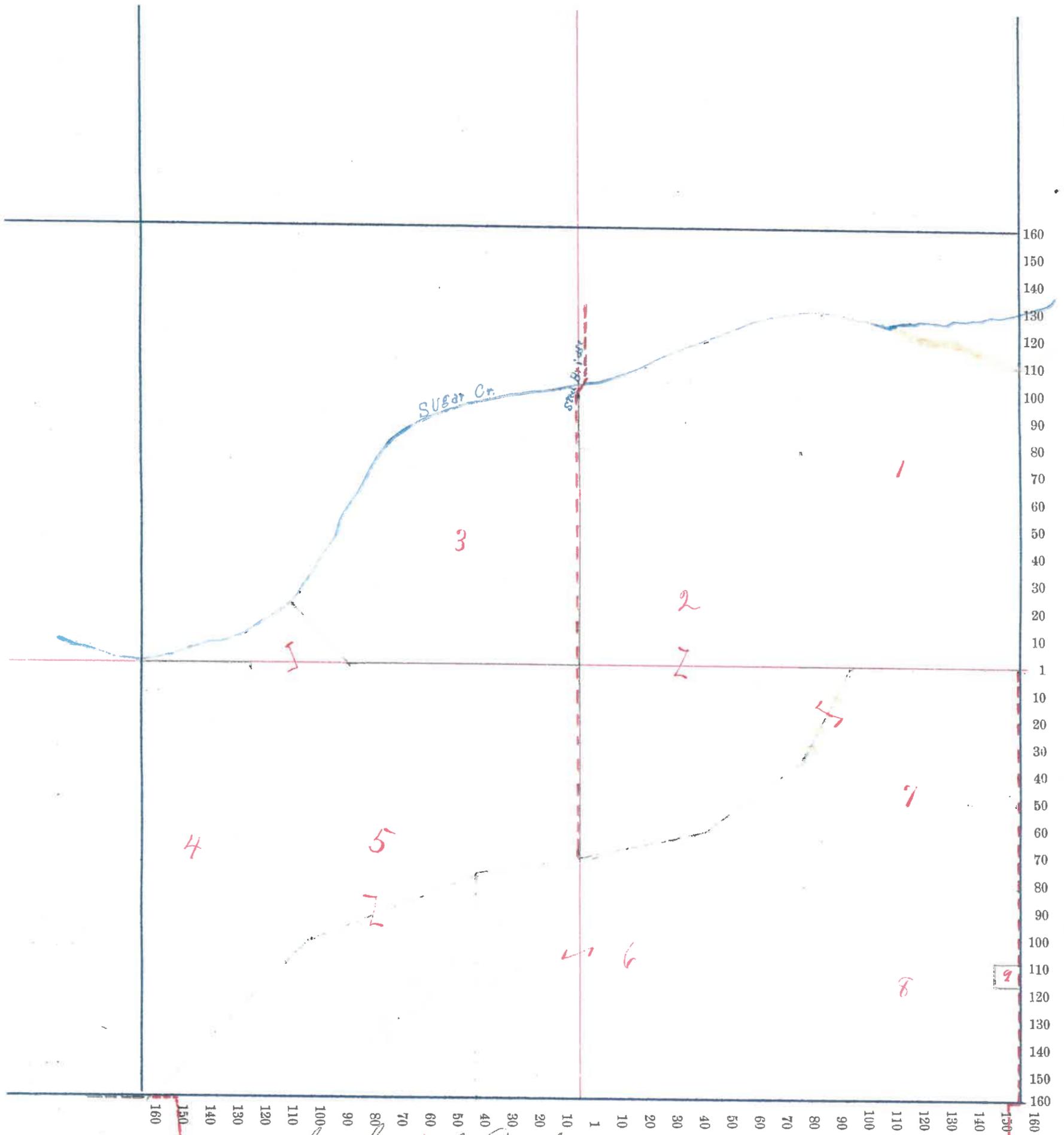
NAMES OF OWNERS	Number on Plat	DESCRIPTION	Section	Township	Range	Acres.	Hundredths	Value of Land,	Value of Improve-ments,	Value of Lands and Improvements
Clouser Alfred D.	1	Pt NE <sup>4</sup>	35	20	3	94	2800	125 <sup>00</sup>	2925 <sup>00</sup>	
Clouser Chas W.	2	" E <sup>1</sup> / <sub>2</sub>	"	"	"	66.54	1650	150	1800	
Clouser Daniel	3	" NW <sup>4</sup>	"	"	"	50	1750		1750	
Guntle George	4	W <sup>2</sup> W <sup>2</sup> S <sup>1</sup> / <sub>4</sub>	"	"	"	40	1475		1475	
Coleman Mary	5	Pt W <sup>2</sup>	"	"	"	102.46	3575	400	3975	
Coleman Chas B.	6	Pt S <sup>2</sup>	"	"	"	76.50	2730	400	3130	
Martin Meta L.	7	NE <sup>4</sup> SE <sup>4</sup>	"	"	"	40	1200	450	1650	
Hampton Samuel	8	Pt SE <sup>4</sup> SE <sup>4</sup>	"	"	"	39	1200		1200	
No. 1 School House	9.									

Section No. 35.

Congressional Township, No. 20 R. 3.

SCALE:—Forty rods to an inch, or ten rods to a space, Congress Land, which is one mile square for a Section.

Number of acres in this Section, according to the UNITED STATES SURVEY, 548.50



Loc. Gravel Road.

Sp. "Dirt"

78

Montgomery County, Indiana, 1903.

Assessor's Plat-Book for Franklin Township, No. \_\_\_\_\_

NAMES OF OWNERS	Number on Plat	DESCRIPTION	Section	Township	Range	Acres	Hundredths	Value of Land,	Value of Improve-ments,	Value of Lands and Improvements
Woody Elwood	1	Pt NE <sup>4</sup>	36	20	3	100		3700	850	4550
Do	1'	" SE <sup>4</sup>	"	"	"	45		1500	550	2050
Flanigan Samuel	2	" N <sup>2</sup>	"	"	"	140		5260	2000	7260
Do	2'	NE <sup>4</sup> S. 1/4	"	"	"	40		1400		1400
Clouser Alfred F.	3	Pt W <sup>2</sup> N 1/4	"	"	"	68		2480	750	3230
Woody, W.C.	4	W <sup>2</sup> S 1/4	"	"	"	80		2720	1100	3820
Hampton Martin D.	5	SE <sup>4</sup> SW <sup>4</sup>	"	"	"	40		1280		1280
Martin John	6	Pt SE <sup>4</sup>	"	"	"	77		2440	75	2515
Hill J.	7	" S <sup>2</sup> S <sup>2</sup>	"	"	"	38		1320		1320

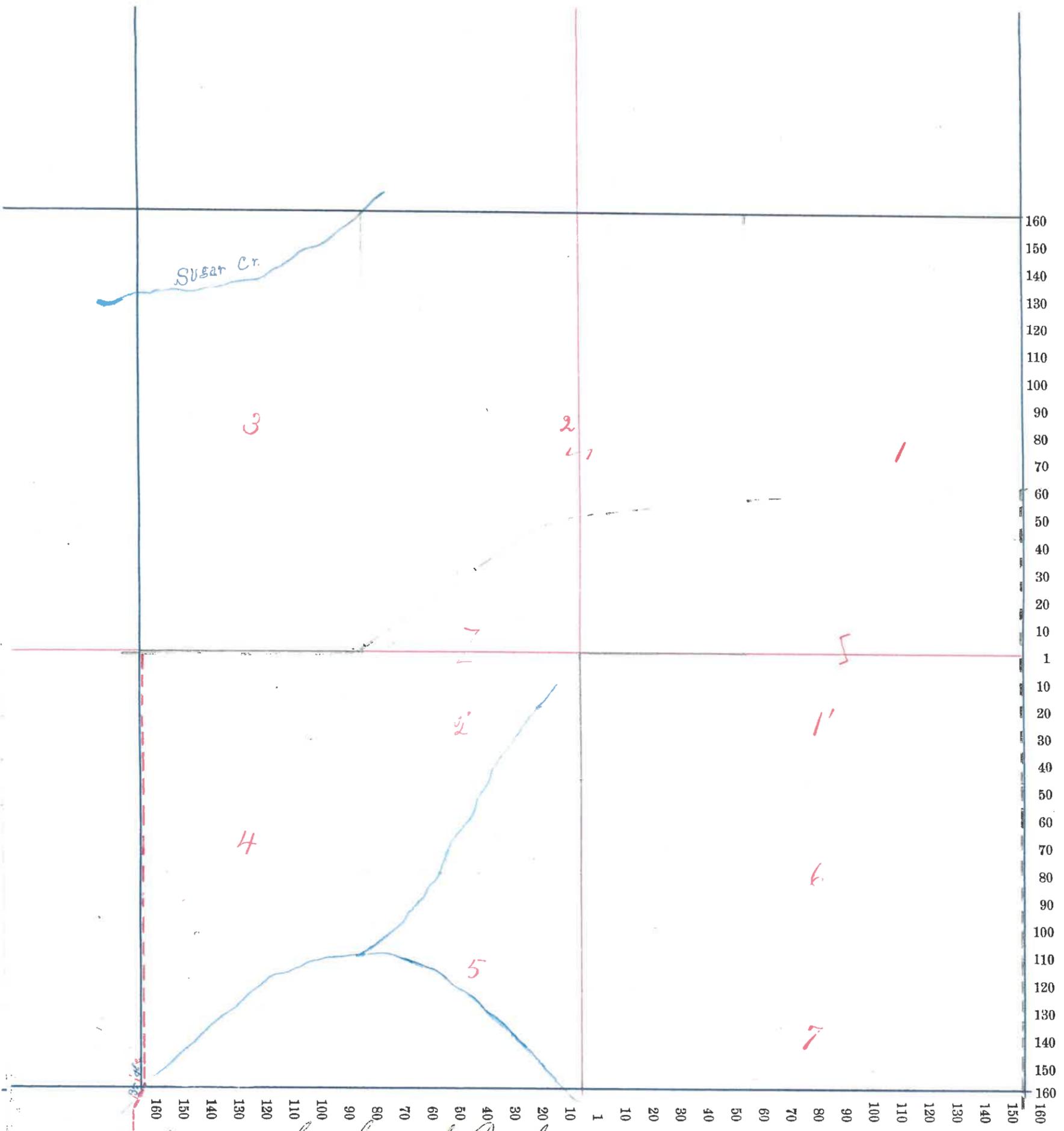
Section No. 36.

Congressional Township, No. 20 R. 3.

SCALE:—Forty rods to an inch, or ten rods to a space, Congress Land, which is one mile square for a Section.

Number of acres in this Section, according to the UNITED STATES SURVEY, 628.

50  
0  
0  
0  
0  
5  
0



Co. Gravel Road  
Twp. " " Dist " "


80



# TOWN OF *Shamondale, Indiana.*

NAMES OF OWNERS	ADDITION OR SUBDIVISION	In-Lots	Out-Lots	Parts of In-Lots	Parts of Out-Lots	No. Square or Block	Value of Lots, with-out Improvements	Value of Improve-ments	Value of Lots and Improvements
Burroughs Mary A.	O.P. Pt	3					25	175	
Do	"	27					10		
Do	Lanes add.	28					20		230
Do	"	24							
Broas h, Jacob & Catharine	"	1					20	100	
Do	"	28					10	25	
Do	"	29					10		
Do	"	30					15		180
Coatney John	Woods		21-22				40	10	50
Caldwell W. A.	Lanes		8				15	125	140
Dunham John W. & Mary	O.P.	3					15	60	90
Do	Lanes		2-7				15		
Do Joseph	King	1					10		10
English Sarah M.	Woods		Pt. 18				5	10	15
Benson Missomi	Lanes		26				15	40	55
Johnson W. B. & M. J.	"		21				15	30	
Do	"		22				10		
Do	"		23				10		
Do	"		24				10		75
Johnson Saml F.	Woods		18				10		
Do	"		19				2.0		
Do	"		20				1.0	170	235
Do	"		25				2.0	125	145
Jonis Rebecca A.	"		25				2.0		
Johnson Mary D.	Lanes		19				10	100	120
Jackson A. E. & Geo. A.	"		20				10	150	165
McLellan Alex	Woods		3				15	50	65
McCallister Marshall S.	"		2-4				15	50	65
Do	"		4				30	175	
Do	Lanes		7				15	40	
Do	Woods		5				2.0	75	
Do	Woods		6-7				2.0		
Do	Woods		10-11				30		
Do	"		12-13				20		425
McCafferty A + C. V.	Lanes		26				15		
Do	"		3				15	140	170
Do Geo. + C. E.	Woods		2				25	75	100
Pangh Mary A.	O.P.		Pt 23				20	140	160
Patterson R. E.	Lanes		14				10		
Do	"		20				10	60	80
Rove Lucinda F.	O.P.		Pt 7				10		
Do	"		8				2.0	75	105
Rankin Nancy	Lanes		20				20	50	70
Rusdale J. B. & Flora	Woods		Pt 20				20	60	80
Stewart S. B.	"		17				10	10	20
Shannon C. D.	"		25				15	150	165
Trustees J. C. C.	"		1				25	300	325
Do K. P.	Lanes		2				25	200	225
Vail S. C.	Woods		Pt 25				35	175	210
White Rebecca J.	Lanes		11-18				35	15	50
Youngs Ruth A.	Woods		3				25	150	175
Youngs Thos. J.	"		6				25		35
Do	"		7				10		
Youngs Martha E.	"		4				20	75	95
Youngs Thos. & A. B.	O.P.		5				30	175	
Do	Lanes		12				20		
Do	"		13				25		
Do	"		14				25		
Do	"		15				15		320
Do	"		16				15		
Do	"		17				15		

TOWN OF *Shannondale* Indiana

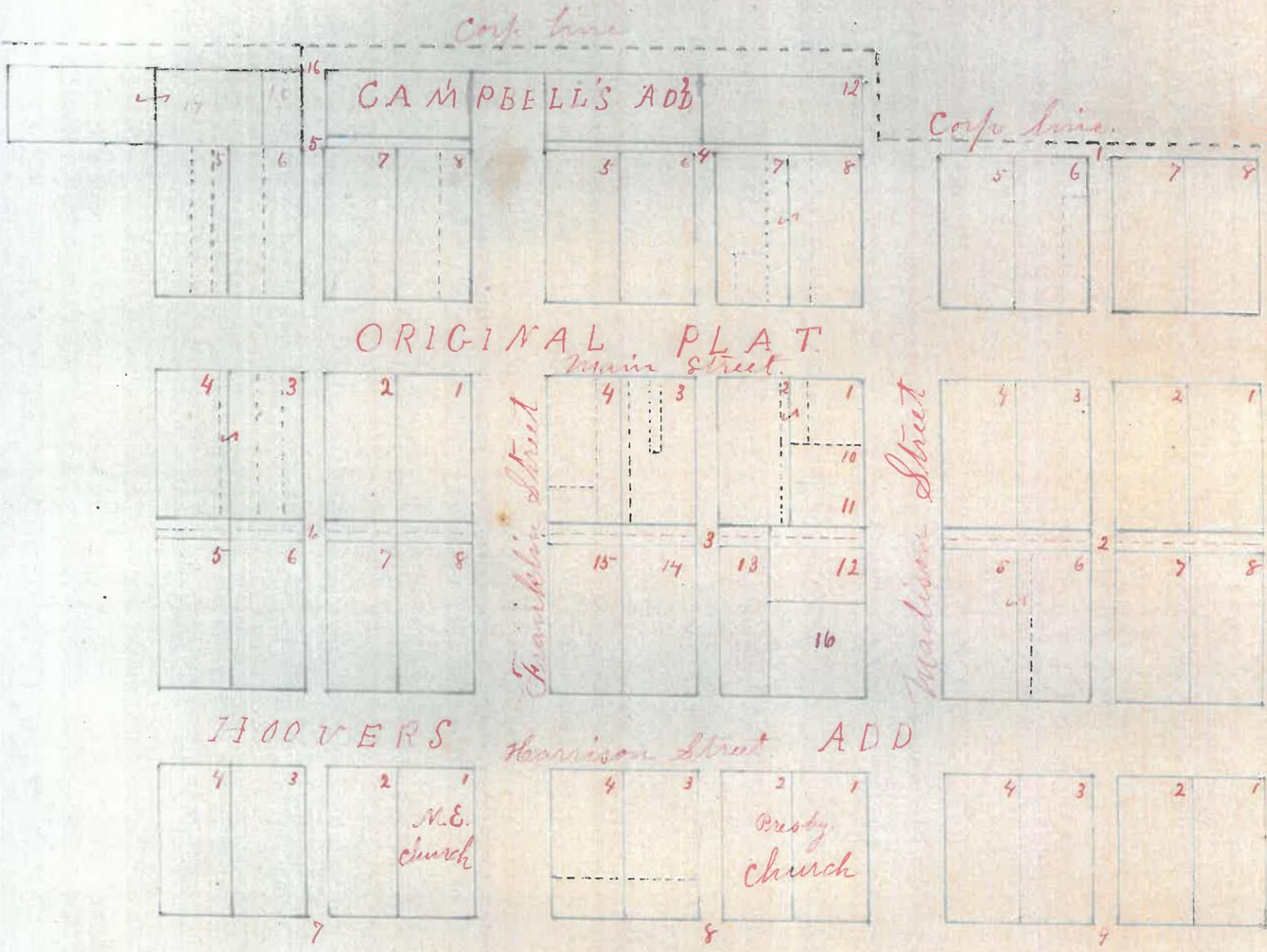


*Dotted lines separate additions.*

# TOWN OF *Darlington, Indiana*

NAMES OF OWNERS	ADDITION OR SUBDIVISION		In-Lots	Out-Lots	Parts of In-Lots	Parts of Out-Lots	No. Square or Block	Value of Lots, with-out Improvements	Value of Improve-ments.	Value of Lots and Improvements
	O.P.	PT								
Banking Co. The Peoples	O.P.	PT	8				6	425	700	1125
Blue Mary	Hoovers add		2				7	175	100	275
Boover Bliz. R.	O.P.	PT	4				6	550	500	1150
Bell Geo R. W.A. Greene	"	"	4				3	100		100
Bell Geo R.	"	"	4				"	425	1600	2025
Boover Lucinda	"	"	3				6	400	350	750
Boover J. + A. J.	"	"	5				5	450	1600	2050
Do. n.a.a.s.	"	"	5				5	300	400	700
Potts J.M. + M.M.	"	"	3				2	250	750	1000
Campbell J. M.	"	PT	2				3	900	450	
Do. " "	"	"	7				1	200	600	2650
Do. " "	Campbells	"	2					100	400	
Cox Thomas	Hoover	"	7				2	150	150	300
Cox John H.	Hoovers		8-19-3				12	200	450	650
Craig V.E. + S.A.	O.P.		5				4	800	900	1700
Cooper L.	Hoovers	"	3-4					300	350	650
Cox and Lewis	O.P.	PT	3				2	1000	4500	5500
Cudrillader Maria	"	"	1					225	275	500
Chesterson W. + Pet S.	Hoovers	PT	3-4				9	100	325	425
Craig L.	"	"	1					150	600	750
Dunham A + R.C.	"	PT	5					200	600	
Do.	O.P. PT		6				1	150	175	1125
Dennelsbeck C.K.	"	"	1				9	150	100	250
" M.A.	Hoovers		2					150	575	725
Dunbar C.B.	"	"	6				6	175	325	500
Green, W.H.	O.P.	PT	4					400	1500	1900
Hollingworth Nancy J.	O.P.		6				4	700	700	
Ed. Pearl Walters	Do	PT	7					500	400	2300
Hullett John	O.P.	"	3					700	1000	
Do.	"	"	4							4325
Do.	"	"	6					625	2000	
Hall Laura E.	Hoovers	"	7					350	200	550
Do.	"	"	8							
Hiatt Mary A.	PT 2084 8-19-3		4				14-15	350	200	550
Hamilton Ellen	O.P.	PT	4				2	750	750	1500
Hampton W.M.	O.P.		2				2	250	550	800
Honecker Benj.	"	PT	5				5	300	700	1000
Hiatt Sarah C.	PT 2084 8-19-3							250	225	475
Harland W.P.	"	"					17	50	350	400
Justus Ethel	Hoovers	PT	6					135	175	310
Kersey Stephen G.	"	"	5					175	525	
Do.	O.P.	PT	3					400	600	2275
Do.	O.P.	"	7					350	225	
Kashner Abraham	O.P.	"	1					425	550	975
Do.	"	"	2							
Larrick Isaac	O.P.		1				6	1600	800	
Do.	O.P.		2							
Do.	O.P.	PT	1				3	525	400	3325
La Follette J.W.	O.P.		5				1			
Do.	O.P.	PT	6				1	300	850	1150
Le Page Anna J.	Hoovers	"	3							
Do.	"	"	4					275	1000	1275
Layne Theo. M.	O.P.	"	3							
Do.	O.P.	"	4				3	625	2000	2625
Mikels J.W.	O.P.	"	7							
Do.	O.P.	"	8				4	500	375	875
Mount Anna.	"	"	8				1	200	800	1000
Do.	"	"	7				5	675	425	1100
Wiles Frank G.	"	"	1				3	125	125	250
Peterson J. + J.A.	"	"	8				5	650	1800	2450
Parsons Eliza J.	"	"	1				13	125	200	335
Do.	Campbells	"	1				13	100		300
Parsons Danl B.	PT 2084 8-19-3	"					13	100	200	650
Parsons Sally C.	"	"					2	150	400	550
Parsons + Laybold	Hoovers	"	3				7	400	4000	4800
Raper Clarissa	Hoovers	"	3				7	175	225	400

# TOWN OF Darlington, Indiana.

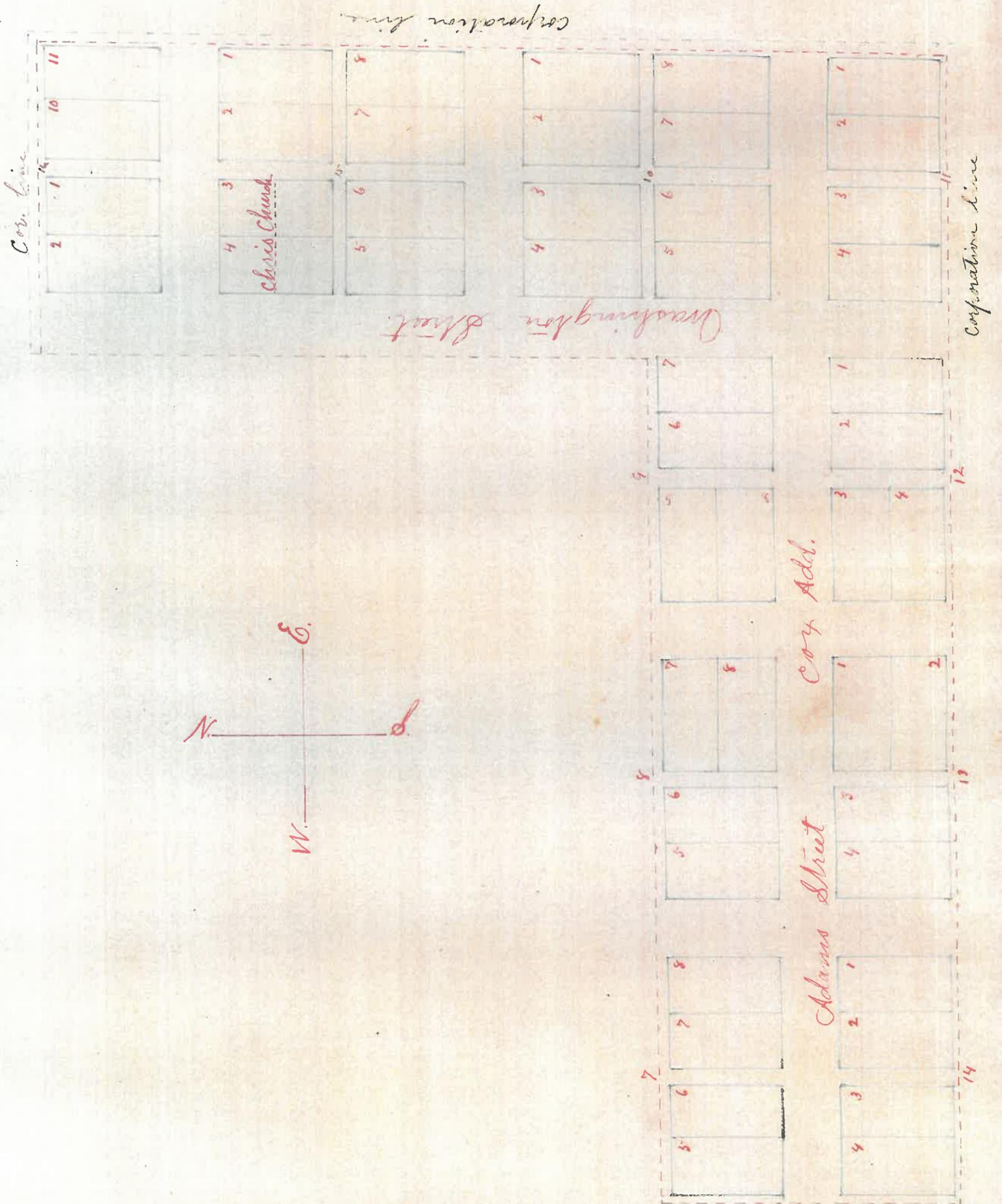


Name of Owners	additions or Subdivisions	In-lots	Out-lots	To Same or Blk.	Value of Lots	Val. Imp.	Value Lots + Imp.
Thompson Margaret	Hoovers	4		7	175	250	425
Do L. C.	O.P. Pt.	6		5	400	750	1150
Walters Pearl	O.P. Pt.	7		4	100	150	250

# TOWN OF *Darlington, Indiana.*

NAMES OF OWNERS	ADDITION OR SUBDIVISION	In-Lots	Out-Lots	Parts of In-Lots	Parts of Out-Lots	No. Square or Block	Value of Lots, with-out Improvements	Value of Improve-ments	Value of Lots and Improvements
Butler J. H.	cox add	5				7	150	375	525
Burk G. L.	" "	10				16	100	350	450
Butler Pleasant	" "	3-4				13	275	1000	1275
Cunningham J. E.	" "	4				14	150	100	250
Corns Joseph	" "	2					100		
Decker Rebecca	" "	6-7					300	450	850
Deck Sam <sup>d</sup> Wife	" "	7				8	150	325	475
Dein M. E.	" "	3				12	150	575	725
Furst Caroline	" "	1				16	150	300	450
Gumtle John	" "s <sup>d</sup>	7					160	450	610
Giffin Emeline	" "	1-2				15	350	600	950
Gobel M. J. & M. M.	" "	6				7	150	300	450
Guffith J. J.	" "	11				16	125	350	475
Hubbard Eliz. H.	" "	2				13	125	50	175
Do.	" "	5				9			
Hatch Eliza J.	" "	8					275	325	600
Do.	" "	5				10			
Haycock Arthur W.	" "	6					225	300	525
Harper F. Harriet <sup>d</sup>	" "	1				13	150	175	325
Calista C Cox	" "	1							
Do.	" "	2				10	400	200	600
Do.	" "	3							
Do.	" "	4							
Hitch Eliza A.	" "	3				14	150	250	400
Hancock Jesse	" "	2				14	150	175	325
Kashner Abraham	" "	1				13	125	375	500
Kashner J. C. & E. S.	" "	8				8	150	650	700
Miller Sarah E.	" "	5							
Do.	" "	6				8	325	275	600
Martin Bert S.	" "	7				10	75	100	175
McLain Anna E.	" "	5				15	250	450	700
Do.	" "	6							
Overpeck Olive	" "	7				15	200	200	400
Do.	" "	8							
Pritchard C. W. & E. D.	" "	3				12	225	600	825
Do.	" "	4							
Reacock N. F. & L. P.	" "	7				7	160	700	860
Do.	" "	8							
Quillen Melvina	" "	4				12	125	175	300
Royer Catharine	" "	2				12	225	125	350
Do.	" "	2							
Stout John <sup>d</sup> & Eliz.	" "	3				15	125	150	275
Do.	" "	4							
Seybold Ises.	" "	2				16	225	2250	2475
Sparger Sarah J.	" "	8				10	90	225	315
Ziegler Martin J.	" "	1				11	100	350	450

# TOWN OF Darlington, Indiana.




TOWN OF

Darlington, Indiana

NAMES OF OWNERS	ADDITION OR SUBDIVISION	In-Lots	Out-Lots	Parts of In-Lots	Parts of Out-Lots	No. Square or Block	Value of Lots, with- out Improvements		Value of Improve- ments	Value of Lots and Improvements
Boover Geo. A.	pt NW 8-19-3	1				10	125	500	625	
" E.R.	Stokes add.						150	625	775	
" J.P.	pt NW 8-19-3					9	225	525	750	
Butler Pleasant	" " " "					1-8	500	850	1350	
Curson Theodore	Perkins	1				4	150	175	325	
Cunningham M. B.	pt NW 4 " " "					3-3'	250	425	675	
Cox Jennie	" " " " "	2					125	375	500	
Champion Jennie	Perkins 2 H	4					125	425	550	
Durham Susan	" NW 8-19-3	2				5	120	150	270	
Francis W.E.	Perkins	1				1	125	175	300	
Hamilton Elizabeth	" " " "	1				3	125	200	325	
Hiatt Harvey N.	Stokes	8					100	550	650	
Kashner Chas D.	" " " "	2					150	800	950	
Little L. W.	" " " "	4								
Do.	" " " "	5					300	800	1100	
Do. and J. H.	pt NW 4 8-19-3.					6	200	525	725	
Lynch W.R.	" " " " "					8	350	550	900	
Layne Theo. M.	Stokes	6					250	1250	1500	
Do.	" " " "	7								
Mikels Hannah	Perkins	3				2	225	100	325	
Do.	Do.	4								
Martz Jacob	" " " "	4				3	125	400	525	
Martz Minta A. "Stat"	" " " "	3				3	125	75	200	
Martz Minta A.	" " " "	4				4	125	375	500	
Patrick Maria P.	pt NW 4 8-19-3	4					125	250	375	
Rodman W.B.	Perkins	2				2	125	400	525	
Righ Frank	" " " "	3				2	125	525	650	
Thornburgh John M.	Stokes	3					125	600	725	
Wisehart W.M.	Perkins	1				2	125	100	225	


TOWN OF *Darlington, Indiana.*



# TOWN OF *Darlington, Indiana.*

NAMES OF OWNERS	ADDITION OR SUBDIVISION	In-Lots	Out-Lots	Parts of In-Lots	Parts of Out-Lots	No. Square or Block	Value of Lots, with-out Improvements	Value of Improve-ments	Value of Lots and Improvements
Boyers Wm. N.	PT NE 4 8-19-3					11	325	1000	1325
Boyer Abel	" " "					14	150	575	725
Bowers Jesse A.	Dunbars	4-4					250	800	1050
Boyer N. A. & A. S.	" " "	5					125	500	625
Bldg. Assn. The Home	PT SE 4 8-19-3					24	75	250	325
Boyer Pt. S.	" " "					21	110	600	710
Carson J. E. & H.	PT SE 4 8-19-3	14					225	25	250
Coy Elijah "Jr"	" " " "					18	300	275	575
Conrad Thos. B.	" " " "	10					200	450	650
Dunbar L. M.	Dunbars add.	2						1000	
Do.	" " "	3							1650
Do.	" " "	10-11						650	
Do.	" " "	12-17							
Flora P. D. & L.	PT NE 4 8-19-3					4	150	600	750
Ford A. L.	Caves add.	14					75	325	400
Flamingam Nancy A.	PT NE 4 8-19-3					3	150	650	800
Giffin Emeline	" " " "					2	150	450	600
Green Mary E.	" " " "					8	275	525	800
Galloway Mollie	" " " "					9	130	500	630
Hulet John	" " " "					16			
Do.	" " " "					17	400		400
Harris Jordan	" S 8 4 " " "					25	200	325	525
Harris Thos. A.	" " " " "					22	100	275	375
Hutchinson Miranda	Dunbars	1-12					225	550	575
Honecker Benj.	" " "	6					125	575	700
Hefner Eliz.	Caves	5							
Do.	" " "	6					125	425	550
Hiatt Ira	PT NE 4 8-19-3					7	150	550	700
Hamilton R. J. & J. M.	" " " "					23	150		150
Hewitt Mary A.	Caves	7							
Do.	" " "	8							
Do.	" " "	9					550	650	1200
Do.	" " "	10							
Do.	" " "	11							
Johnston L. W. & M. C.	PT NE 4 8-19-3					13	150	525	675
Kashner Geo.	" " " "					12	240	860	1100
Lutz John H. & Esther	Caves	12					200	300	500
Do.	" " "	13							
Milner Saml. P.	PT SE 4 8-19-3					20	175	275	450
Martin Sarah J.	Caves	1					150	500	650
Morrison Otho	Dunbars	18					125	500	625
Mount Sarah D.	PT NE 4 8-14-3					1	150	450	600
Marsh John F.	Dunbars add.	16					175	825	1000
Do.	" " "	19							
Macy Albert	" " " "	7					100	850	950
Do.	" " " "	8							
Peterson John	Caves	3					200	2800	3000
Do.	" " "	4							
Petro Sarah C.	PT SE 4 8-19-3					19	125	250	375
Peterson Albert K.	Caves	2					150	1450	1600
Stewart Nellie "Stat"	" " "	15					125		
Do.	" " "	16					125	450	850
Do.	" " "	17					75		
Do.	" " "	18					75		
Seybold Geo.	Dunbars	15					100	225	325
Sands M. C.	PT NE 4 8-19-3					6	150	775	925
Thompson L. C.	" " " "					15	150	575	725
Young D. K. & W. H.	Dunbars add	7					125	600	725
Young E. S. & K.	PT SE 4 8-19-3					26	75	500	575

TOWN OF *Darlington, Indiana.*



TOWN OF

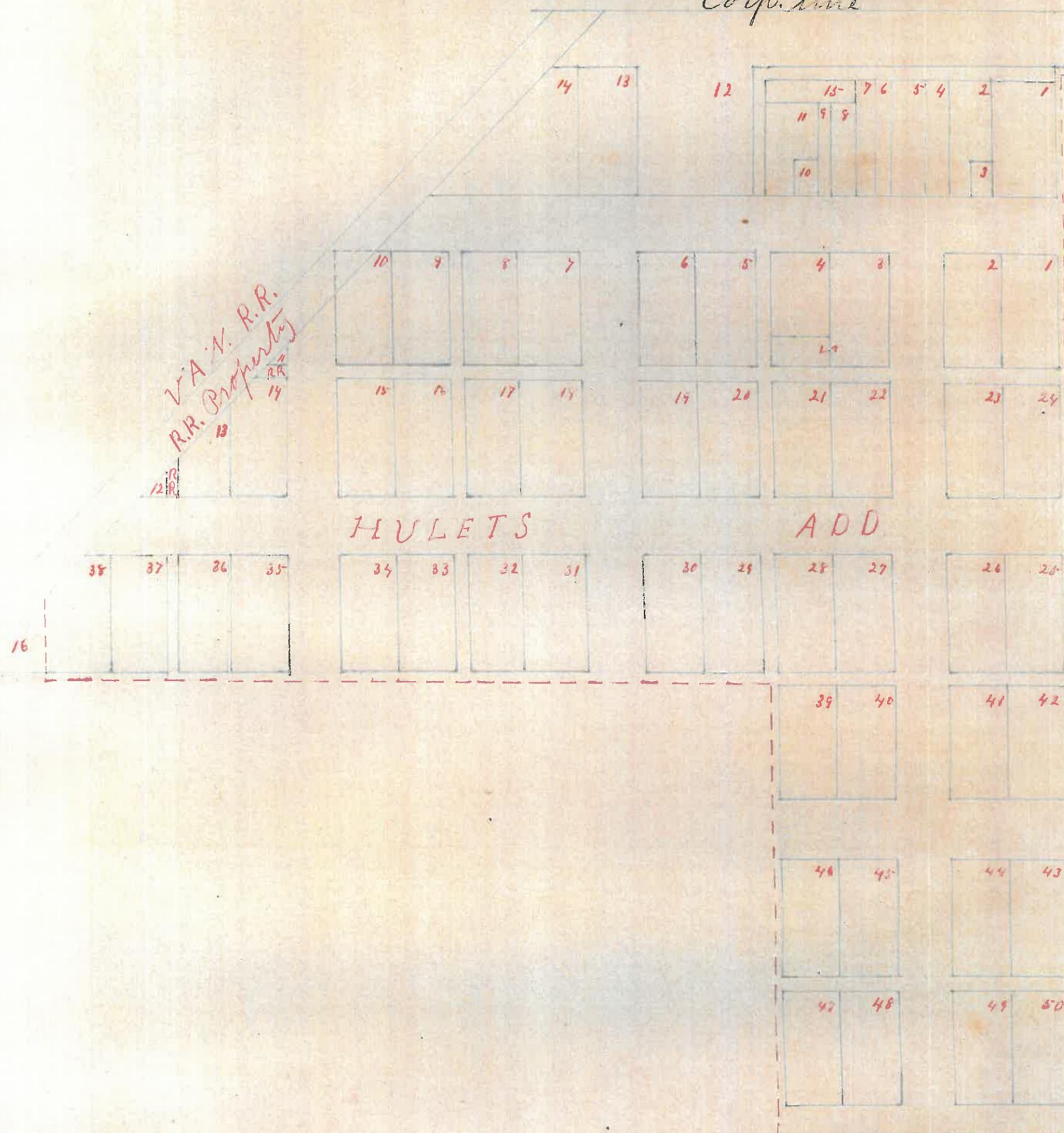
Darlington, Indiana

NAMES OF OWNERS	ADDITION OR SUBDIVISION	In-Lots	Out-Lots	Parts of In-Lots	Parts of Out-Lots	No. Square or Block	Value of Lots, with-out Improvements	Value of Improve-ments	Value of Lots and Improvements
Butler J. St.	Aulett's add.	31					175	450	625
Bolser M. C.	" "	39					125	200	325
Booker Cyrus Sr.	" "	8					150	750	900
Do	RT NE 1/4 8-19-3					4	250	500	750
Bowers A. H.	Aulett's add	1-2					500	1200	1700
Booker Ira	" "	3							
Do	" "	4							
Do	" "	49					325	1500	1825
Booker G. A.	RT NE 1/4 8-19-3					7	125	425	550
Booker W. H.	" "					13	300	600	900
Bundy G. L.	" "					3	200	650	850
Booker M. & L. L.	" "					3	150	150	300
Braimard Bert	Aulett's	14					110	275	385
Craig V. E.	" "	40					150	450	600
Do	" "	37-38					250	750	
Campbell F. W.	RT NE 1/4 8-19-3					16	125	1250	2375
Chestlison Jas. H.	Aulett's	14-20					350	650	1000
Cox B. W.	" "	24					160	440	600
Chambers C. & L.	" "	31					165	750	915
Chesterson W. & Pat L.	RT NE 1/4 8-19-3					5	250	500	750
Chambers L. W.	Aulett's	35					125	375	500
Cave A. W.	" "	30					175	425	600
Guntle Williamson	" "	42					150	600	750
Graham Saml & Drac	" "	41					150	325	475
Do	RT NE 1/4 8-19-3					8	100	325	425
Galloway J. M. & B. C.	Aulett's add	16					150	525	675
Aulett John	" "	45						700	
Do	" "	46							
Do	" "	47					550		1250
Do	" "	48							
Hampton Samuel	" "	15					150	525	675
Hamilton R. J. & J. M.	RT NE 1/4 8-19-3					9	100	200	300
Jackson Ann	Aulett's	5					225	400	625
Kersey Mattie & Jennie	" "	21							
Do	" "	32					275	1150	1425
Kersey John	" "	7					150	350	500
Kinler W. C.	" "	23					200	1100	1300
Do	" "	24							
Lynch W. B.	" "	17					350	750	
Do	" "	18					175	150	
Do	" "	26							
Do	" "	10					150	600	2175
Seachman E. B.	" "	36					125	575	700
Marshall Sarah A.	" "	27					175	1250	1425
Mahorney Zach.	RT NE 1/4 8-19-3					10	25	50	75
Murphy W. H.	Aulett's	4					160	250	410
Milner Henry C.	" "	28					175	500	675
Crosley Olga C.	" "	60					125	525	650
Peterson Jas. A.	" "	25					175	1250	1425
Pittman Dan V.	" "	29					175	550	725
Rhorer Ollie	" "	43					150	400	550
Robbins Harry O.	RT NE 1/4 8-19-3					11	300	250	550
Saidla Alice M.	Aulett's add	7					100	175	275
Sellers Julia C.	" "	9					200	800	1000
Stout Ira & M. W. Alston	RT NE 1/4 8-19-3					8	350	850	1200
Sands M. C. & Wilson	Aulett's add.	6					225	600	825
Thompson C. B.	" "	44					150	850	1000
Vaughan M. W.	" "	33					130	250	380
Wheeler M. C.	RT NE 1/4 8-19-3					12	400	350	750
Zeigler Harry J.	" " " "					1	400	450	850

# TOWN OF Darlington, Indiana.

Corp. line

V.A. N. R.R.  
R.R. Property



TOWN OF

Darlington, Indiana

NAMES OF OWNERS	ADDITION OR SUBDIVISION	In-Lots	Out-Lots	Parts of In-Lots	Parts of Out-Lots	No. Square or Block	Value of Lots, without Improvements	Value of Improvements	Value of Lots and Improvements
Butler J. M.	Wheeler add.	13-8					60	100	160
Cassidy Louis	"	8					10	25	65
Cain Newel	"	1-7					125	250	375
Dunbar C. B.	PT 204 8-19-3					16	125	225	350
Lynch W. B.	Wheeler add.	3					50		
Do.	"	4					40		
Do.	"	5					60	50	
Do.	"	6					30	175	
Do.	"	9					30	150	
Do.	"	10					40		
Do.	"	11					40		
Do.	"	12					20		
Do.	PT 204 8-19-3					17			
Do.	"					19			
Do.	"					20	475	2350	3510
Do.	"					20'			
Sargent Geo. W.	"					18	50	80	130
McBellant Fighl H.	Wheeler add.	2							
Do.	"	6					100	200	300
Townsley Peter	" 204 8-19-3					16	50	100	150
Weliver C. M.	"					22	20	500	520
Weliver Thos. J.	"					21	50	110	160

TOWN OF *Darlington, Indiana.*

