

PLAT BOOK

1928

Franklin Twp.

Montgomery County

**Assessor's Plat Book
Franklin Township
Montgomery County,
Indiana**

1928

Last Name	First Name	Page	Notes
alley		82	
Anderson	Maggie	1, 2, 77, 78, 81	
Baker	Chas E	61, 62	
Biddle	Lawson	41, 42	
Binford	Clyde	35, 36	
Binford	Joseph	57, 58, 59, 60, 63, 64	
Binford	Wm A	23, 24	
Black	Albert	3, 4	
Booher	Adella	47, 48	
Booher	Clarrissa	5, 6	
Booher	Elwood and Flora	71, 72	
Booher	Geo A and Ella	27, 28	
Booher	Joseph G	27, 28	
Booher	Luther	47, 48	
Booher	William	15	
Bowen	Wm	25, 26	
Bowers	A H	15, 17, 18	
Bowers	Silas	49, 50	
Bowman	Phoebe L	71, 72	
Brainard	Willis E and Mary	21, 22	
Bratton	John and Emma	23, 24	
Bratton	John N	1, 2, 23, 24	
Breaks	Melvinnia	15	
Breaks-	Melvinnia	33, 34	
Brown	Granville	25, 26	
Bryant	Chester	83	
Buchanan	James F	29, 30, 31, 32	
Burk	Lydia	57, 58, 63, 64	
Bush	Dora Goss	21, 22	
Butler	Charles E	59, 60	
Butler	Chas E and Hallie	59, 60	
Butler	Craig B	59, 60, 61, 62	
Butler	Effie	45, 46	
Butler	Hallie	51, 52, 53, 54	
Butler	L R	45, 46	
Cain	Jacob E	71, 72, 83	
Cain	James O and Alice	15	
Cain	Ross and Ira	15	
Cain	Roy and Eliza	15	
Caldwell	John Franklin	23, 24	
Caldwell	Teddie G and OR E	3, 4	
Callahan	Malissa	81	
Castor	Abe	67, 68	
Castor	Jesse	67, 68	
Castor	Jesse and lone	67, 68	
Catterlin	Walter L	37, 38, 59, 60	
Cemetery		17, 18	
Chapin	Wm P	49, 50, 51, 52	
Chesterson	Kathy	5, 6	
Chrisman	Nancy	13, 14	
Church		59, 60	
Cleaver	Alfred J and Mabel	71, 72	
Clouser	Chas	77, 78	
Clouser	Elijah	77, 78	
Clouser	Ira	77, 78	
Clouser	M L	21, 22	
Clouser	Mae	21, 22	
Clouser	Martha	51, 52	
Clouser	S P and T C	21, 22	
Coleman	Chas B	77, 78	
Coleman	Marshall	73, 74	
Coltrain	Roy and Nevah	29, 30	
Coltrain	Sarah Ellen	23, 24	
Coltrain	Sarah Ellen	3, 4	life estate
Conaroe	Dorothy	13, 14	
Conrad	Geo	11, 12	
Cook	C M	19, 20, 29, 30	
Cook	Chas W	11, 12	
Cook	Franklin	11, 12	
Cook	W T and L A	81	
Coombs	Harry D	57, 58	
Corrie	James E	37, 38, 39, 40	
Cox	Albert	3, 4, 5, 6, 7, 8, 17, 18	
Cox	C M	31, 32	
Cox	Denton and Bertha	35, 36	

Cox	Earl	17, 18, 21, 22	
Cox	Hila	7, 8	
Cox	Warner	7, 8	
Cox	Wm	25, 26	
Crawford	C R	63, 64	
Crowder	Louise	65, 66	
Crowder	Seth and Mable	15	
Darrough	Chas and Mary	81	
Davis	Mary M	3, 4	
Deck	Alfred	47, 48	
Deck	Alfred and Emma J	25, 26	
Deck	Mallissa	3, 4	
Dickson	Josiah	55, 56	
Edwards	Velona and Arthusa	35, 36	
Edwards	Wood	47, 48, 83	
Edwards	Wood and Mary	47, 48	
Elmore	David E	65, 66	
Endicott	A and Mary J	21, 22	
Engle	Sarah	55, 56	
Everson	Albert	5, 6, 75, 76, 77, 78	trustee Darlington State Bank
Farmers and Merchant State Bank of Darlington		3, 4	
Fee	Zela Lucile	3, 4	
Fisk	Eva J	71, 72	
Flaningam	Forest C and Mary E	27, 28	
Flaningam	Ira M and Alice	5, 6	
Flaningam	J A	1, 2	
Flaningam	Oliver "etal"	27, 28	
Flaningam	Oliver E and Sarah C	27, 28	
Flaningam	Oscar	67, 68	
Flaningam	Samuel	25, 26, 73, 74	
Flaningam	Samuel	81	Shannondale
Flaningam	W C	81	
Flaningam	William J and Jasper N	27, 28	
Fletcher	Walter	25, 26	
Ford	Pheobe E	47, 48	
Foster	Laura E	23, 24	
Foust	George and Rhoda	3, 4	
Francis	Ernest	7, 8	
Francis	Herman	37, 38	
Gray	Martha and Joseph	15	
Gray	Perry G	13, 14, 15, 35, 36, 39,	
Greenlawn Cemetary Assn		15	
Grimes	John C	23, 24	
Grimes	Leo	13, 14	
Hamilton	Hector	13, 14	
Hampton	Bert	1, 2, 3, 4	
Hampton	Bert, Lon and Daniel	1, 2	
Hampton	Lee	7, 8	
Hampton	Lena Goss	3, 4	
Hampton	Lon, Dan and Bert	77, 78	
Hampton	Lou	1, 2	
Hampton	Samuel A	15	
Hampton	Wm	7, 8, 17, 18	
Hardy-Ryan Abstract Co		71, 72	
Harland	Collin W	33, 34	
Harland	W P	33, 34	
Hawkins	Paul	61, 62	
Hays	Wm	15	
Hitch	Fred	25, 26	
Hitch	W F and Julia	55, 56, 57, 58	
Horn	James O and Ida F	55, 56	
Horn	Laura	15	
Horn	Lewis and wife	15, 45, 46	
Hubert	Geo and Grace	15	
Hulet	Walter F	11, 12	
Hummel	Chas and Julia	37, 38	
Hunter	George	81	
Hutton	Abbie and Olive	71, 72	
IOOF		83	
Izzard	Hugh W	49, 50, 83	
Jackman	John and Mary L	11, 12	
Jaques	The E R Co	83	
Jenning	Alonzo	7, 8	
Jewell	Cora	49, 50	
Jewell	George	49, 50	
Jewell	George and Cora	47, 48	
Johnson	Edna	55, 56, 57, 58	
Johnson	W B and M J	83	
Jones	Ira	81	
Jones	Ira E	49, 50	

Jones	Rebecca	81	
Justus	Harry	13, 14	
Kelly	Fred and Lenora G	31, 32	
Kelsey	John P	57, 58, 63, 64	
Kimler	Walter C	65, 66	
King	Alonzo and Elizabeth	17, 18, 45, 46	
Kinler	Walter	15	
Kiplinger	Charlotte	49, 50, 71, 72	
Knettle	John and Sarah	27, 28, 29, 30, 43, 44,	
Knight of Pythias # 279		81	
Knox	Mary	71, 72	
Knox	Sam and Sarah	49, 50	
LaFollette	Charls and Anna	81	
LaFollette	James O and Mary E	51, 52	
LaFollette	Jas O and Mary	53, 54	
LaFollette	Joseph W	35, 36, 49, 50	
LaFollette	Lee G	33, 34	
LaFollette	Mary	65, 66	
LaFollette	Thos W	47, 48	
LaFollette	W K	81	
Lampher	Thomas Chauncey	15	
Lane Addition		82	
Larrick	Robert	7, 8, 9, 10, 15	
Lee	Elizabeth	59, 60	
Lee	Elizabeth M	37, 38	
Lee	Newton	11, 12	
Lee	Rhoda	11, 12	
Lewis	Chas and Nellie	81	
Lewis	Daniel	13, 14	
Lewis	Daniel and Mary	15	
Linn	Raymond	81	
Loback	Clella	37, 38	
Logh	Ben and Orville	51, 52	
Long	Oath and Nancy	65, 66	
Lough	Orville	47, 48	
Lowry	Alice	15	
Lynch	Sallie	45, 46, 53, 54	
Lynch	W B	5, 6, 7, 8, 15, 17, 18,	
Martin	Idona	71, 72	
Martin	Walter and Artie	35, 36	
Martz	Ashley and Minite	15	
Martz	Chauncey	9, 10	
McCafferty	C M	83	
McCafferty	Edith	81	
McClaskey	E P	39, 40	
McClaskey	Joe	33, 34, 39, 40	
McClaskey	W P	39, 40	
McClellan	Alex	81	
McClure	John and Mary L	7, 8	
McDaniel	Henry	41, 42	
McDaniel	Wm A	21, 22	
McDowell	Grant	71, 72	
Meridan Street		82	
Mikesell	Alonzo and Evaline	81	
Mikesell	Rosa	81	
Miles	Nannie E	7, 8	
Miller	John	37, 38	
Miller	Sarah	15	
Miller	W C	5, 6, 7, 8, 17, 18, 19, 20, 29, 30, 31, 32, 45,	
Milner	S P	15	
Milner	Samuel	13, 14	
Moore	Phoebe	65, 66	
Morrison	Rozzie	69, 70, 71, 72	life estate
Mote	John	35, 36	
Mote	John and Gail	35, 36	
Mount	Harry N	53, 54	
Mount	Lyda and Jennie	51, 52	
Mullen	Claude S	33, 34, 41, 42	
Mullen	John	33, 34	
Needham	Josephus	25, 26	
Needham	Obed	23, 24	
Needham	Sylvester	25, 26	
Nicely	Helen	45, 46	
Niven	Richard E	9, 10	
O'Connor	Enos	61, 62	
Paddack	Frank	23, 24	
Paddack	Jennie	19, 20, 27, 28, 29, 30	
Paddack	John and Olive	19, 20	
Patterson	Oscar C	71, 72	

Patterson	Thomas L	71, 72	
Paugh	Mary A	83	
Peck	W T	63, 64	
Peebles	Atwell D	57, 58	
Peebles	Hannah "etal"	15	
Peebles	LeRoy and Hazel	57, 58	
Peebles	R W	57, 58, 59, 60	
Personette	Esther	1, 2	
Pickering	M E	41, 42	life estate
Pickering	Rose	41, 42, 55, 56	
Pollom	Robert R and Mayme	9, 10	
Priutt	Chas F and Mary A	15	
Quigg	Tacy	59, 60	
Ragsdale	Flora	83	
Ray	Roy O and Claude Ray	3, 4	
Remley	Mary M	11, 12, 13, 14	life estate
Rhoads	Chris	55, 56	
Rice	Augustus	13, 14	
Rice	Orville	23, 24	
Riggins	Ollie	81	
Rogers	Kate	13, 14	
Russell	E H	15	
Saidlia	Helen H and Wm H	57, 58	
School House		17, 18	
Self	Sidney Earl	63, 64	
Shannondale		49, 50, 71, 72	
Shannondale Cemetery		71, 72	
Shannondale School House		71, 72	
Shannondale Telephone CO		49, 50	
Shaver	Joseph	49, 50, 53, 54	
Shaver	S H	51, 52, 67, 68, 71, 72	
Shaver	Sam H	53, 54	
Shiel	Walter R	49, 50, 51, 52	
Shoaf	Wm E	45, 46, 47, 48	
Smith	John H	61, 62	
Smith	Leathey	39, 40	
Snyder	Royal E	7, 8	
Stewart	Adda A	45, 46	
Stewart	Herman	45, 46	
Stewart	Lloyd	53, 54	
Stewart	Walter	7, 8	
Stockton	Charls and Anna	81	
street		82	
Stuckey	Wallace	25, 26, 27, 28	
Sutton	Emmet	15	
Swan	William L	61, 62	
The T H I and C Traction Co		61, 62	
Thomas	H H	55, 56	
Thronburgh	Henry	35, 36, 37, 38	
Todd	Jack and Emma	15	
Todd	Jacob and Emma	15	
Tribbett	Albert G	45, 46	
Tribbett	Clark	17, 18	
Tribbett	Orpha "etal"	21, 22	
Trimble	John H	41, 42	
Trout	Sherman A	63, 64, 65, 66	
Vandagirft	Virgil and Mary A	15	
Vannice	Everett B	31, 32	
Vannice	Fern Young	41, 42	
Vannice	J Maurice	27, 28	
Vannice	Lockwood and Emma	13, 14	
Vannice	W C	31, 32, 33, 34	
Wallace	Bessie M	39, 40	
Walton	Pearl M	81	
Washington Street		82	
Wheeler	Harry E	55, 56	
White	Rebecca	81	
White	Roy and Deloras	81	
Williams	Cornelius and Lulu	15	
Williamson	Ed and Buelah	33, 34	
Willis	Wm J	65, 66	
Winters	Johanthan	11, 12	
Wisehart	Thomas	11, 12	
Withrow	Jame	61, 62	
Wood addition		82	
Woody	Clara M	5, 6	
Woody	Earl N	35, 36	
Woody	Elwood	73, 74	life estate
Woody	Elwood "etal"	79, 80, 81	
Woody	Margaret	81	

Woody	Robert	11, 12, 13, 14	
Worth	John	77, 78	
Young	Almira	39, 40, 41, 42	
Young	W Lee	83	
Younkin	A C	13, 14	

MONTGOMERY COUNTY, INDIANA, 1928

Assessor's Plat-Book for Franklin Township No. 19

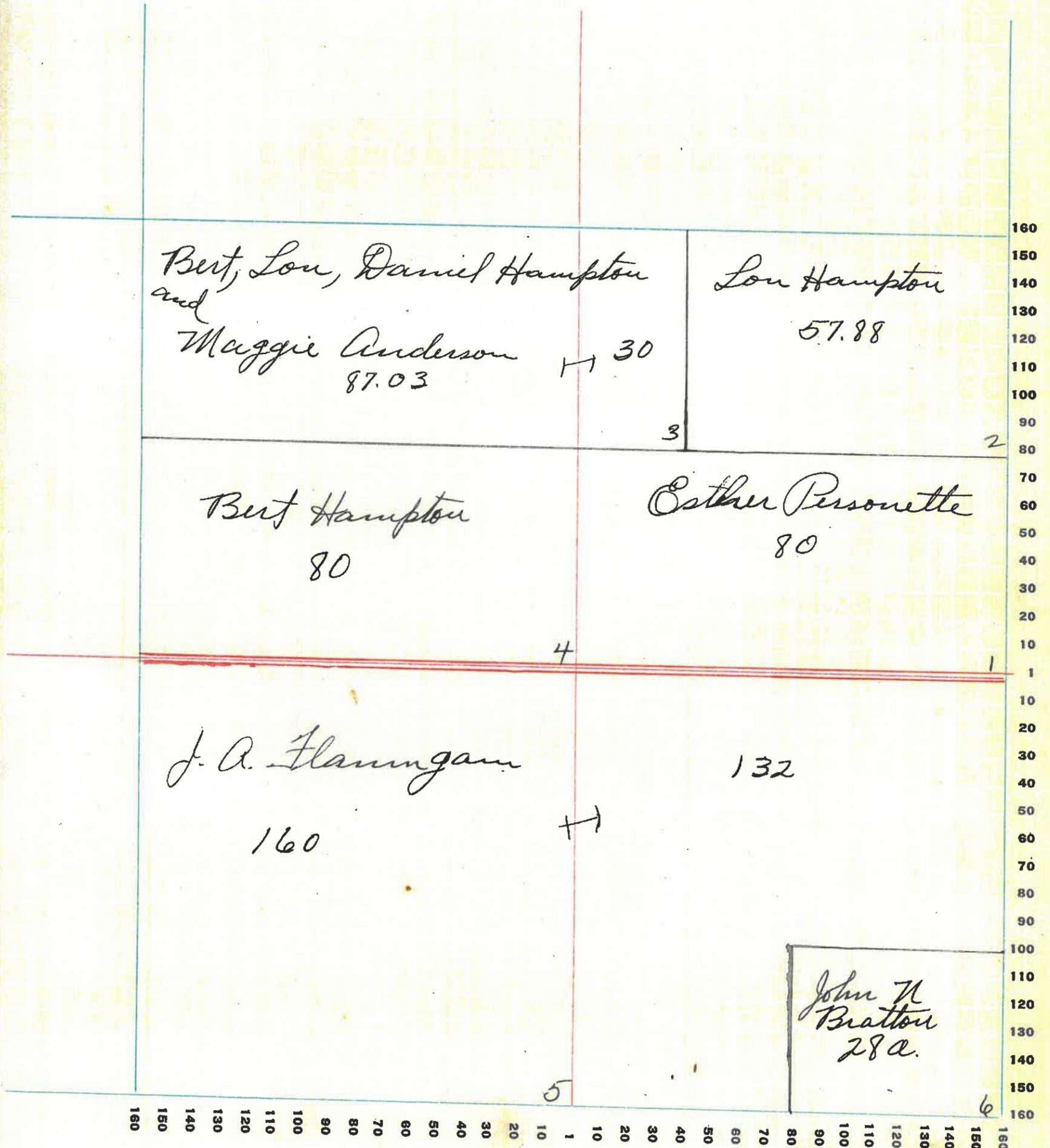
PT. WAYNE PRG. CO. PT. WAYNE, IND.

NAMES OF OWNERS	Number on Plat	DESCRIPTION	Section	Township	Range	Acres	Hundredths	Value of Lands	Value of Improvements	Value of Lands and Improvements
Personette Esther	1	S ² NE ⁴	1	193	80	6400	600	7000		
Hampton Lou	2	PT N ² NE ⁴	1	193	57	8846	401000	5640		
Hampton Bert Lou and Daniel Anderson Maggie	3	PT W ²	1	193	117	0383	601400	9760		
Hampton Bert	4	PT W ²	1	193	80	5000	2000	7000		
Flamingam J. A.	5	PT S ²	1	193	292	20260	1800	22060		
Bratton John W.	6	PT E ² SE ⁴	1	193	28	1960		1960		

SECTION No. 1

Congressional Township No. 19, R. 3

SCALE: Forty rods to an inch, or ten rods to a space, Congress Land, which is one mile square for a section.
Number of acres in this section, according to United States Survey, _____



MONTGOMERY COUNTY, INDIANA, 1928

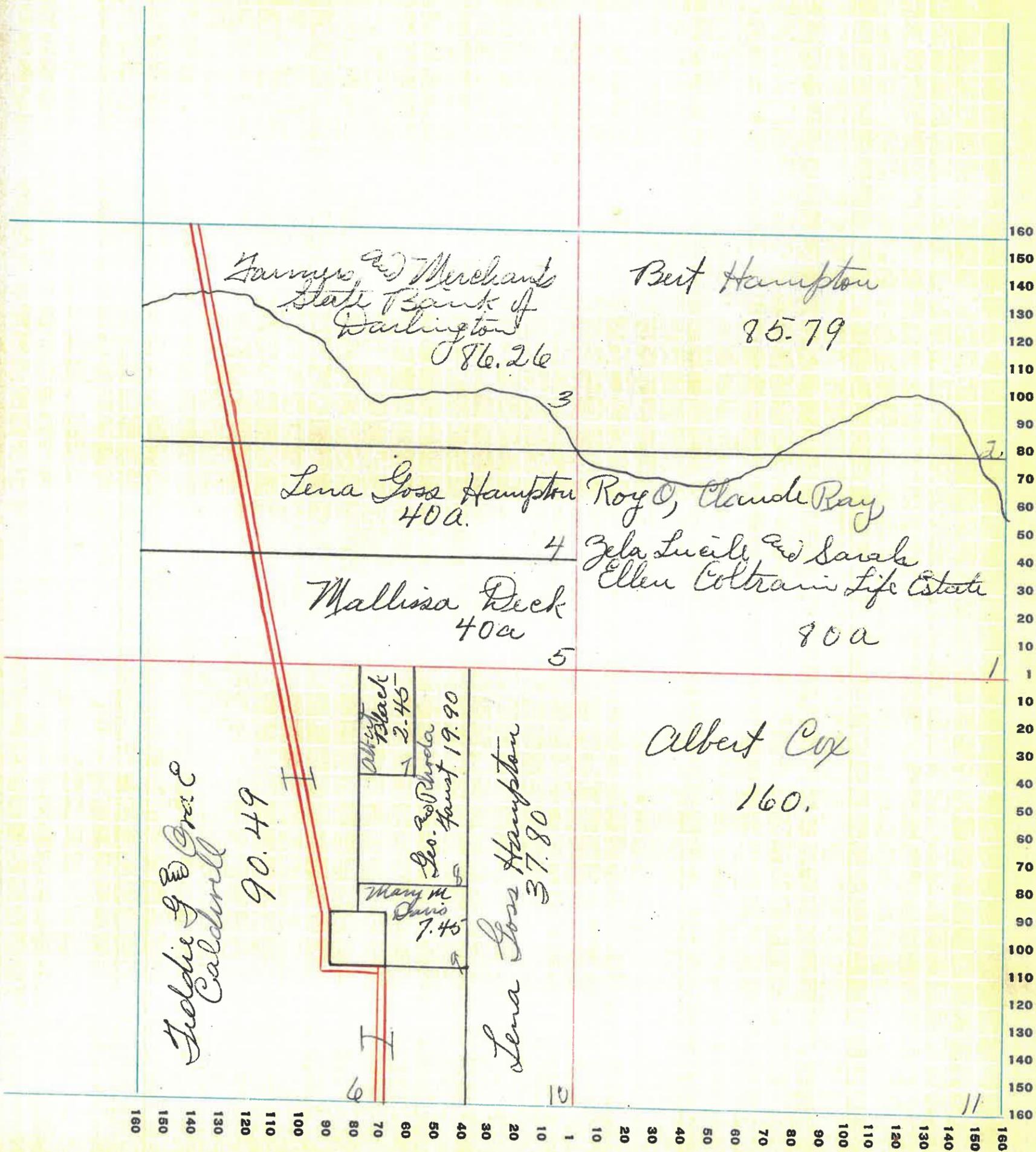
Assessor's Plat-Book for Franklin Township No. 19

NAMES OF OWNERS	Number on Plat	DESCRIPTION	Section	Township	Range	Acres	Hundredths	Value of Lands	Value of Improvements	Value of Lands and Improvements
Roy O, Claude Ray, Zeta Lucile Lee Sarah Ellen Coltrani Life Est.	1	S ² NE ⁴	2	19	3	80		51.50	1500	66.50
Hampton Bert	2	pt NE ⁴	2	19	3	85	79	5320	1000	6330
James E. Merchant State Bank of Darlington	3	PT NW ⁴	2	19	3	86		26.55	900	6380
Hampton Lena Loss	4	N ² S ² NW ⁴	2	19	3	40		2560	800	3360
Deck Mallissa	5	S ² S ² NW ⁴	2	19	3	40		2000		2000
Caldwell Teddie S. and Ora E	6	PT W ² SW ⁴	2	19	3	90		4964	1100	7500
Black Albert	7	pt E ² SW ⁴	2	19	3	2	43	150	150	300
Faust George and Rhoda	8	PT E ² SW ⁴	2	19	3	19	90	1500	500	2000
Davis Mary M	9	PT E ² SW ⁴	2	19	3	7		45	525	525
Hampton Lena Loss	10	PT E ² SW ⁴	2	19	3	37	80	3000		3000
Cox Albert	11	SE ⁴	2	19	3	160		11800	1200	13000

SECTION No. 2

Congressional Township No. 19, R. 3

SCALE: Forty rods to an inch, or ten rods to a space, Congress Land, which is one mile square for a section.
Number of acres in this section, according to United States Survey, _____



MONTGOMERY COUNTY, INDIANA, 1928

Assessor's Plat-Book for Franklin Township No. 19

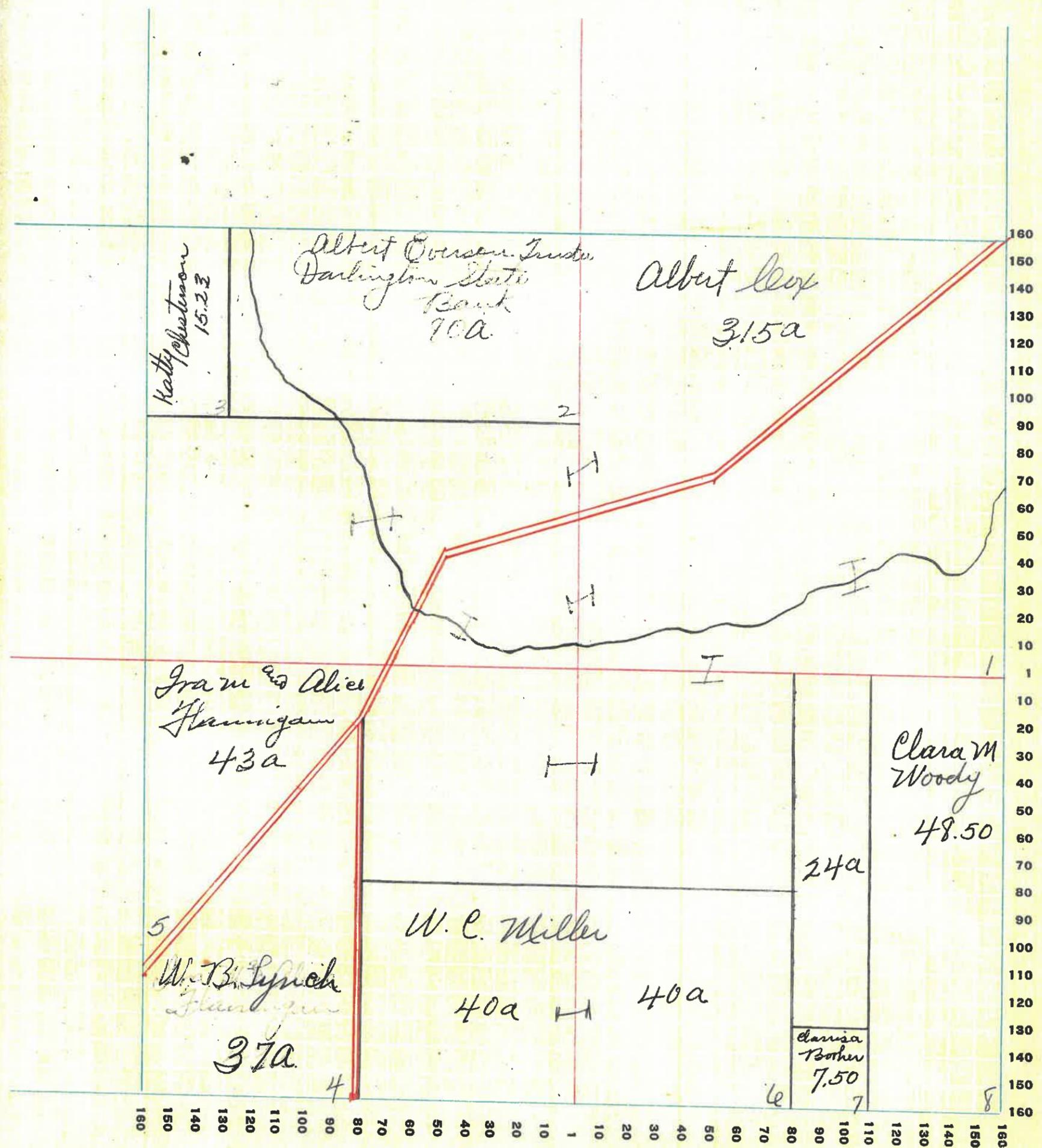
PT. WAYNE PLS. CO. PT. WAYNE, IND.

NAMES OF OWNERS	Number on Plat	DESCRIPTION	Section	Township	Range	Acres	Hundredths	Value of Lands	Value of Improvements	Value of Lands and Improvements
Albert Cox	1	Pt N ² pt S ²	3	19	3	315		21100	1400	22500
Boerson Albert Trusty Darlington State Bank	2	pt NW ⁴	3	19	3	80		4000	500	4500
Chesterson Katty	3	Pt NW ⁴	3	19	3	15	23	750	250	1000
Lynch W. B	4	W ² SW ⁴	3	19	3	37		2960	800	3760
Ira M. & Alice Flanagan	5	pt W ² SW ⁴	3	19	3	43		3440	1100	4540
Miller W. C.	6	pt SW ⁴ pt S E ⁴	3	19	3	80		6000	1000	7000
		pt E ² S E ⁴	3	19	3	24		1900		1900
Booker Carrissa	7	P S E ⁴	3	19	3	7	50	600		600
Woody Clara M	8	Pt E ² S E ⁴	3	19	3	48	50	3140		3140

SECTION No. 3

Congressional Township No. 19, R. 3

SCALE: Forty rods to an inch, or ten rods to a space, Congress Land, which is one mile square for a section.
Number of acres in this section, according to United States Survey, _____



MONTGOMERY COUNTY, INDIANA, 1928

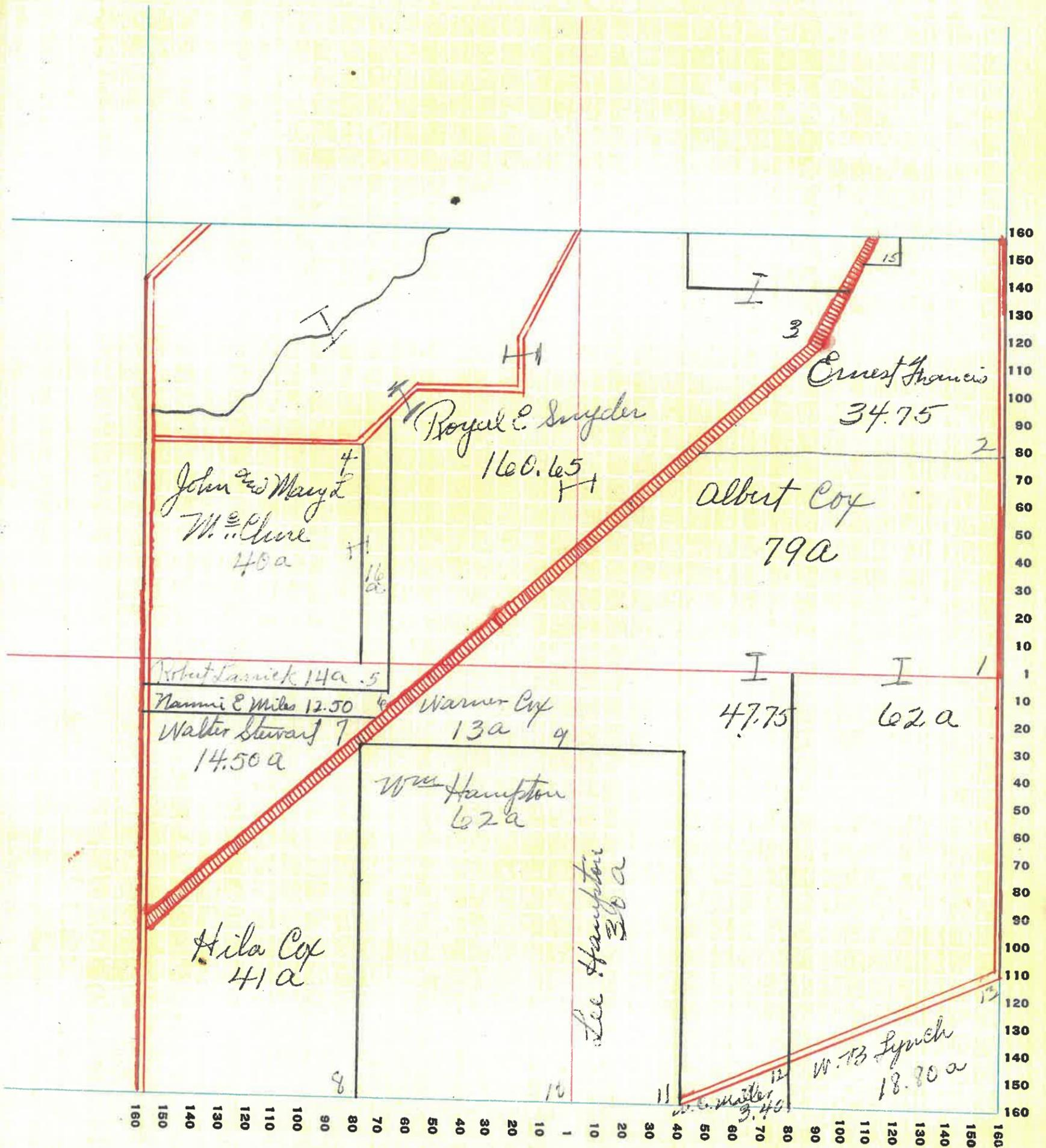
Assessor's Plat-Book for Franklin Township No. 19

NAMES OF OWNERS	Number on Plat	DESCRIPTION	Section	Township	Range	Acres	Hundredths	Value of Lands	Value of Improvements	Value of Lands and Improvements
Cox Albert	1	Pt NE ⁴ Jct	4	19	3	141				
			4	19	3	41	75	12375	1200	13575
Francis Ernest	2	P NE ⁴	4	19	3	34	75	2390	400	2790
Snyder Royal E	3	Pt N ²	4	19	3	160	659	360	1200	10560
Mrs. Chas John & Mary	4	W ² S ² NW ⁴ Pt NE NW ⁴	4	19	3	40		4480	100	4580
			4	19	3	160				
Larick Robert	5	Pt SW ⁴	4	19	3	14		700		700
Miles Nannie C	6	P SW ⁴	4	19	3	12	50	750	1000	1750
Stewart Walter	7	Pt W ² SW ⁴	4	19	3	14	50	865	800	1665
Cox Hilda	8	Pt W ² SW ⁴	4	19	3	41		2390	1000	3390
Cox Warner	9	Pt E ² SW ⁴	4	19	3	13		900		900
Hampton Wm	10	Pt SW ⁴	4	19	3	62		4960	900	5860
Hampton Lee	11	Jct	4	19	3	30		2400		2400
Miller W C	12	Pt W ² SE ⁴	4	19	3	3	40	240		240
Lynch W. B	13	Pt E ² SE ⁴	4	19	3	18		1440		1440
Jennings Alonzo	15	Pt N ² NE ⁴	4	19	3		25	10		10

SECTION No. 4

Congressional Township No. 19, R. 3

SCALE: Forty rods to an inch, or ten rods to a space, Congress Land, which is one mile square for a section.
Number of acres in this section, according to United States Survey, _____



MONTGOMERY COUNTY, INDIANA, 1928

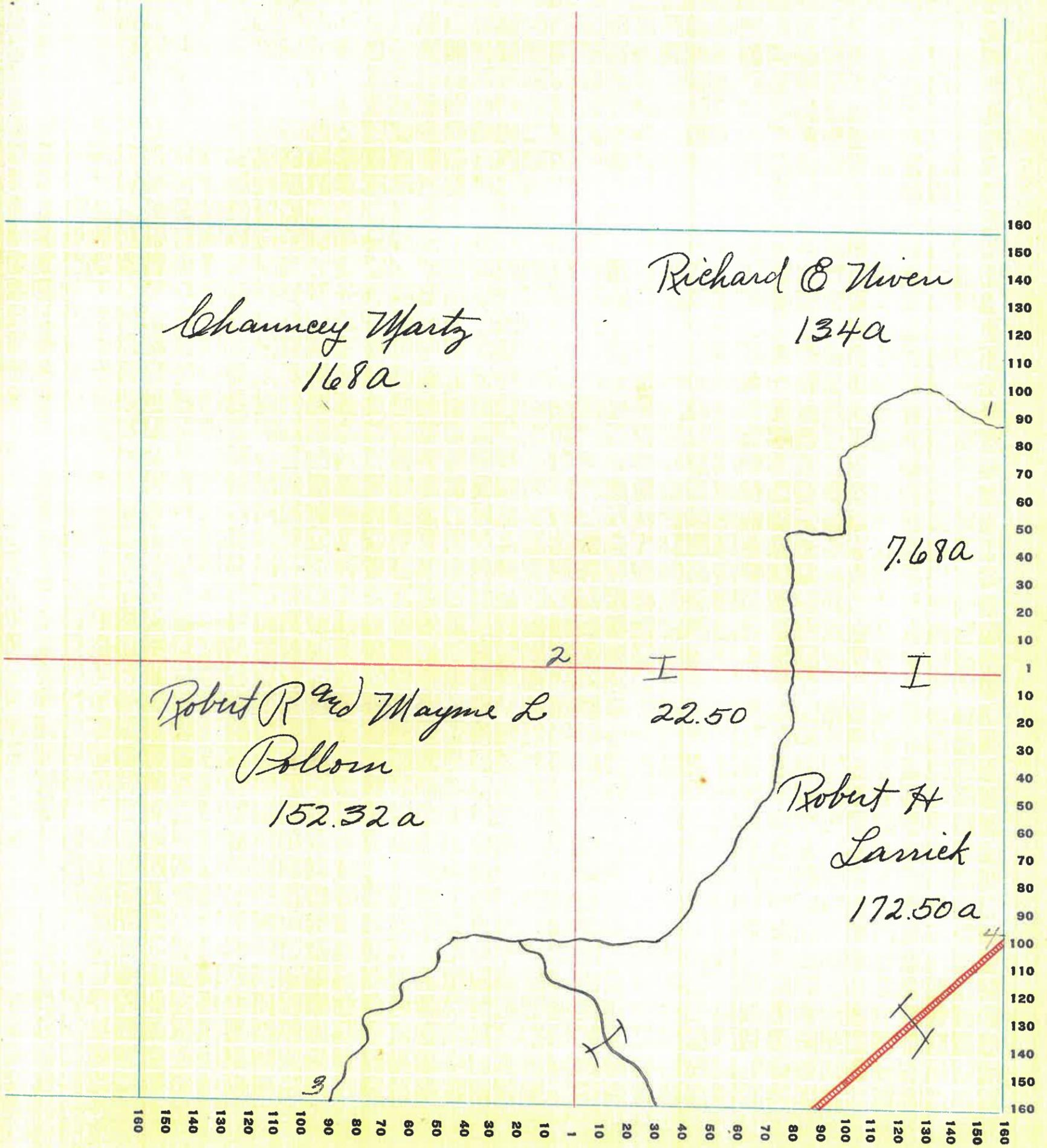
Assessor's Plat-Book for Franklin Township No: 19

NAMES OF OWNERS	Number on Plat	DESCRIPTION	Section	Township	Range	Acres	Hundredths	Value of Lands	Value of Improvements	Value of Lands and Improvements
Wiven Richard E	1	P ²	5	19	3	156	50	7900	700	8600
Wartz Chauncey	2	P ² NW ²	5	19	3	168		9080	600	9680
Pollock Robert R ^{ed} Wayne	3	P ⁴ SW ⁴	5	19	3	152	32	7050	1300	8350
Larrick Robert	4	P ² E ² P ⁴ SW ⁴	5	19	3	172	50 7 68	7200	1200	8400

SECTION No. 5

Congressional Township No. 19, R. 3

SCALE: Forty rods to an inch, or ten rods to a space, Congress Land, which is one mile square for a section.
Number of acres in this section, according to United States Survey, _____



MONTGOMERY COUNTY, INDIANA, 1928

Assessor's Plat-Book for Franklin Township No. 19

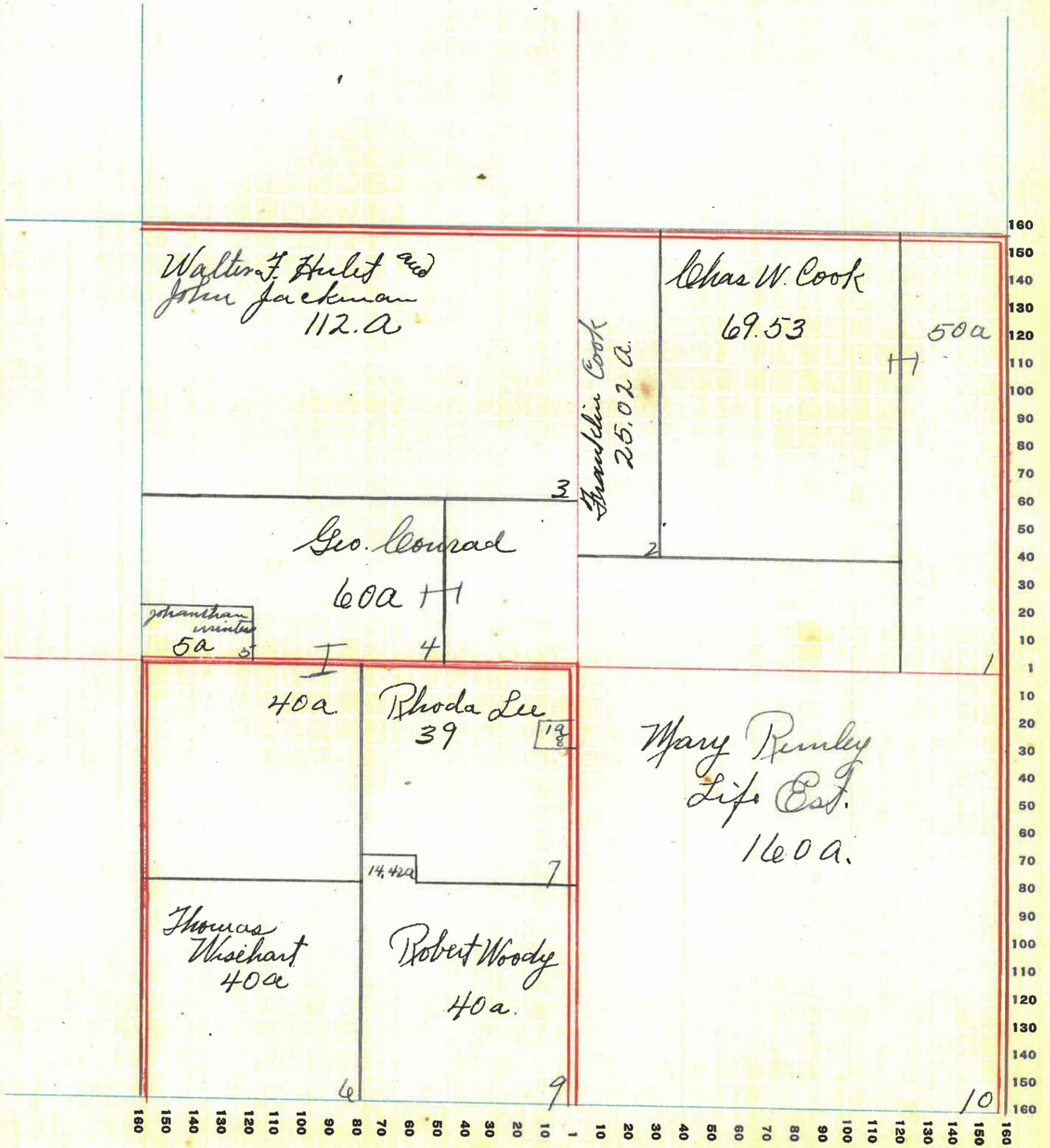
PT. MAPS 1916-20. PT. MAPS, IND.

NAMES OF OWNERS	Number on Plat	DESCRIPTION	Section	Township	Range	Acres	Hundredths	Value of Lands	Value of Improvements	Value of Lands and Improvements
Cook Chas. W.	1	Pt NE ⁴ pt E ² NE ⁴	6	19	3	69 53 50	57	1250	7000	7000
Cook Franklin	2	Pt NE ⁴	6	19	3	25 02	1375	1375	1375	1375
Hulet Walter F Jackman John	3	Pt NW ⁴	6	19	3	112	6800	1000	7800	7800
Conrad Geo.	4	Pt S ² Pt S ² NW ⁴	6	19	3	71 29	4000	1500	5500	5500
Winters Johanthan	5	Pt NW ⁴	6	19	3	5	250	250	250	250
Wisehart Thomas	6	SW ⁴ SW ⁴	6	19	3	40	2100	600	2700	2700
Lee Rhoda	7	Pt S ¹¹	6	19	3	39	1950	1950	1950	1950
Lee Newton	8	Pt NE ⁴ SW ⁴	6	19	3	1	50	50	50	50
Woody Robert	9	Pt SW ⁴	6	19	3	54 42	3150	300	3450	3450
Remley Mary Life Est	10	Pt E ²	6	19	3	188 35	1280	1200	12480	12480

SECTION No. 6

Congressional Township No. 19, R. 3

SCALE: Forty rods to an inch, or ten rods to a space, Congress Land, which is one mile square for a section.
Number of acres in this section, according to United States Survey, _____



MONTGOMERY COUNTY, INDIANA, 1928

Assessor's Plat-Book for Franklin Township No. 19

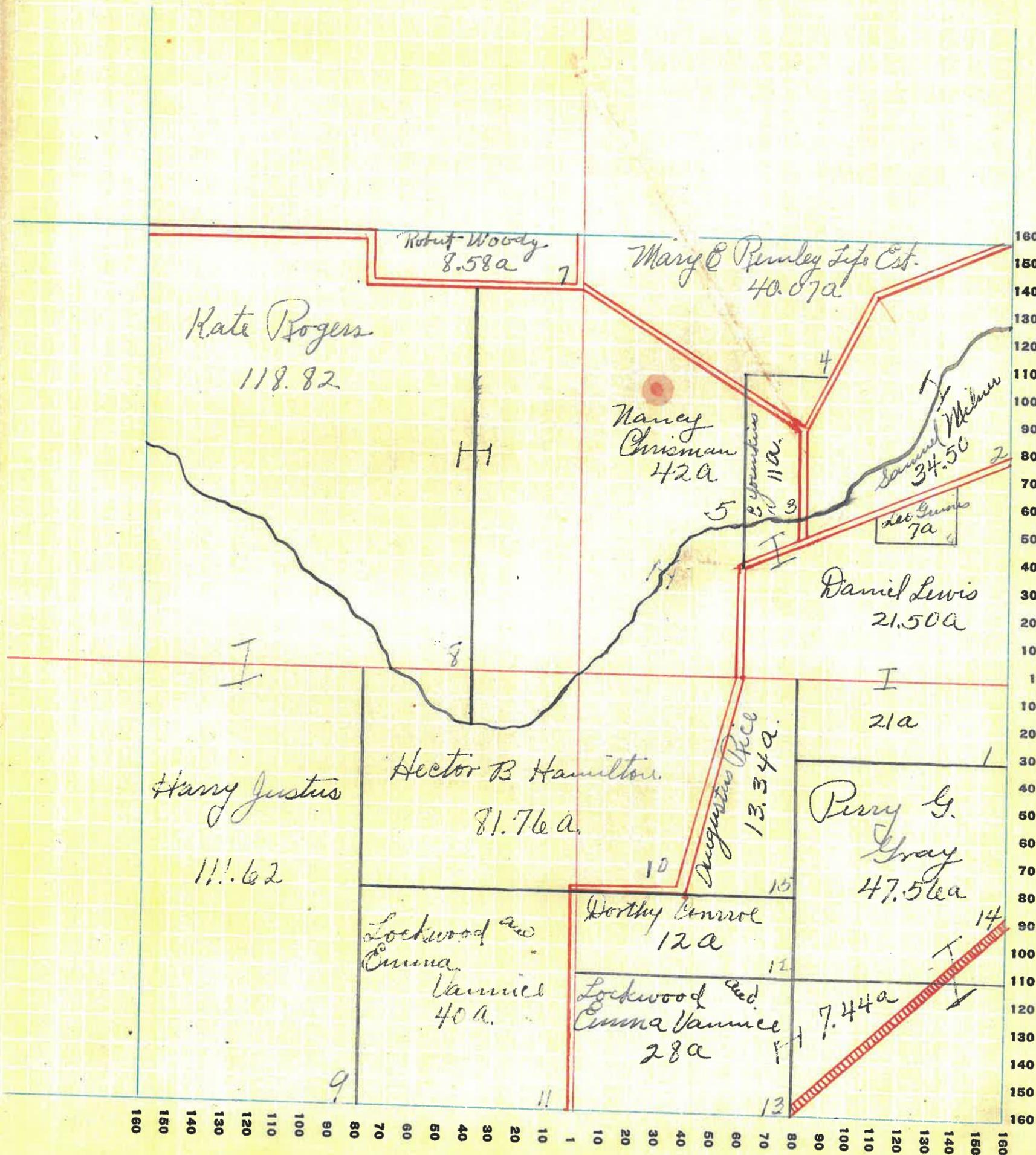
PT. WARREN PLS. CO. PT. WAYNE, IND.

NAMES OF OWNERS	Number on Plat	DESCRIPTION	Section	Township	Range	Acres	Hundredths	Value of Lands	Value of Improvements	Value of Lands and Improvements	
Lewis Daniel	1	Pt E ²	7	19	3	42	50	1060		1060	
Milner Samuel	2	Pt W ² NE ⁴	7	19	3	34	50	750	200	950	
Younkins A. C.	3	Pt NE ⁴	7	19	3	11		165		165	
Bunley Mary Life Est	4	Pt NE ⁴	7	19	3	40	07	2400		2400	
Abmsinan Nancy	5	Pt W ² NE ⁴	7	19	3	42		2620		2620	
Grimes Leo.	6	Pt E ² NE ⁴	7	19	3	7		175	1200	1375	
Woody Robert	7	Pt W ²	7	19	3	9		59	500	500	
Rogers Kate	8	Pt W ²	7	19	3	118	82	6990	700	7690	
Justus Harry	9	W ² SW ⁴	7	19	3	111	62	2800	200	3000	
^{known} Hamilton Hector	10	Pt E ²	7	19	3	81	76	2950	300	3250	
Vannice Lockwood & Emma	11	SE ⁴ SW ⁴	7	19	3	40		2400	300	2700	
Conroe Dorothy	12	Pt SW ⁴ SE ⁴	7	19	3	12		720	400	1100	
Vannice Lock & Emma	13	Pt SW ⁴ SE ⁴ Pt E ² SE ⁴	7	19	3	28		7	442100	500	2600
Gray Perry G	14	Pt SE ⁴	7	19	3	47	56	1660		1660	
Rice Augustus	15	Pt W ²	7	19	3	13	34	400	250	650	

SECTION No. 7

Congressional Township No. 19, R. 3

SCALE: Forty rods to an inch, or ten rods to a space, Congress Land, which is one mile square for a section.
Number of acres in this section, according to United States Survey, _____



MONTGOMERY COUNTY, INDIANA, 1928

Assessor's Plat-Book for Franklin Township No. 19

PT. WAHNE PLS. CO. FT. WAYNE, IND.

NAMES OF OWNERS	Number on Plat	DESCRIPTION	Section	Township	Range	Acres	Hundredths	Value of Lands	Value of Improvements	Value of Lands and Improvements
Greenlaw Cemetery Assn	1	Pt NE ⁴ Perkins add	8	19	3	4 15	300	900	1200	150
Vandagriff Virgil & Marya	2	Pt E ²	8	19	3	50	100		100	
Williams Cornelius & Luke	3	Pt E ² NE ⁴ Perkins 3 rd 4	8	19	3	2 73	240	500	740	100
Cain Roy & Eliza	4	Perkins					50	200	250	
Lanick Robert	5	Pt NE ⁴	8	19	3	15 58	1650		1050	
Cain Ross & Ira	6	Pt NW ⁴	8	19	3	4 50	300	150	450	
Spowder Seth & Mable	7	Pt E ² NW ⁴	8	19	3	7 50	560	700	1260	
Todd Jacob & Emma	8	Pt E ² NW ⁴	8	19	3	2 25	200	1500	1700	
Hom Laura	9	Pt NW ⁴	8	19	3	50	100	900	1000	
Hom Lewis & Wife	10	Pt NW ⁴	8	19	3	9 75	800	900	1700	
Marty Ashley & Mintie	11	Pt E ² NW ⁴	8	19	3	50	50	800	850	
Todd Jacob & Emma	12	Pt NW ⁴	8	19	3	34	50	200	250	
Lynch W. B.	13	Pt E ² NW ⁴	8	19	3	20	1600		1600	
Lewis Daniel & Mary	14	Pt W ² NW ⁴	8	19	3	65	5200	800	6000	
Gray Perry G	15	Pt SW ⁴	8	19	3	45	1800	800	2600	
Booker H	16	Pt W ² SW ⁴	8	19	3	15	600	100	700	
Russell E H	17	Pt S ² SW ⁴	8	19	3	75	60		60	
Breaks Melvina	18	Pt S ² SW ⁴	8	19	3	20	1200		1200	
Hayes W & Russell E. H	19	Pt E ² SW ⁴	8	19	3	29 75	2100	400	2500	
Gray Martha & Joseph	20	Pt E ² SW ⁴	8	19	3	14	980	250	1230	100
Perritt Chas F & Marya	21	Pt E ² SW ⁴	8	19	3	14 50	1020	250	1270	
Miller Sarah	22	Pt E ² SW ⁴	8	19	3	4	320		320	
Lampher Thoma Chauncey	23	Pt E ² SW ⁴ Pt SW ⁴	8	19	3	45	50	100	150	
Lovry Alice Sutton Emmet	24	Pt E ² SW ⁴	8	19	3	1 99	160	400	560	
Kimber Walter	25	Pt E SW ⁴	8	19	3	50	50	200	250	
Milner S F	26	Pt W ² SE ⁴	8	19	3	4 51	350	250	600	
Cain James O & Alice	27	Pt	8	19	3	2	160		160	
Huber Geo. & Grace	28	Pt W ² SE ⁴	8	19	3	4	320		320	
Hampton Samuel A	29	Pt S ²	8	19	3	33 75	2270	500	2770	
Lebles Hannah Etal	30	Pt SE ⁴	8	19	3	61 50	4760	800	5560	
Bowers A. H	31	E ² E ² SE ⁴	8	19	3	34 50	2760	1800	4560	
Lynch W. B.	32	P NW ⁴	8	19	3	12	300		300	

MONTGOMERY COUNTY, INDIANA, 1928

Assessor's Plat-Book for Franklin Township No. 19

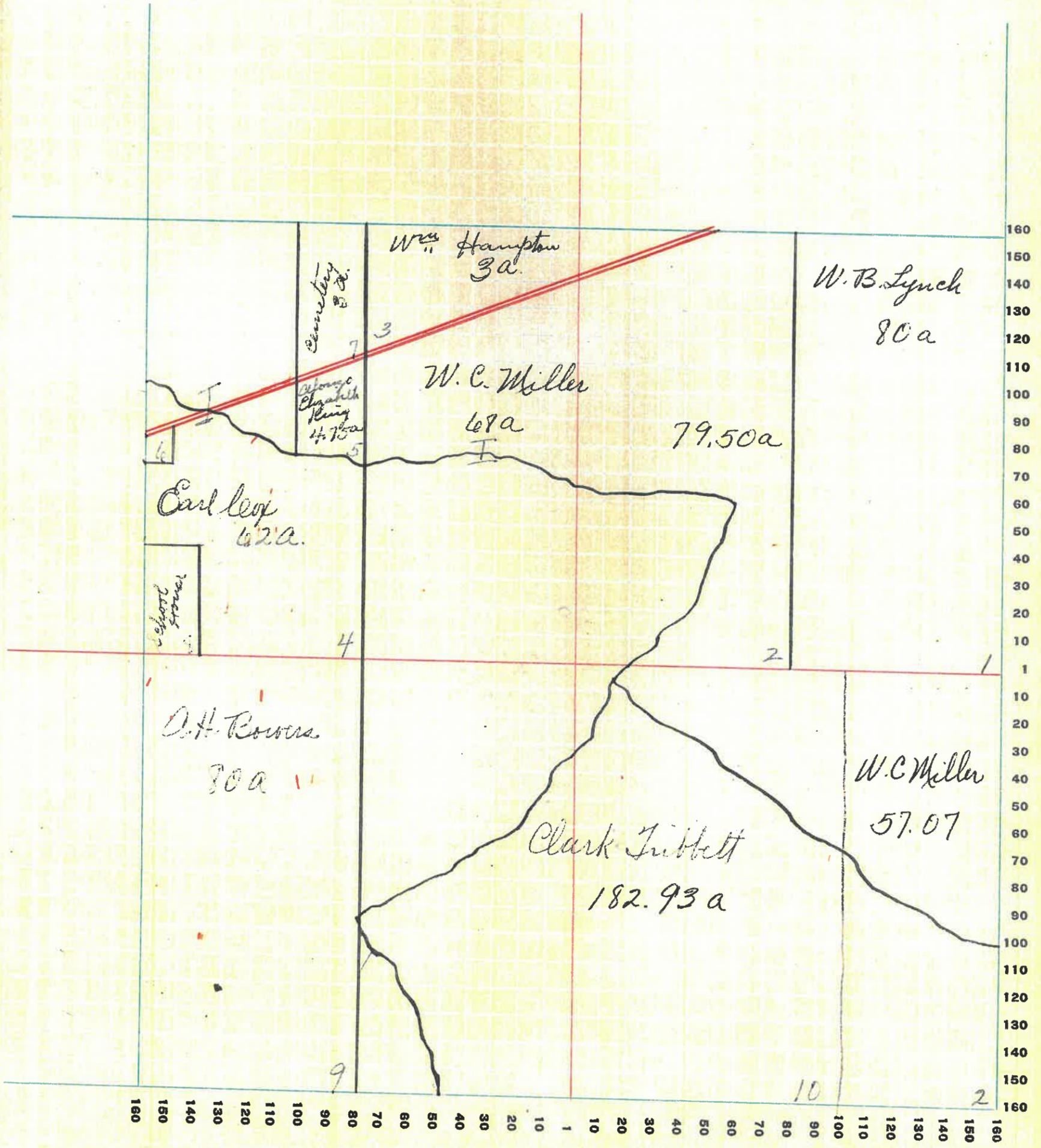
PT. WAYNE FIG. 00. PT. WAYNE, IND.

NAMES OF OWNERS	Number on Plat	DESCRIPTION	Section	Township	Range	Acres	Hundredths	Value of Lands	Value of Improvements	Value of Lands and Improvements
Lynch W. B.	1	Pt N ²	9	19	3	80		6400	1400	7800
Miller W. C.	2	Pt E ² NW ⁴	9	19	3	68		4760	1700	6460
		Pt W ² NE ⁴	9	19	3	79	50	5530		5530
		Pt E ² SE ⁴	9	19	3	57	07	3990		3990
Hampton W. M.	3	Pt E ² NW ⁴	9	19	3	9				
		Pt E ² NW ⁴				3		960		960
Cox Carl	4	Pt W ² NW ⁴	9	19	3	62		4960	1400	6360
King Alonzo & Elizabeth	5	Pt W ²	9	19	3	4	75	400	800	1200
Cox Albert	6	Pt S ² SW ⁴	9	19	3	1		80	1800	1880
Cemetery	7									
School House	8									
Bowen A. H.	9	W ² SW ⁴	9	19	3	80		5400		5400
Hubbitt Clark	10	Pt S ²	9	19	3	182	93	2800	1200	14000

SECTION No. 9

Congressional Township No. 19, R. 3

SCALE: Forty rods to an inch, or ten rods to a space, Congress Land, which is one mile square for a section.
Number of acres in this section, according to United States Survey, _____



MONTGOMERY COUNTY, INDIANA, 1928

Assessor's Plat-Book for Franklin Township No. 19

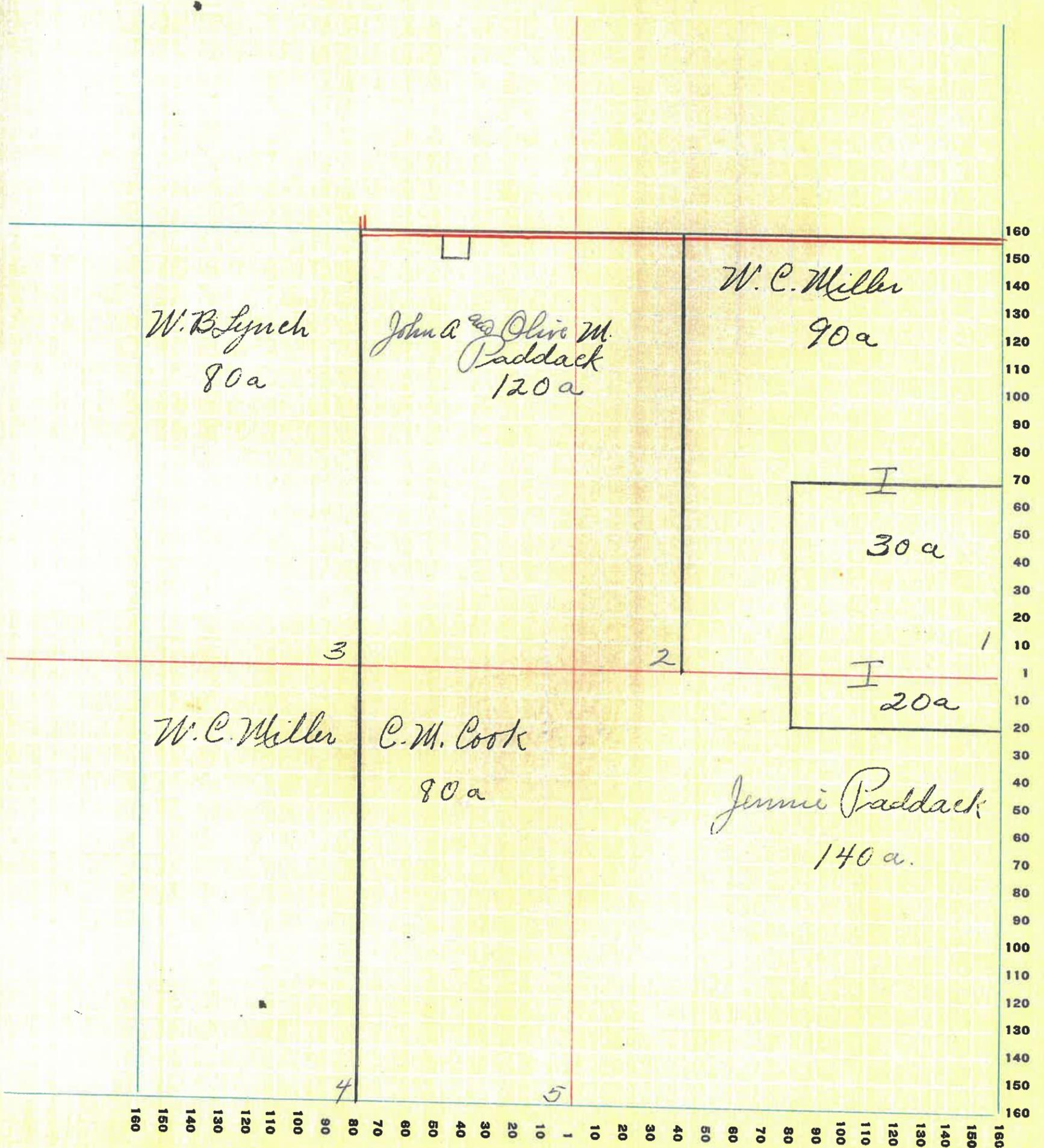
PLAT MAPS PUBLISHED BY THE STATE OF INDIANA

NAMES OF OWNERS	Number on Plat	DESCRIPTION	Section	Township	Range	Acres	Hundredths	Value of Lands	Value of Improvements	Value of Lands and Improvements
Miller W. C.	1	Pt NE ⁴ pt E ²	10	19	3	110 30		8200	200	8400
Paddack John ^{2d} Olive	2	Pt N ²	10	19	3	120		7600	1000	8600
Lynch W. B.	3	W ² NW ⁴	10	19	3	80		6400		6400
Miller W. C.	4	Pt W ² SW ⁴ W ² SW ⁴	10	19	3	60 20		6400		6400
Cook C. M.	5	W ² SW ⁴	10	19	3	80		6400		6400
Paddack Jennie	6	Pt SE ⁴	10	19	3	140		9800	1400	11200

SECTION No. 10

Congressional Township No. 19, R. 3

SCALE: Forty rods to an inch, or ten rods to a space, Congress Land, which is one mile square for a section.
Number of acres in this section, according to United States Survey, _____



MONTGOMERY COUNTY, INDIANA, 1928

Assessor's Plat-Book for Franklin

Township No. 19

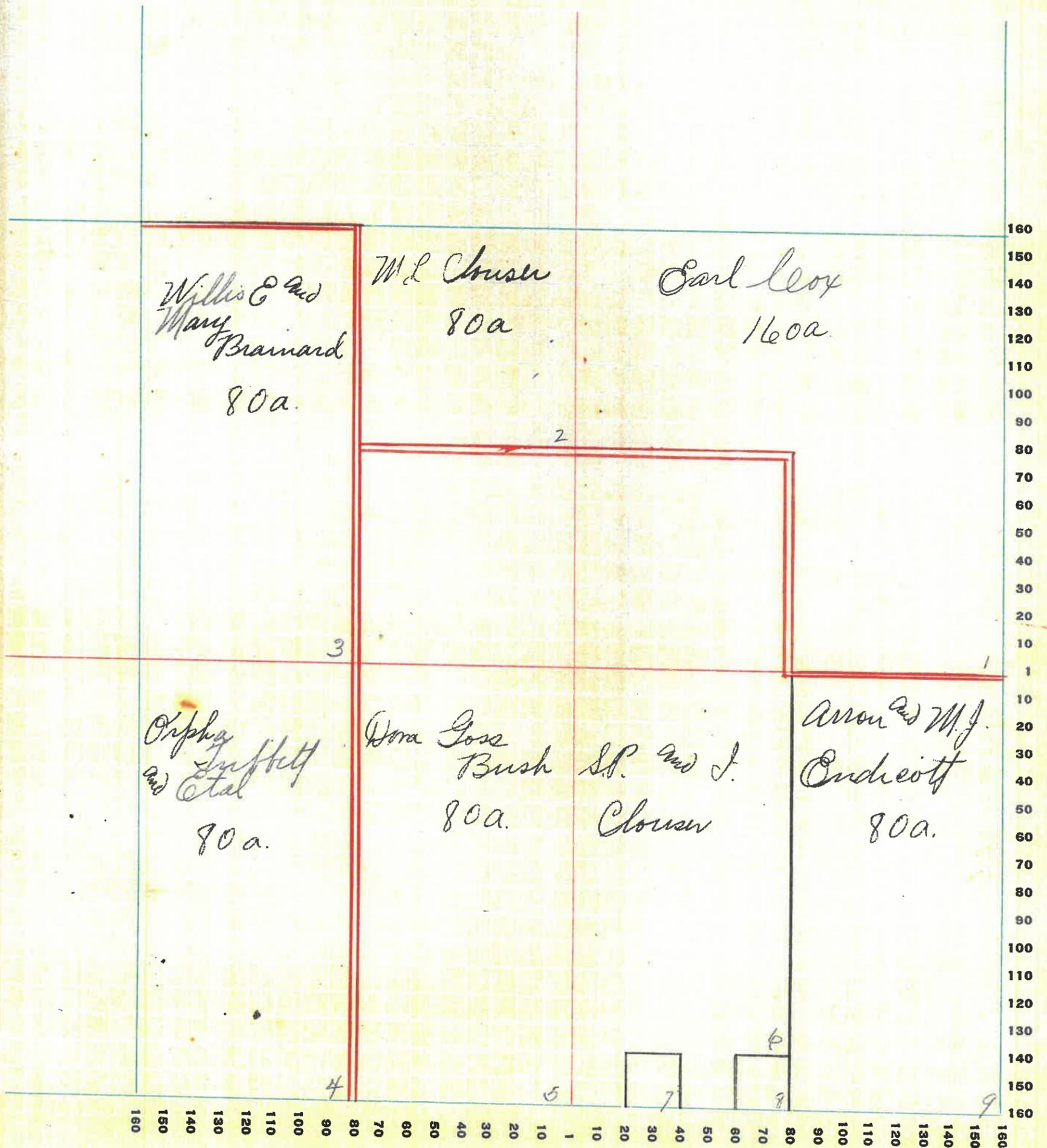
PT. WAYNE PLO. CO. PT. WAYNE, IND.

NAMES OF OWNERS	Number on Plat	DESCRIPTION	Section	Township	Range	Acres	Hundredths	Value of Lands	Value of Improvements	Value of Lands and Improvements
Cox Carl	1	Pt NE ⁴ pt E ² E ² NE ⁴	11	19	3	120		10400	1100	11500
Clouser M. L.	2	SE ⁴ NW ⁴ NE ⁴ NW ⁴	11	19	3	40		5600	500	6100
Brainard Williol and Mary	3	W ² NW ⁴	11	19	3	80		6100	1000	7100
Tribbett Orpha Etal	4	W ² SW ⁴	11	19	3	80		6400	900	7300
Bush Dora Gose	5	E ² SW ⁴	11	19	3	80		6400	900	7300
Clouser St. J. & L.	6	Pt W ² SE ⁴	11	19	3	76		7038.50	100	4000
Clouser Mae	7	Pt W ² SE ⁴	11	19	3	25		15		15
M ^{rs} Daniel W ^m A	8	Pt SE ⁴	11	19	3	3		180	100	330
Eudicott A. & Mary J	9	Pt SE ⁴	11	19	3	80		6100	700	6800

SECTION No. 11

Congressional Township No. 19, R. 3

SCALE: Forty rods to an inch, or ten rods to a space, Congress Land, which is one mile square for a section.
Number of acres in this section, according to United States Survey, _____



MONTGOMERY COUNTY, INDIANA, 1928

Assessor's Plat-Book for Franklin Township No. 19

PT. WAYNE MFG. CO. PT. WAYNE, IND.

NAMES OF OWNERS	Number on Plat	DESCRIPTION	Section	Township	Range	Acres	Hundredths	Value of Lands	Value of Improvements	Value of Lands and Improvements	
Bratton John N	1	E ² NE ⁴	12	19	3	80		4400	1000	5400	
Bratton John Emma	2	W ² NE ⁴	12	19	3	80		5600	800	6400	
Binford W ^m	3	E ² NW ⁴	12	19	3	80		5600		5600	
Foster Laura E	4	NW ⁴ NW ⁴	12	19	3	40		2400	500	2900	
Coltrane Sarah Ellen	5	SW ⁴ NW ⁴	12	19	3	40		2800	300	3100	
Caldwell John Frank	6	SW ² SW ⁴	12	19	3	52	66	3445	600	4050	
Paddock Frank	7	pt SW ⁴ pt SW ⁴	12	19	3	26		2320	80	400	2480
						1		80	100	180	
Needham Obed	8	E ² SW ⁴	12	19	3	80		5600	1200	6800	
Rice Orville	9	W ² SE ⁴	12	19	3	80		5600	900	6500	
Grimes John C.	10	E ² SE ⁴	12	19	3	80		6400	500	6900	


SECTION No. 12

Congressional Township No. 19, R. 3

SCALE: Forty rods to an inch, or ten rods to a space, Congress Land, which is one mile square for a section.
Number of acres in this section, according to United States Survey, _____

10 of
s and
roves
nts

10
20
30
40
50
60
70
80
90
100
110
120
130
140
150
160



MONTGOMERY COUNTY, INDIANA, 1928

Assessor's Plat-Book for Franklin Township No. 19

PT. WAYNE FIG. 05. PT. WAYNE, IND.

NAMES OF OWNERS	Number on Plat	DESCRIPTION	Section	Township	Range	Acres	Hundredths	Value of Lands	Value of Improvements	Value of Lands and Improvements
Fletcher Walter	1	E ² NE ⁴ NE ⁴ SE ⁴	13	19	3	80		9200	1200	10400
Needham Josephus	2	W ² NE ⁴	13	19	3	80		6400	1200	7600
Needham Sylvester	3	E ² NW ⁴	13	19	3	80		6400	800	7200
Dick Alfred & Emma	4	W ² NW ⁴	13	19	3	80		6000	1000	7000
Stuckey Wallace	5	Pt NW ⁴ SW ⁴	13	19	3	40		3200	1000	4200
Brown W ^m	6	SW ⁴ SW ⁴	13	19	3	40		3000	600	3600
Hammigan Samuel	7	Pt E ² SW ⁴	13	19	3	40		3200	700	3900
Brown Granville	8	Pt S ² SW ⁴	13	19	3	40		3200	700	3900
Coy W ^m	9	W ² SE ⁴	13	19	3	80		6400	1000	7400
Hitch Fred	10	SE ⁴ SE ⁴	13	19	3	40		3000	700	3700

MONTGOMERY COUNTY, INDIANA, 1928

Assessor's Plat-Book for Franklin Township No. 19


PT. WARD PLS. CO. FT. WAYNE, IND.

NAMES OF OWNERS	Number on Plat	DESCRIPTION	Section	Township	Range	Acres	Hundredths	Value of Lands	Value of Improvements	Value of Lands and Improvements
Flamingam Oliver & Et Al	1	Pt NE ⁴	14	19	3	140	11200	1700	12700	
Vannice J. Maurice &	2	Pt N ²	14	19	3	80	5600	400	6000	
Booker Joseph G	3	Pt W ²	14	19	3	90	6300	500	6800	
Flamingam Forest & Mary E	4	W ² NW ⁴	14	19	3	80	5600	1200	6800	
Paddock Jennie	5	NW ⁴ SW ⁴	14	19	3	40	2800		2800	
Kneettle John & Sarah	6	SW ⁴ SW ⁴	14	19	3	40	3200		3200	
Booker Geo. A & Ella	7	Pt E ² SW ⁴	14	19	3	16.50	1150	400	1550	
Flamingam Oliver Fred & Sarah E	8	Pt E ² SW ⁴	14	19	3	53.50	4280	900	5180	
Flamingam William J & Jasper N	9	S ² SE ⁴	14	19	3	80	6000		6000	
Stuckey Wallace	10	Pt E ² SE ⁴	14	19	3	20	1400		1400	

SECTION No. 14

Congressional Township No. 19, R. 3

SCALE: Forty rods to an inch, or ten rods to a space, Congress Land, which is one mile square for a section.
 Number of acres in this section, according to United States Survey, _____



MONTGOMERY COUNTY, INDIANA, 1928

Assessor's Plat-Book for Franklin Township No. 19


PT. WAYNE PLS. CO. PT. WAYNE, IND.

NAMES OF OWNERS	Number on Plat	DESCRIPTION	Section	Township	Range	Acres	Hundredths	Value of Lands	Value of Improvements	Value of Lands and Improvements
Paddock James	1	Pt E ²	1519	3	100	7000	1000	8000		
Boltram Roy ^W Sarah	2	W ² NE ⁴	1519	3	80	6000	1000	7000		
Cook C. M.	3	NW ⁴	1519	3	160	10400	1200	11600		
Buchanan James J.	4	W ² SW ⁴	1519	3	80	5200	300	5500		
Miller W. C.	5	Pt S ²	1519	3	160	9600	600	10200		
Knettle John ^W Sarah	6	Pt E ² SE ⁴	1519	3	60	3900		3900		

SECTION No. 15

Congressional Township No. 19, R. 3

SCALE: Forty rods to an inch, or ten rods to a space, Congress Land, which is one mile square for a section.
Number of acres in this section, according to United States Survey, _____



MONTGOMERY COUNTY, INDIANA, 1928

Assessor's Plat-Book for Franklin Township No. 19


PT. WAYNE PLO; CO. PT. WAYNE, IND.

NAMES OF OWNERS	Number on Plat	DESCRIPTION	Section	Township	Range	Acres	Hundredths	Value of Lands	Value of Improvements	Value of Lands and Improvements
Cook C. M.	1	PT N ²	16	19	3	160		12000	800	12800
Miller W. C.	2	NW ⁴	16	19	3	160		11200	800	12000
Kelly Fred & Lenora G.	3	W ² SW ⁴	16	19	3	80		6400	900	7300
Vannice W. C.	4	W ² S ² SW ⁴	16	19	3	40		3200		3200
Vannice Everett B.	5	E ² E ² SW ⁴	16	19	3	40		3200		3200
Buchanan James F.	6	SE ⁴	16	19	3	160		11130	870	12000

SECTION No. 16

Congressional Township No. 19, R. 3

SCALE: Forty rods to an inch, or ten rods to a space, Congress Land, which is one mile square for a section.
Number of acres in this section, according to United States Survey, _____



MONTGOMERY COUNTY, INDIANA, 1928

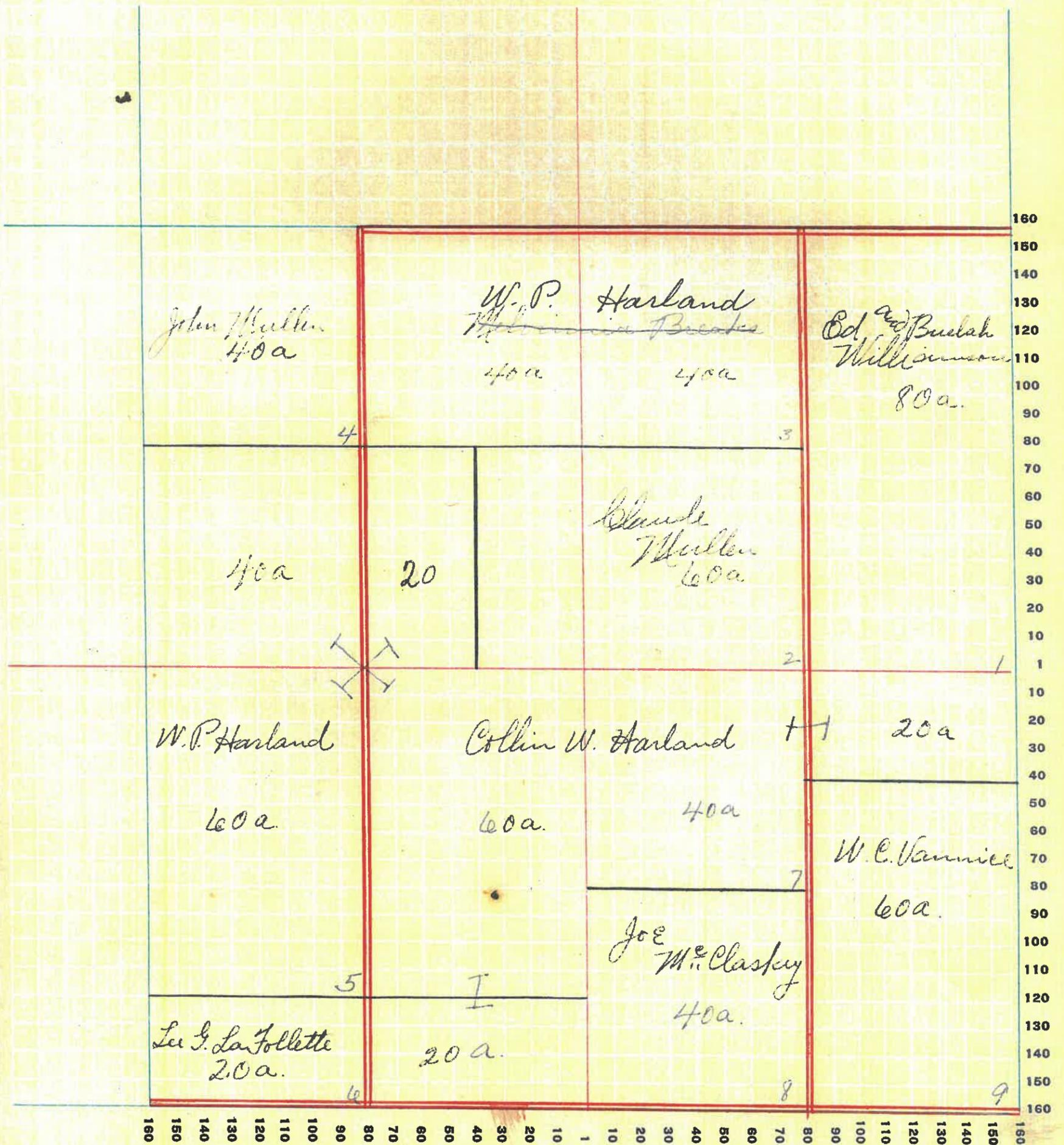
Assessor's Plat-Book for Franklin Township No. 19

NAMES OF OWNERS	Number on Plat	DESCRIPTION	Section	Township	Range	Acres	Hundredths	Value of Lands	Value of Improvements	Value of Lands and Improvements
Williamson Ed. B. Bush	1	E ² NE ⁴	17	19	3	80		6400	800	7200
Mullen Claude	2	pt N ²	17	19	3	60		4800	900	5700
Brake Melvinia Harland W. P.	3	pt W ² NW ⁴ NW ⁴ NE ²	17	19	3	40		4000	800	4800
Mullen John	4	NW ⁴ NW ⁴	17	19	3	40		2000	400	2400
Harland W. P.	5	pt	17	19	3	80	20	4800	600	5400
LaFollette Lee G.	6		17	19	3	20		1600	800	2400
Harland Collin W.	7	N ² NE ⁴ SE ⁴ pt E ² SW ⁴ pt pt W ² SW ⁴	17	19	3	20		1400		1400
			17	19	3	20		1600		1600
			17	19	3	40		2800	500	3300
			17	19	3	100		6500		6500
M ^{rs} Chaskey Joe	8	SW ⁴ SE ⁴	17	19	3	40		3200	500	3700
Vannice W. C.	9	pt SE ² SE ⁴ pt S ² NE ⁴	17	19	3					
			17	19	3	60		4800	1400	6200

SECTION No. 17

Congressional Township No. 19, R. 3

SCALE: Forty rods to an inch, or ten rods to a space, Congress Land, which is one mile square for a section.
Number of acres in this section, according to United States Survey, _____



MONTGOMERY COUNTY, INDIANA, 1928

Assessor's Plat-Book for Franklin Township No. 19

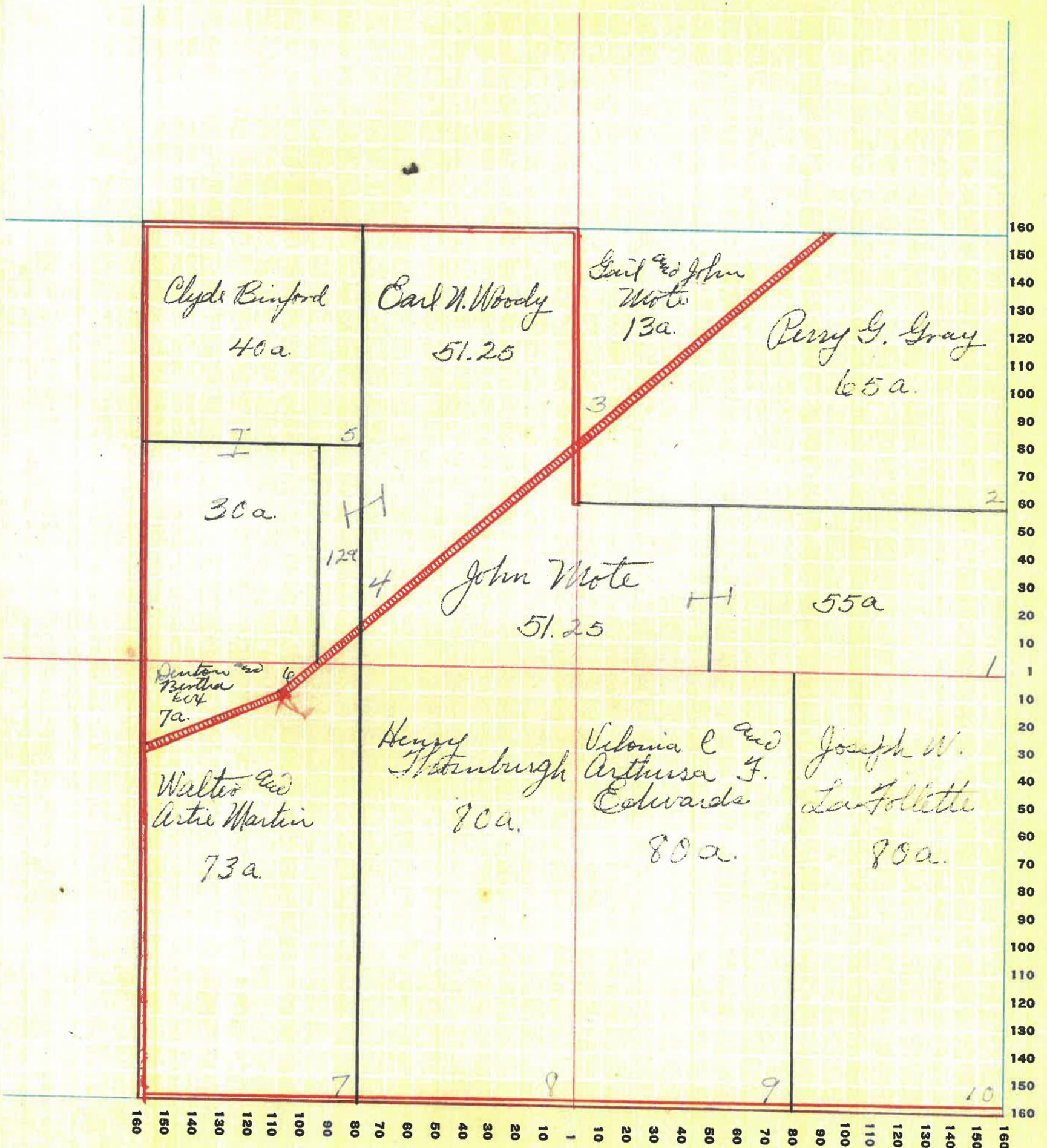
PT. WAYNE PLS. CO. PT. WAYNE, IND.

NAMES OF OWNERS	Number on Plat	DESCRIPTION	Section	Township	Range	Acres	Hundredths	Value of Lands	Value of Improvements	Value of Lands and Improvements
John Mote	1	Pt NW ⁴ Pt NE ⁴	18	19	3	51	25	5610	700	6310
Gray Perry G	2	T NE ⁴	18	19	3	65		2600		2600
Mote John & Gail	3	Pt NE ⁴	18	19	3	13		845		845
Woody Carl W	4	Pt E ² NW ⁴ Pt NW ⁴	18	19	3	51	25	3760	490	4250
Benford Clyde	5	W ² NW ⁴ Pt W ² NW ⁴	18	19	3	40		3850	800	4650
Cof Denton & Bertha	6	Pt W ²	18	19	3	7		490	400	890
Martin Walter & Anita	7	Pt W ² SW ⁴	18	19	3	73		5110	150	5260
Thornburgh Henry	8	Pt SW ⁴	18	19	3	80		5200	1200	6400
Edwards Velona & Arthur	9	W ² SE ⁴	18	19	3	80		5600	900	6500
La Follette Joseph W	10	Pt E ² SE ⁴	18	19	3	80		6400	800	7200

SECTION No. 18

Congressional Township No. 19, R. 3

SCALE: Forty rods to an inch, or ten rods to a space, Congress Land, which is one mile square for a section.
Number of acres in this section, according to United States Survey, _____



MONTGOMERY COUNTY, INDIANA, 1928

Assessor's Plat-Book for Franklin Township No. 19

PT. WAYNE PTO. CO. PT. WAYNE, IND.

NAMES OF OWNERS	Number on Plat	DESCRIPTION	Section	Township	Range	Acres	Hundredths	Value of Lands	Value of Improvements	Value of Lands and Improvements
Francis Herman	1	E ² NE ⁴	19	19	3	80		5600	700	6300
Weller John	2	Pt E ²	19	19	3	100		6000	800	6800
Thornburgh Henry	3	E ² NW ⁴	19	19	3	80				
		E ² SW ⁴	19	19	3	80		11200		11200
Hummel Chas ^{Pro} Julia	4	W ² W ² NW ⁴	19	19	3	40		2400	600	3000
Loback Stella	5	Pt S ² NW ⁴	19	19	3	42	50	2550		2550
Catterlin Walter L	6	W ² SE ⁴	19	19	3	80		5200	1200	6400
Lee Elizabeth M	7	Pt W ² SE ⁴	19	19	3	60		3900		3900
Corrie James C	8	E ² SE ⁴	19	19	3	80		5600	800	6400

MONTGOMERY COUNTY, INDIANA, 1928

Assessor's Plat-Book for Franklin

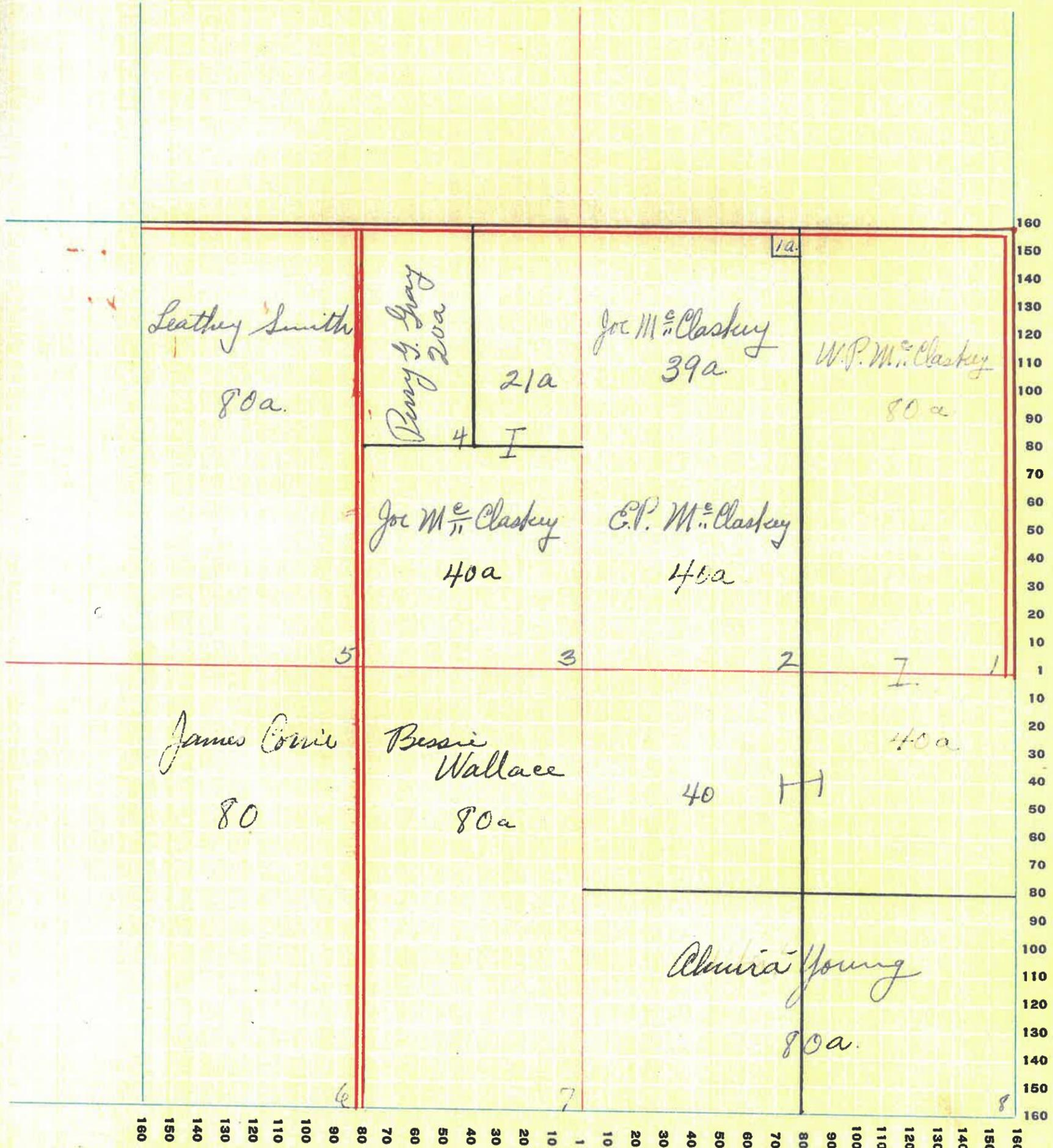
Township No. 19

NAMES OF OWNERS	Number on Plat	DESCRIPTION	Section	Township	Range	Acres	Hundredths	Value of Lands	Value of Improvements	Value of Lands and Improvements
M ^{rs} Clasky W. P.	1	E ² NE ⁴	2019	3	80	5600	1000	6600		
		N ² SE ⁴	2019	3	80	5600	300	5900		
M ^{rs} Clasky C. P.	2	Pt N ²	2019	3	40	3200		3200		
M ^{rs} Clasky Joe	3	Pt W ² NE ⁴	2019	3	39	3120	200	3320		
		SE ⁴ NW ⁴	2019	3	40					
		Pt N ²	2019	3	21	4800		4800		
Gray Perry G	4	Pt NE ⁴ NW ⁴	2019	3	20	1200	300	1500		
Smith Leathery	5	Pt NW ⁴	2019	3	80	5200		5200		
Cornie James E	6	W ² SW ⁴	2019	3	80	6400		6400		
Wallace Bessie M	7	E ² SW ⁴	2019	3	80	5200	900	6100		
Young Almira	8	S ² SE ⁴	2019	3	80	5600		5600		

SECTION No. 20

Congressional Township No. 19, R. 3

SCALE: Forty rods to an inch, or ten rods to a space, Congress Land, which is one mile square for a section.
Number of acres in this section, according to United States Survey, _____



40

MONTGOMERY COUNTY, INDIANA, 1928

Assessor's Plat-Book for Franklin Township No. 19

PT. WAYNE REG. CO. PT. WAYNE, IND.

NAMES OF OWNERS	Number on Plat	DESCRIPTION	Section	Township	Range	Acres	Hundredths	Value of Lands	Value of Improvements	Value of Lands and Improvements
Mullen Claude S	1	Pt NE ⁴ Pt NE ⁴	21	19	3	99	34	11900	800	12700
			21	19	3	60				
McDaniel Henry	2	NW ⁴	21	19	3	160		9600	900	10500
Biddle Lawson	3	Pt SW ⁴ Pt SE ⁴	21	19	3	20				
			21	19	3	60		5200	700	5900
Young Almira	4	Pt W ²	21	19	3	47		3055	1500	4555
Pickering M.E. Lef Est	5	Pt W ²	21	19	3	8		640		640
Pickering Rose	6	SE ⁴ SW ⁴ Pt SW ⁴ SE ⁴	21	19	3	40	50			
						14		4050	900	4950
Trinkle John H	7	Pt SE ⁴	21	19	3	86	30	6020	600	6620
Vannice Fern Young	8	Pt SW ⁴	21	19	3	44	50	2900	500	3400

MONTGOMERY COUNTY, INDIANA, 1928

Assessor's Plat-Book for Franklin

Township No. 19

PT. WAYNE PLO. CO. PT. WAYNE, IND.

NAMES OF OWNERS	Number on Plat	DESCRIPTION	Section	Township	Range	Acres	Hundredths	Value of Lands	Value of Improvements	Value of Lands and Improvements
Knott John & Sarah	1	Pt E ² 7/8 E ⁴	22	19	3	80		6400	800	7200
Stewart Herman	2	Pt NE ⁴	22	19	3	120		8400	900	9300
King Alonzo & E	3	Pt NW ⁴	22	19	3	120		8400	800	9200
Stewart Adda A.	4	Pt SW ⁴	22	19	3	80		5600	500	6100
Lynch Sallie	5	Pt SE ⁴ Pt SW ⁴	22	19	3	90 80		10600	1200	11800
Miller W. C.	4	Pt S ² SE ⁴	22	19	3	28	70	1740		1740
Nicey Helen	7	Pt E ² SE ⁴	22	19	3	51	30	3315		3315


SECTION No. 22

Congressional Township No. 19, R. 3

SCALE: Forty rods to an inch, or ten rods to a space, Congress Land, which is one mile square for a section.
Number of acres in this section, according to United States Survey, _____

line of
dis and
provements

0
10
20
30
40
50



160
150
140
130
120
110
100
90
80
70
60
50
40
30
20
10
1
10
20
30
40
50
60
70
80
90
100
110
120
130
140
150
160

MONTGOMERY COUNTY, INDIANA, 1928

Assessor's Plat-Book for Franklin Township No. 19

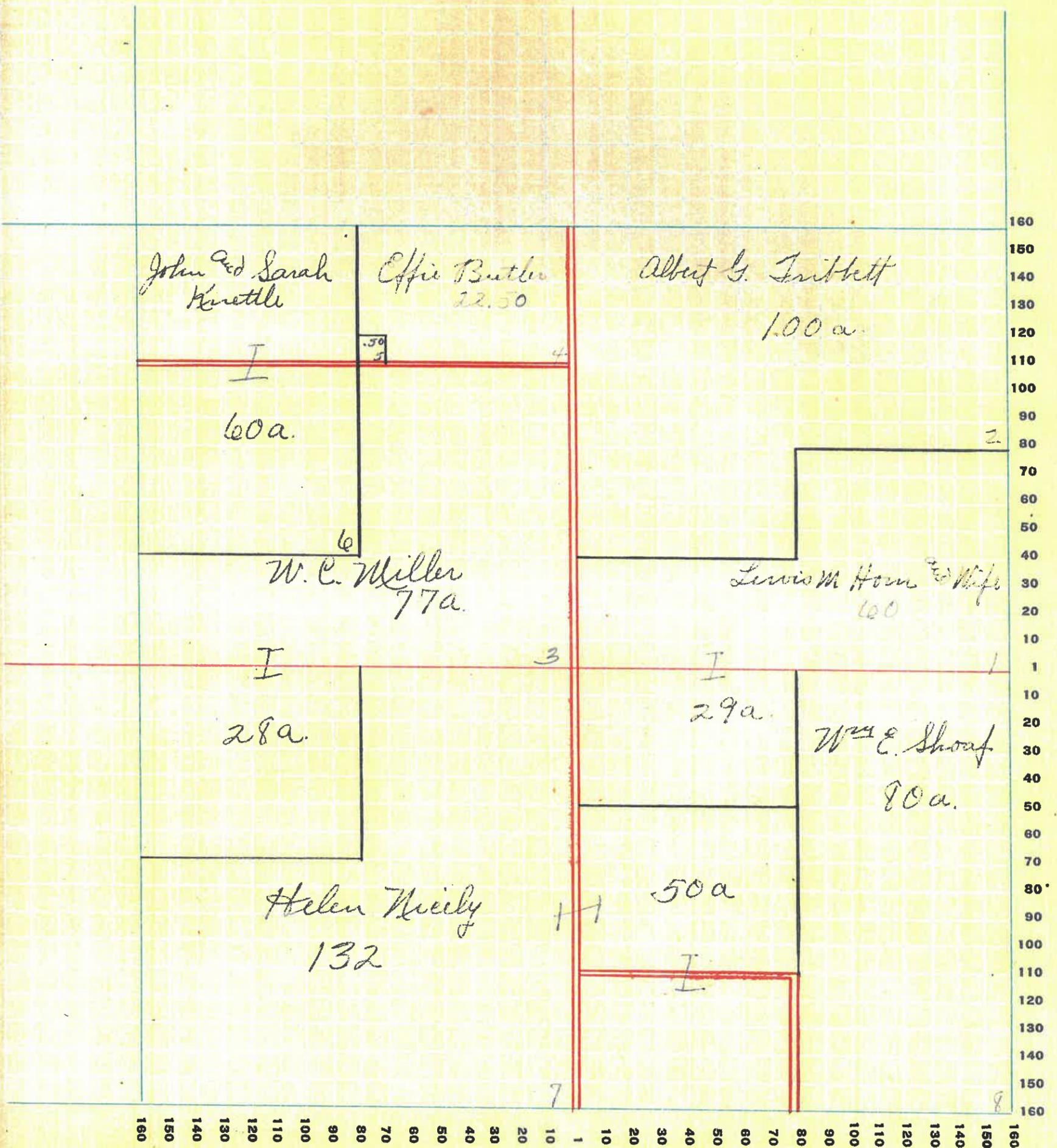
PT. WAYNE FIG. CO. FT. WAYNE, IND.

NAMES OF OWNERS	Number on Plat	DESCRIPTION	Section	Township	Range	Acres	Hundredths	Value of Lands	Value of Improvements	Value of Lands and Improvements
Horn Lewis ^{and} Wife	1	SE ² NE ⁴ S ² W ² NW ⁴ Pt SE ⁴	23	19	3	40 20 29		6230	770	7000
Trubbett Albert G.	2	Pt NE ⁴	23	19	3	100		7000	1200	1200
Miller W. C.	3	Pt W ²	23	19	3	105		6800	800	7600
Butler Effie	4	Pt E ² NW ⁴	23	19	3	2250	1440	400		1840
Butler L. R.	5	Pt NW ⁴	23	19	3		50	35		35
Knittle John ^{&} Sarah	6	Pt NW ⁴	23	19	3	60		4500		4500
Nicely Helen	7	Pt W ² Pt E ²	23	19	3	132 50		11300	1100	12400
Shoaf Wm E	8	E ² SE ⁴	23	19	3	80		5600	800	6400

SECTION No. 23

Congressional Township No. 19, R. 3

SCALE: Forty rods to an inch, or ten rods to a space, Congress Land, which is one mile square for a section.
Number of acres in this section, according to United States Survey, _____



MONTGOMERY COUNTY, INDIANA, 1928

Assessor's Plat-Book for Franklin Township No. 19

PT. WAVER PLG. CO. FT. WAYNE, IND.

NAMES OF OWNERS	Number on Plat	DESCRIPTION	Section	Township	Range	Acres	Hundredths	Value of Lands	Value of Improvements	Value of Lands and Improvements
La Follette Thos W	1	E ² NE ⁴	24	19	3	80		5600	1000	6600
Ford Phere E	2	W ² NE ⁴	24	19	3	80		5600	900	6500
Booker Luther	3	E ² NW ⁴	24	19	3	80		5600	1400	7000
Reek Alfred	4	W ² NW ⁴	24	19	3	80		5600	900	6500
Shoaf Wm E	5	Pt NW ⁴ SW ⁴	24	19	3	40		2800		2800
Jewell George and Cora	6	SW ⁴ SW ⁴	24	19	3	40		2800		2800
Booker Adella	7	E ² SW ⁴	24	19	3	80		6400	400	6800
Edwards Wood and Mary	8	Pt NW ⁴ SE ⁴	24	19	3	40		3200	1200	4400
Edwards Wood	9	NE ⁴ SE ⁴ Pt N ² S ² SE ⁴	24	19	3	40				
						20		4800		4800
Lough Orville	10	Pt S ² SE ⁴	24	19	3	60		4800	1000	5800

MONTGOMERY COUNTY, INDIANA, 1928

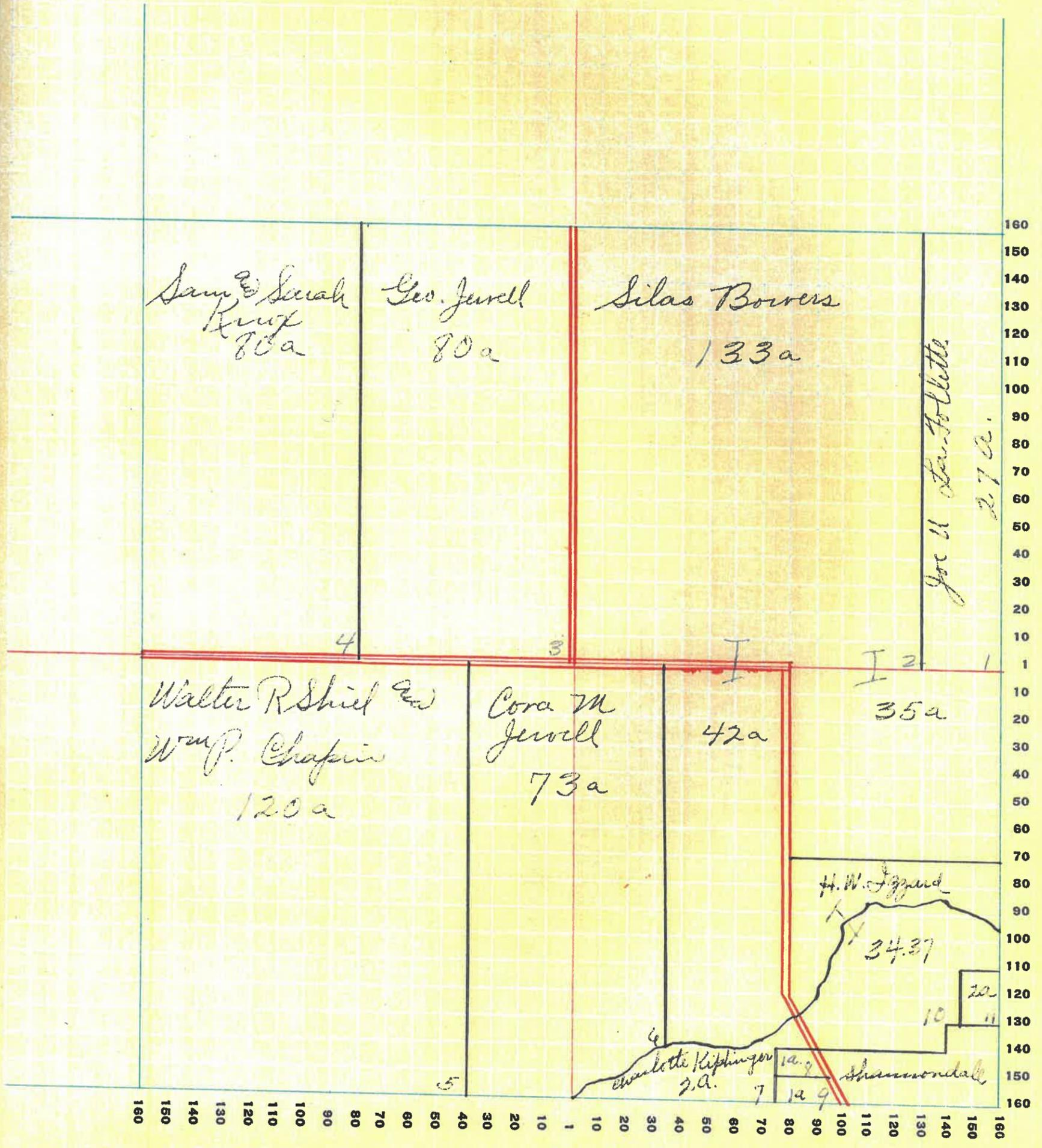
Assessor's Plat-Book for Franklin Township No. 19

NAMES OF OWNERS	Number on Plat	DESCRIPTION	Section	Township	Range	Acres	Hundredths	Value of Lands	Value of Improvements	Value of Lands and Improvements
LaFollette Joe W.	1	Pt NE ⁴	25	19	3	27	1600	600	2200	
Boiras Silas	2	P E H.	25	19	3	210	15750	1000	16750	
Jewell George	3	Pt NW ⁴	25	19	3	80	6000	1200	7200	
Knox Sam & Sarah	4	W ² NW ⁴	25	19	3	80	6000	1000	7000	
Shiel Walter R ^{and} Chapin W ^{and} P.	5	Pt SW ⁴	25	19	3	120	9000	500	9500	
Jewell Cora	6	Pt S ²	25	19	3	73	5400	1000	6400	
Kiplinger Charlotte	7	Pt W ² SE ⁴	25	19	3	2	100		100	
Shamondale Telephone Co.	8	Pt SE ⁴	25	19	3		96	75	250	325
Shaver Joe	9	Pt E ² SE ⁴	25	19	3	1	80	900	980	
Fyggard Hugh W	10	Pt E ² SE ⁴	25	19	3	34	37	2150		2150
Jones Ira E	11	Pt E ²	25	19	3	2	160		160	

SECTION No. 25

Congressional Township No. 19, R. 3

SCALE: Forty rods to an inch, or ten rods to a space, Congress Land, which is one mile square for a section.
 Number of acres in this section, according to United States Survey, _____



MONTGOMERY COUNTY, INDIANA, 1928

Assessor's Plat-Book for Franklin Township No. 19


PT. WAYNE PLO. CO. FT. WAYNE, IND.

NAMES OF OWNERS	Number on Plat	DESCRIPTION	Section	Township	Range	Acres	Hundredths	Value of Lands	Value of Improvements	Value of Lands and Improvements
' Lough Ben. ^W Cville	1	E ² N E ⁴	26	19	3	80	6000	1200	7200	
' Mount Lyda ^E Jennie	2	Pt N ²	26	19	3	120	9000	1000	10000	
' Butler Hallie	3	Pt SW ⁴	26	19	3	120	9000		9000	
' LaFollette James ^E & ^W Mary E	4	Pt SE ⁴	26	19	3	101	5050		5050	
' Shaver S. H.	5	Pt N ² SW ⁴	26	19	3	5	50	375		375
' Couser Martha	6	Pt S ²	26	19	3	133	50	10500	500	11000
' Shil Walter Chapin W. M. P.	7	E ² S E ⁴	26	19	3	80	6400	1500	7900	

SECTION No. 26

Congressional Township No. 19, R. 3

SCALE: Forty rods to an inch, or ten rods to a space, Congress Land, which is one mile square for a section.
Number of acres in this section, according to United States Survey, _____



MONTGOMERY COUNTY, INDIANA, 1928

Assessor's Plat-Book for Franklin Township No. 19

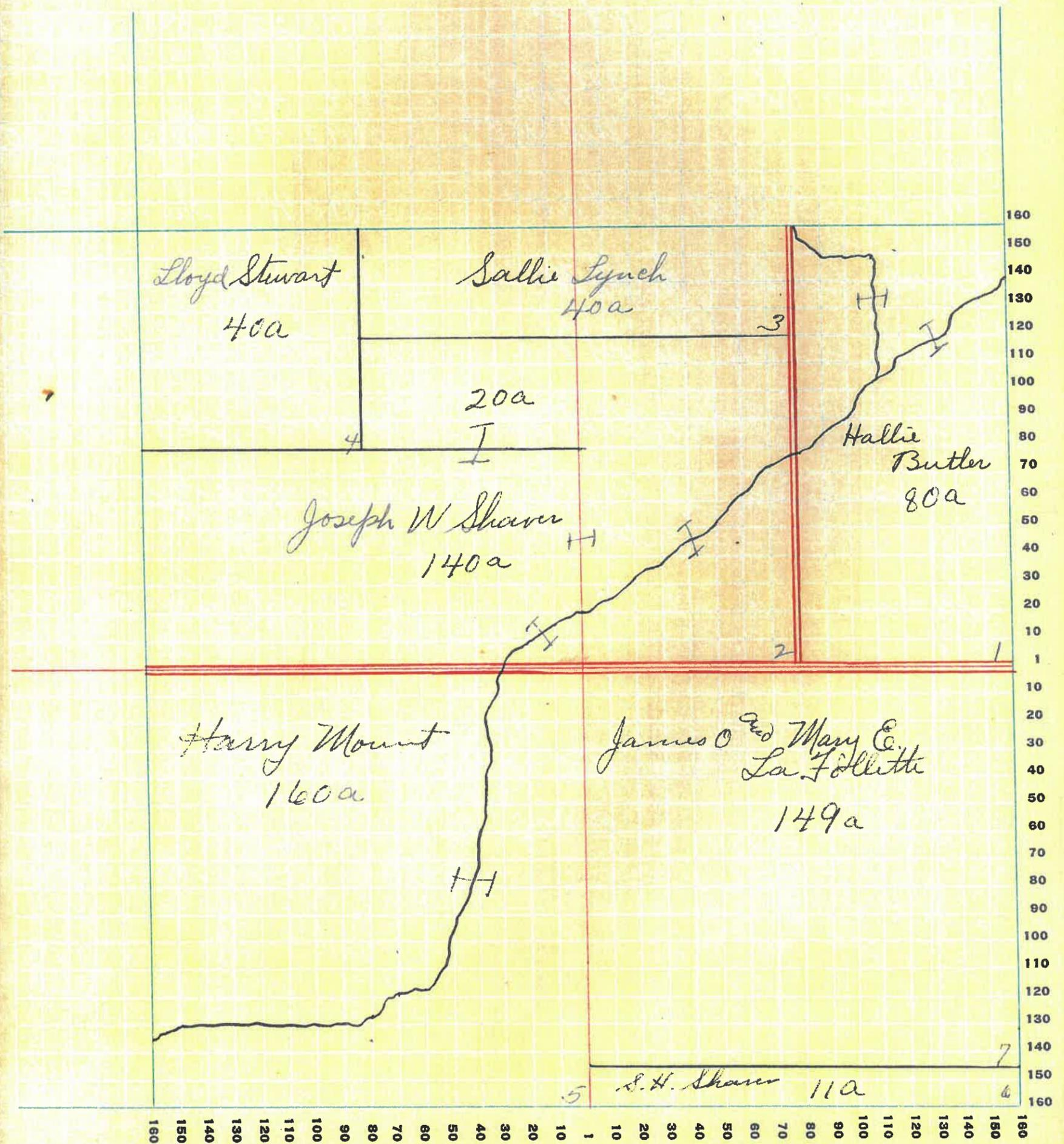
PT. WAHNE PLY. CO. PT. WAYNE, IND.

NAMES OF OWNERS	Number on Plat	DESCRIPTION	Section	Township	Range	Acres	Hundredths	Value of Lands	Value of Improve-ments	Value of Lands and Improve-ments
Butler Hallie	1	E ² NE ⁴	27	19	3	80		6000	2000	8000
Shaver Joseph	2	Pt N ² Pt NW ² NE ⁴ NW ⁴	27	19	3	139	50	11600	2000	13600
Lynch Sallie	3	NE ⁴ NW ⁴ Pt N ²	27	19	3	20		2000		2000
Stewart Lloyd	4	NW ⁴ NW ⁴	27	19	3	40		3000		3000
Mount Harry N	5	SW ⁴	27	19	3	160		11800	1200	13000
Shaver Sam H	6	Pt SE ⁴	27	19	3	11		770		770
La. Follette Jas & Mary	7	Pt SE ⁴	27	19	3	149		8600	1400	10000

SECTION No. 21

Congressional Township No. 19, R. 3

SCALE: Forty rods to an inch, or ten rods to a space, Congress Land, which is one mile square for a section.
Number of acres in this section, according to United States Survey, _____



MONTGOMERY COUNTY, INDIANA, 1928

Assessor's Plat-Book for Franklin Township No. 19

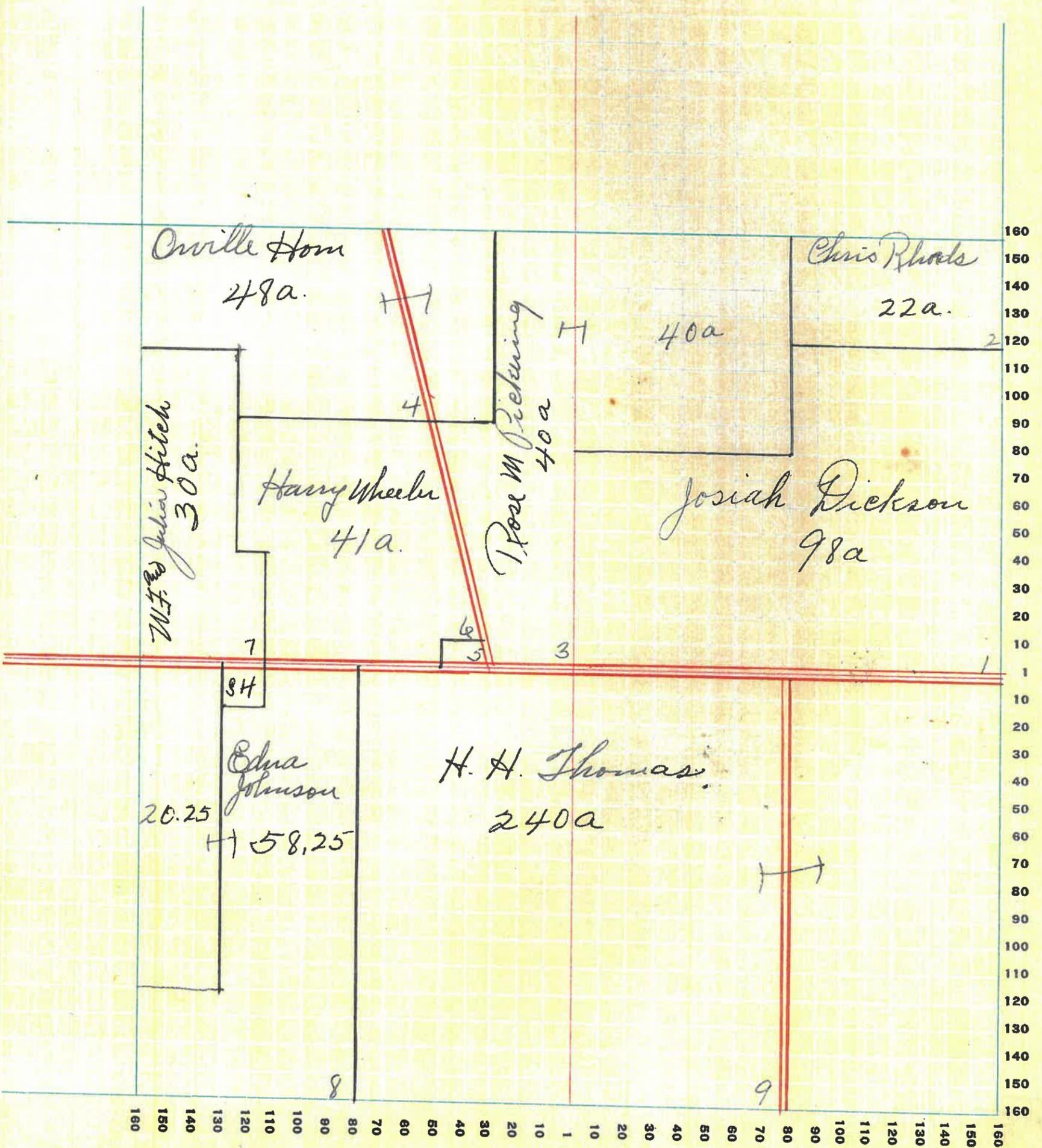
PLAT BOOKS FOR MONTGOMERY COUNTY, INDIANA

NAMES OF OWNERS	Number on Plat	DESCRIPTION	Section	Township	Range	Acres	Hundredths	Value of Lands	Value of Improvements	Value of Lands and Improvements
Dickson Josiah	1	SW ⁴ NE ⁴	28	19	3	40		6860	900	7760
		pt NE ⁴	28	19	3	58				
Rhoads Chris	2	Pt E ²	28	19	3	22		1540		1540
Pickering Rose	3	Pt NW ⁴	28	19	3	40				
		NW ⁴ NE ⁴	28	19	3	40		6000		6000
Horn James O ³ & Ida ⁴	4	Pt NW ⁴	28	19	3	48		3600	800	4400
Engle Sarah	5	pt NW ⁴	28	19	3	1		75		75
Wheeler Harry E	6	pt NW ⁴	28	19	3	41		3075	600	3675
Hitch W. F. & Julia	7	Pt W ² NW ⁴	28	19	3	30		2250	600	2850
Johnson Edna	8	Pw ² SW ⁴	28	19	3	20	25	5850		5850
		pt SW ⁴	28	19	3	58	25			
Thomas H. H	9	Pt S ²	28	19	3	240		16750	1800	18550

SECTION No. 28

Congressional Township No. 19, R. 3

SCALE: Forty rods to an inch, or ten rods to a space, Congress Land, which is one mile square for a section.
Number of acres in this section, according to United States Survey, _____



MONTGOMERY COUNTY, INDIANA, 1928

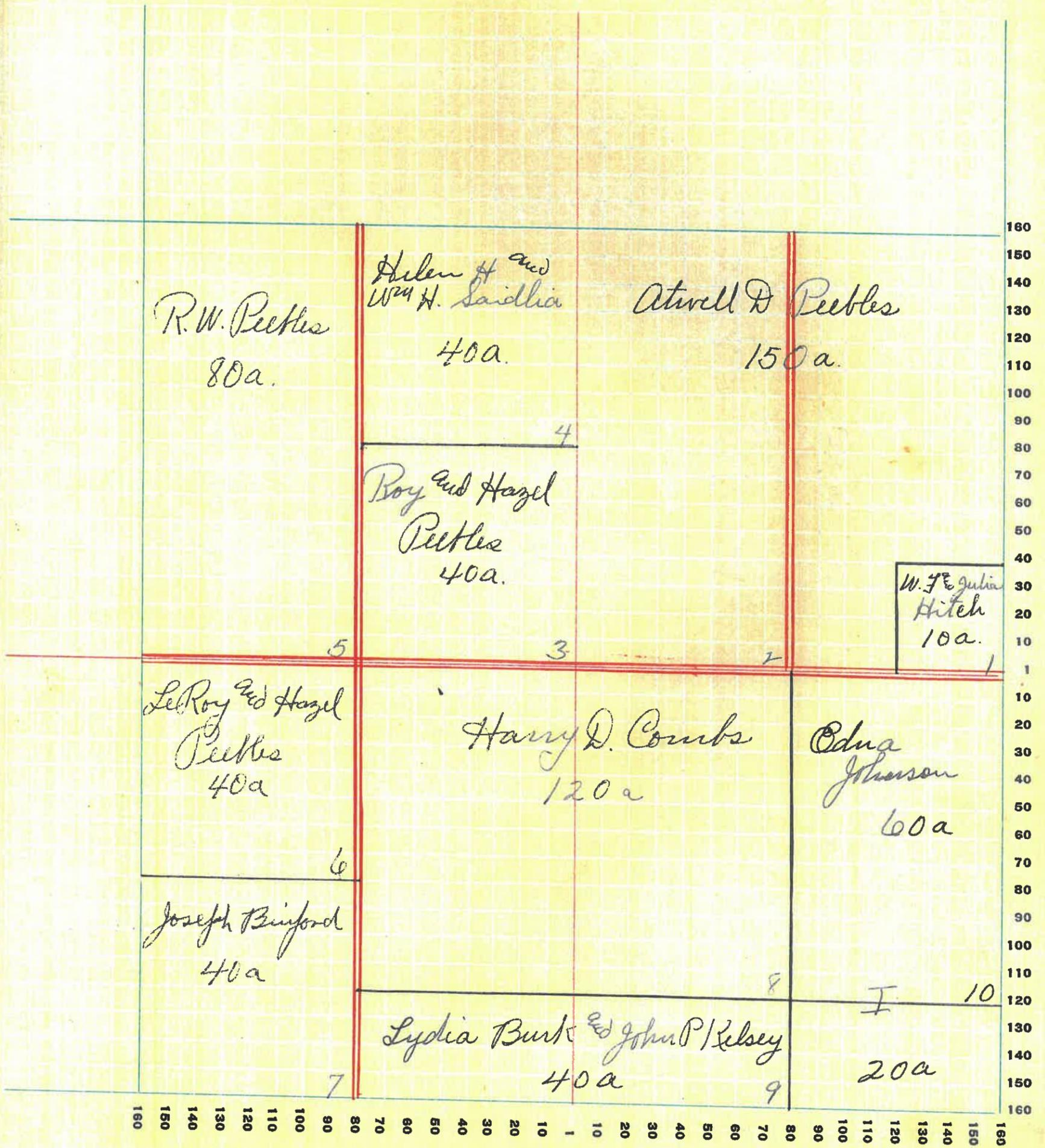
Assessor's Plat-Book for Franklin Township No. 19

NAMES OF OWNERS	Number on Plat	DESCRIPTION	Section	Township	Range	Acres	Hundredths	Value of Lands	Value of Improvements	Value of Lands and Improvements
Hitch W. F. & Julia	1	Pt NE ⁴	29	19	3	10	750		750	
Peebles Atwell D.	2	Pt NE ⁴	29	19	3	150	11250	1200	12450	
Peebles LeRoy & Hazel	3	SE ⁴ NW ⁴	29	19	3	40	2800	200	3000	
Saidia Helen H. & Wm H.	4	NE ⁴ NW ⁴	29	19	3	40	2800		2800	
Peebles R. W.	5	W ² NW ⁴	29	19	3	80	5600	1400	7000	
Peebles LeRoy & Hazel	6	NW ⁴ SW ⁴	29	19	3	40	3000	900	3900	
Binford Joseph	7	SW ⁴ SW ⁴	29	19	3	40	2800		2800	
Coombs Harry D.	8	Pt S ²	29	19	3	120	8400	1200	9600	
Burk Lydia & Kelsey John P.	9	Pt	29	19	3	40	2800		2800	
Johnson Edna	10	Pt E ² SE ⁴	29	19	3	80	5600	600	6200	

SECTION No. 29

Congressional Township No. 19, R. 3

SCALE: Forty rods to an inch, or ten rods to a space, Congress Land, which is one mile square for a section.
Number of acres in this section, according to United States Survey, _____



MONTGOMERY COUNTY, INDIANA, 1928

Assessor's Plat-Book for Franklin Township No. 19

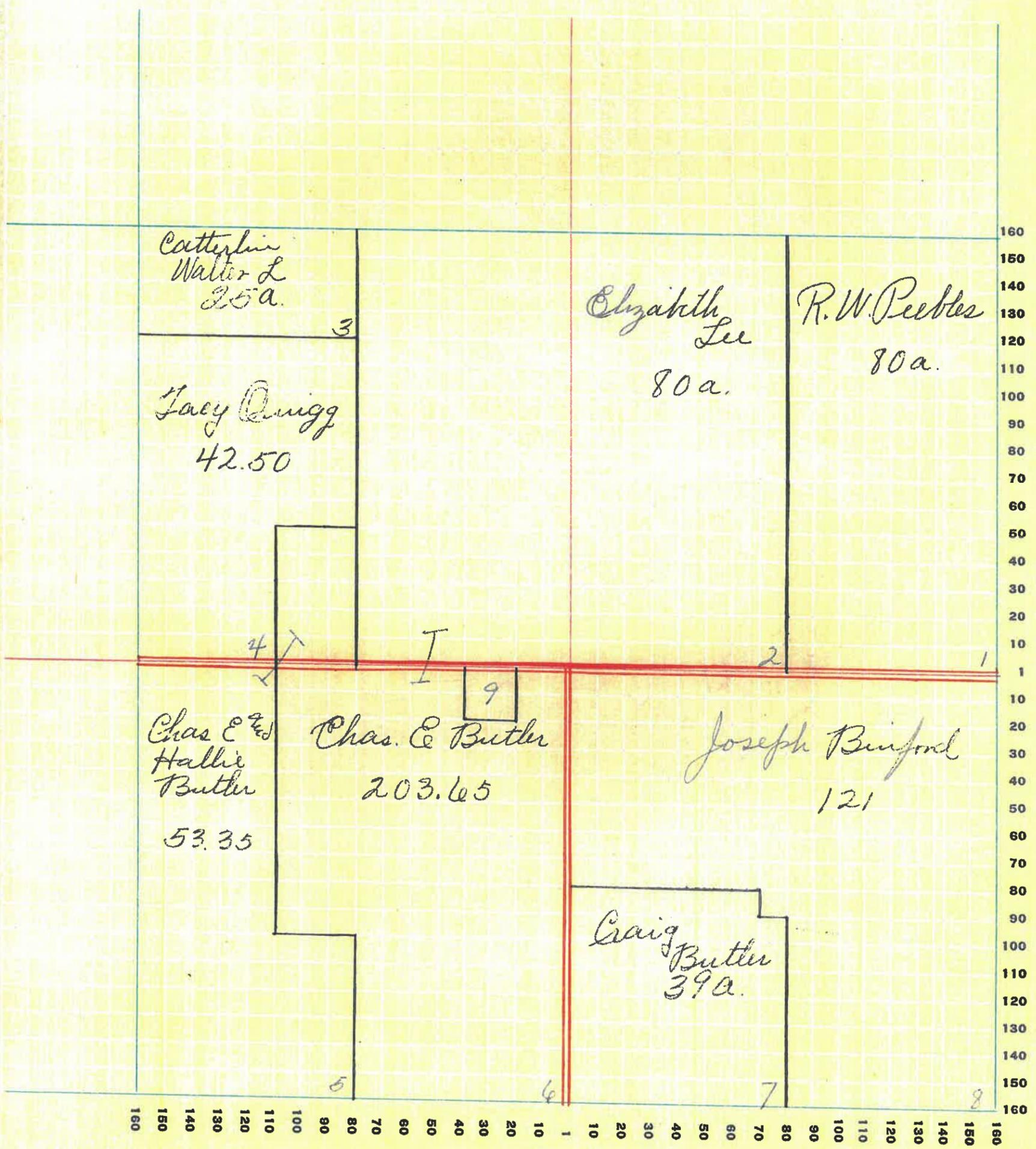
PT. WAYNE PLS. CO. FT. WAYNE, IND.

NAMES OF OWNERS	Number on Plat	DESCRIPTION	Section	Township	Range	Acres	Hundredths	Value of Lands	Value of Improvements	Value of Lands and Improvements
Rebles R. W.	1	E ² NE ⁴	30	19	3	80		5600		5600
Lee Elizabeth	2	W ² NE ⁴	30	19	3	80		5600	1000	6600
Catterlin Walter L	3	Pt NW ⁴	30	19	3	25		1750		1750
Quigg Tracy	4	Pt NW ⁴	30	19	3	42	50	2975	1300	4275
Butler Chas E ² & Hallie	5	Pt W ² SW ⁴	30	19	3	53	35	4000		4000
Butler Charles C	6	Pt	30	19	3	20	365	14250	1500	15750
Butler Craig	7	SW ⁴ SE ⁴	30	19	3	39		2730		2730
Binford Joseph	8	Pt SE ⁴	30	19	3	121		7865	1000	8865
Church	9									

SECTION No. 30

Congressional Township No. 19, R. 3

SCALE: Forty rods to an inch, or ten rods to a space, Congress Land, which is one mile square for a section.
Number of acres in this section, according to United States Survey, _____



MONTGOMERY COUNTY, INDIANA, 1928

Assessor's Plat-Book for Franklin Township No. 19

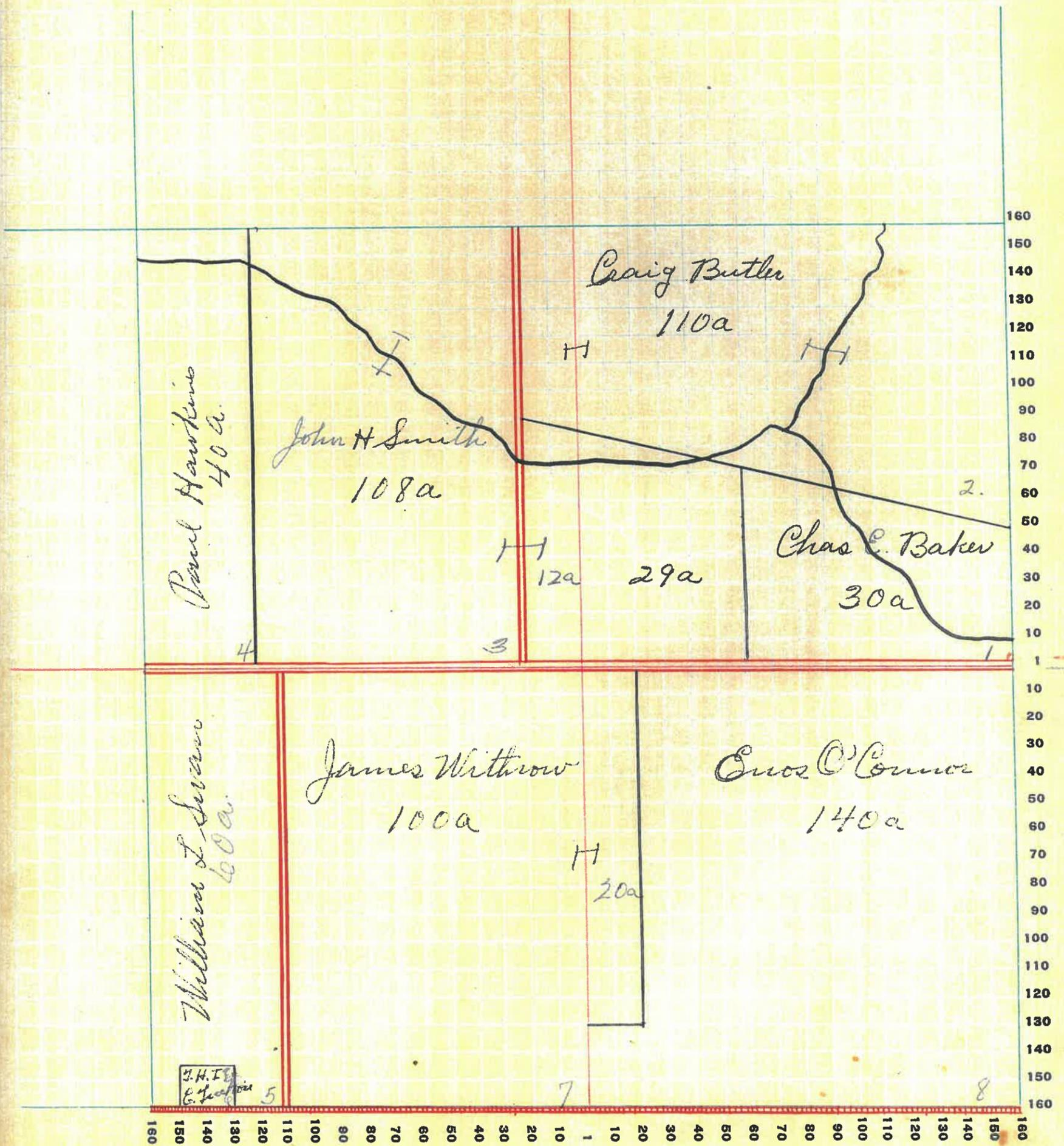
PT. WAHNE PLS. CO. PT. WAHNE, IND.

NAMES OF OWNERS	Number on Plat	DESCRIPTION	Section	Township	Range	Acres	Hundredths	Value of Lands	Value of Improvements	Value of Lands and Improvements
Baker Chas E	1	Pt NE ⁴	31	19	3	30		1050	300	1350
Butler Craig B	2	Pt NE ⁴	31	19	3	110		7700	800	8500
Smith John H	3	Pt NE ⁴	31	19	3	60		8630	1000	9630
		Pt NW ⁴				48				
		Pt N ²				41				
Hawkins Paul	4	N ² W ² NW ⁴	31	19	3	40		2800		2800
Swan William L	5	Pt W ² SW ⁴	31	19	3	60		4200	300	4500
Withrow James	7	Pt SW ⁴	31	19	3	100		9000	600	9600
		Pt W ² SE ⁴				20				
The J. H. J. Co Tractor	6		31	19	3					
O'Connor Oros	8	Pt SE ⁴	31	19	3	140		9800	1300	11100

SECTION No. 31

Congressional Township No. 19, R. 3

SCALE: Forty rods to an inch, or ten rods to a space, Congress Land, which is one mile square for a section.
Number of acres in this section, according to United States Survey, _____



MONTGOMERY COUNTY, INDIANA, 1928

Assessor's Plat-Book for Franklin

Township No. 19

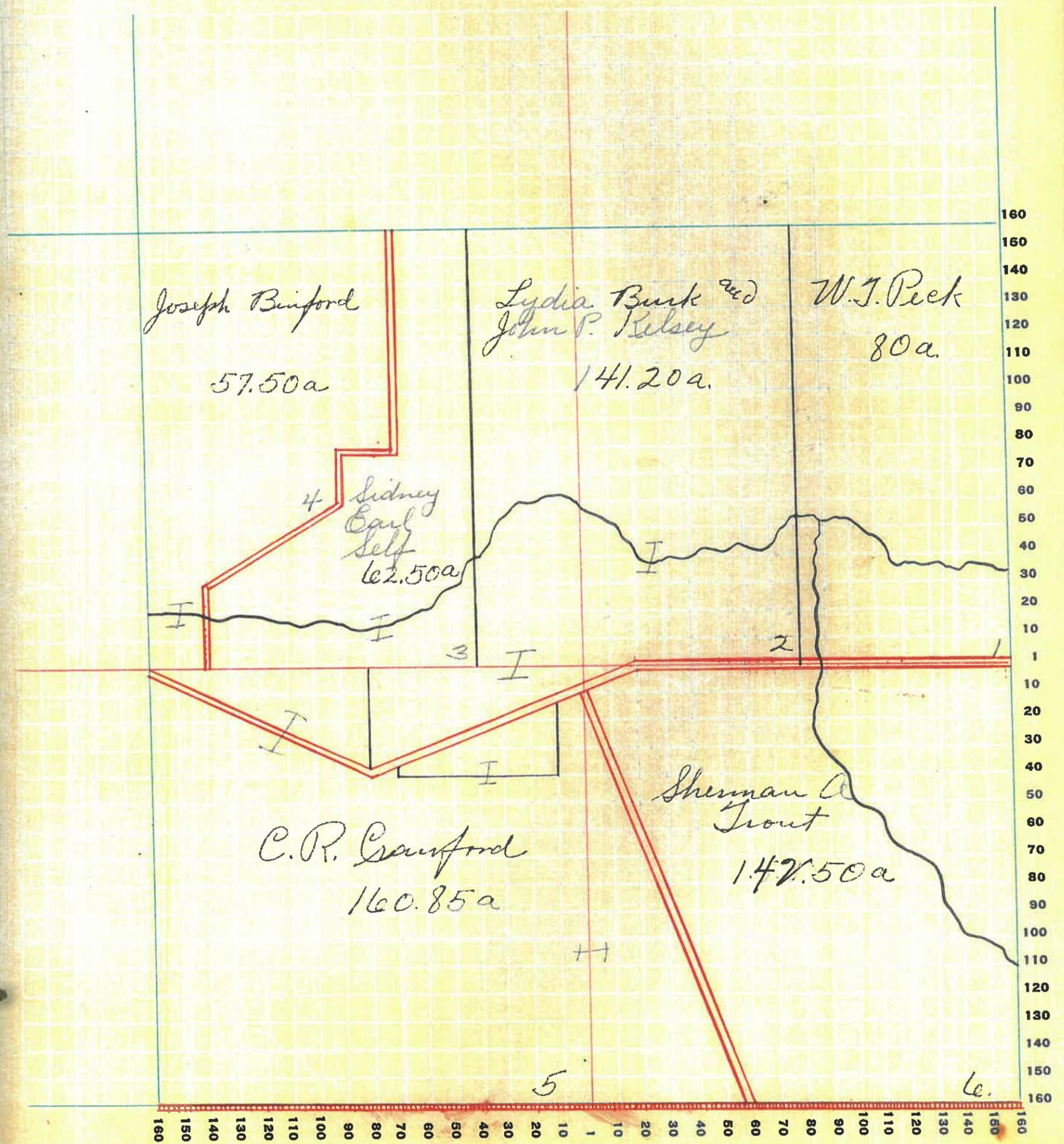
PT. WAYNE FIG. CO. PT. WAYNE, IND.

NAMES OF OWNERS	Number on Plat	DESCRIPTION	Section	Township	Range	Acres	Hundredths	Value of Lands	Value of Improvements	Value of Lands and Improvements
Peck W. J.	1	C ² NE ⁴	32	19	3	80	4800	1500	6300	
Bark Lydia ^{2d} Kelsey John P	2	PT NE ²	32	19	3	141	2070	500	7850	
Self Sidney Carl	3	PT NW ⁴	32	19	3	62	5037	200	4320	
Bainford Joseph	4	PT NW ⁴	32	19	3	57	5034		3450	
Cranford C. R.	5	SW ⁴	32	19	3	160	8510	465	11565	
Trout Sherman A	6	PT SE ⁴	32	19	3	142	5911	400	14900	

SECTION No. 32

Congressional Township No. 19, R. 3

SCALE: Forty rods to an inch, or ten rods to a space, Congress Land, which is one mile square for a section.
Number of acres in this section, according to United States Survey, _____



MONTGOMERY COUNTY, INDIANA, 1928

Assessor's Plat-Book for Franklin Township No. 19

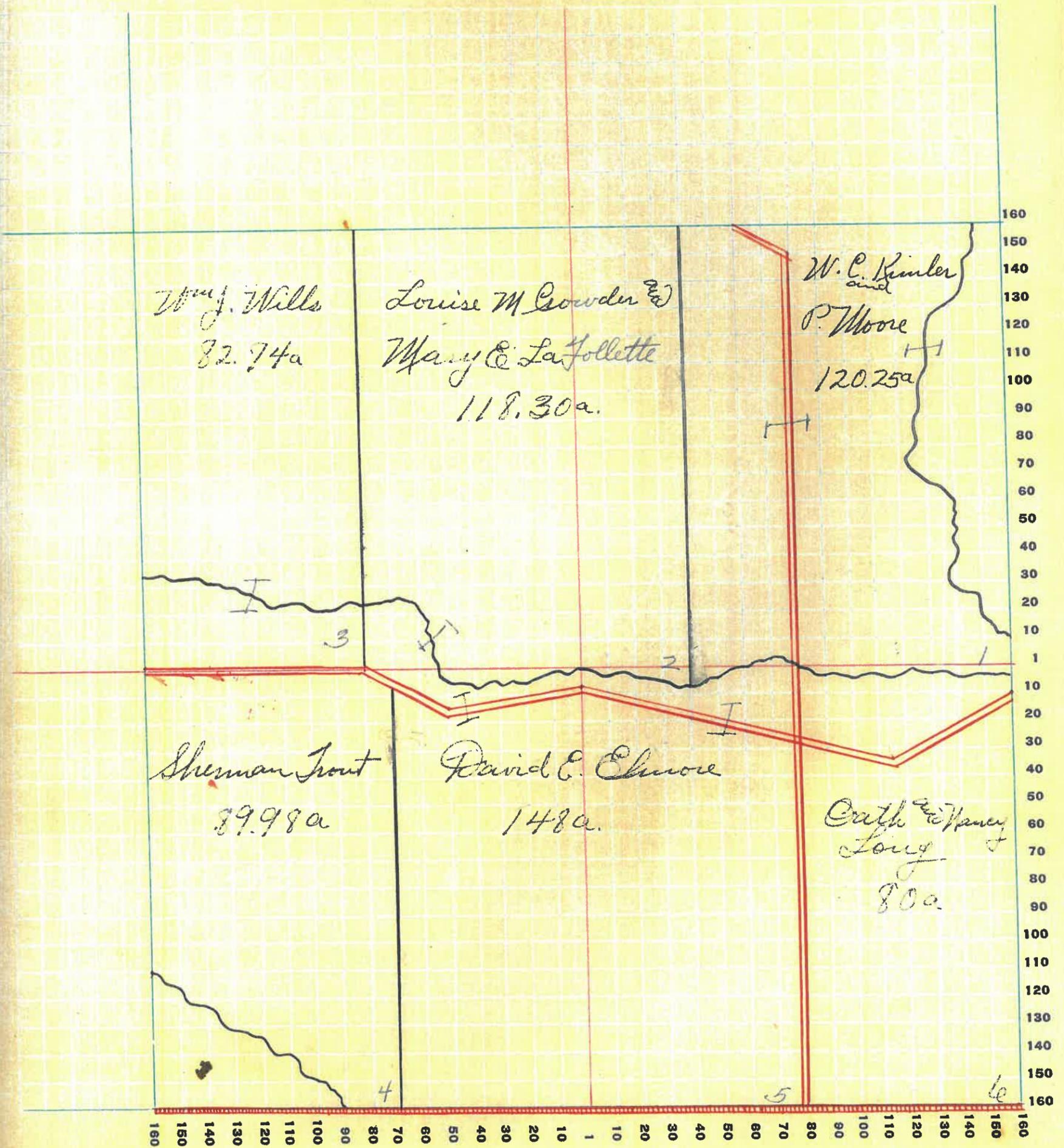
PT. MAPLE PLS. CO. FT. WAYNE, IND.

NAMES OF OWNERS	Number on Plat	DESCRIPTION	Section	Township	Range	Acres	Hundredths	Value of Lands	Value of Improvements	Value of Lands and Improvements
Kimber Walter C ^{and} Moore Phoebe	1	pt NE ⁴	33	19	3	120.25	7200	800	8000	
Crocker Louise ^{and} LaFollette Mary	2	pt E ²	33	19	3	118	305900	700	6600	
Wills W ^{rs} J	3	pt W ² NW ⁴ pt W ² pt W ² pt W ² NW ⁴	33	19	3	76	67 2 62 10	354400	800	5200
Trout Sherman	4	pt SW ⁴	33	19	3	89	987200		7200	
Cluon David C	5	pt SE ⁴	33	19	3	148	491100	1400	12500	
Long Oath ^{and} Nancy	6	E ² SE ⁴	33	19	3	80	5600	600	6200	

SECTION No. 33

Congressional Township No. 19, R. 3

SCALE: Forty rods to an inch, or ten rods to a space, Congress Land, which is one mile square for a section.
Number of acres in this section, according to United States Survey, _____



MONTGOMERY COUNTY, INDIANA, 1928

Assessor's Plat-Book for Franklin Township No. 19

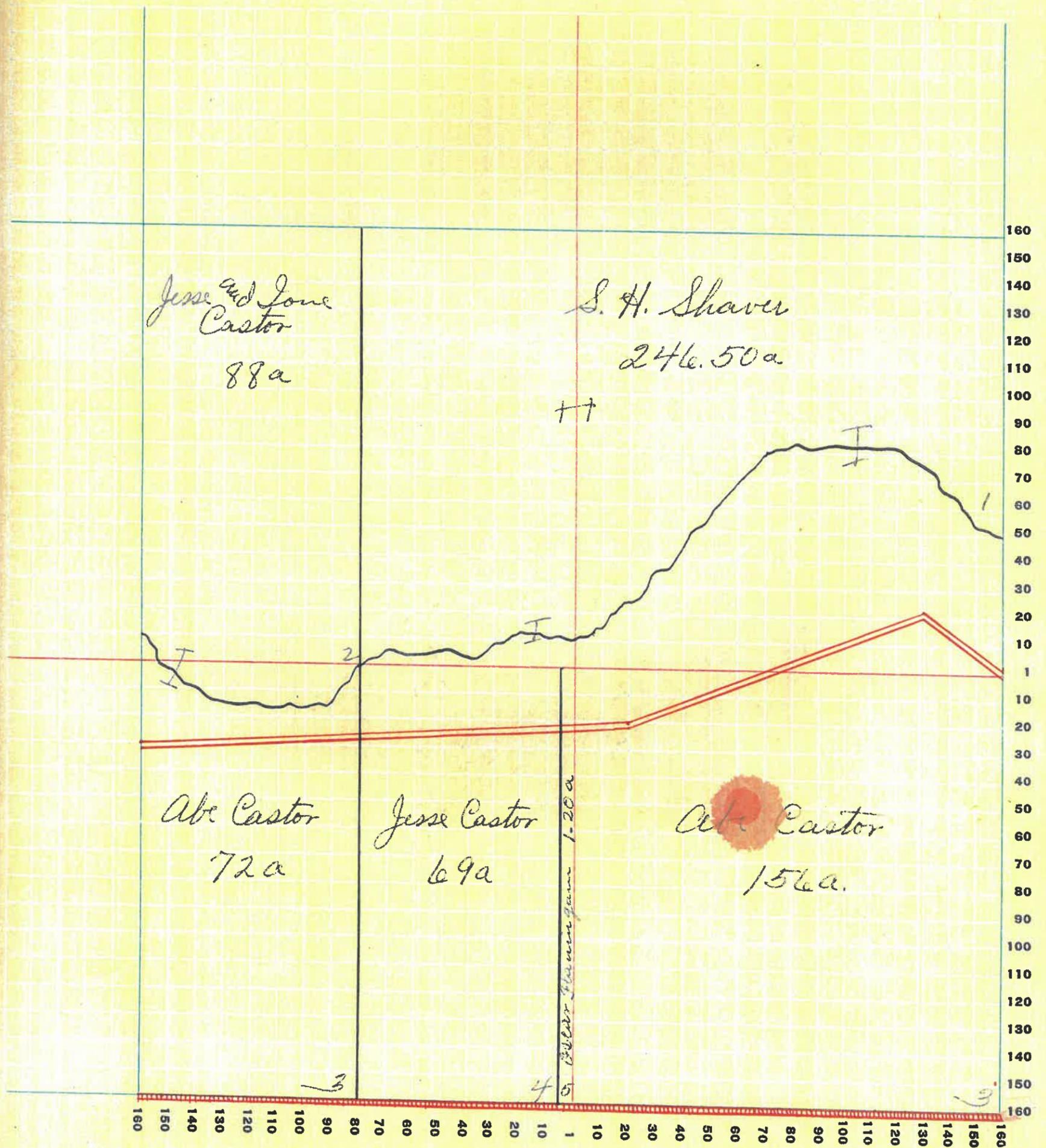
PT. WAHNE PTO. CO. FT. WAYNE, IND.

NAMES OF OWNERS	Number on Plat	DESCRIPTION	Section	Township	Range	Acres	Hundredths	Value of Lands	Value of Improvements	Value of Lands and Improvements
Shaver S. H.	1	pt	34	19	3	246	50	17220	3500	20720
Castor Jesse ^{Ed} Lowe	2	PTW ²	34	19	3	88		6160		6160
Castor Abe	3	pt	34	19	3	72				
		pt E ²	34	19	3	156		15960	4040	20000
Castor Jesse	4	pt SW ⁴	34	19	3	69		4830	600	5430
Hannigan Oscar	5	PTSW ⁴	34	19	3	1	20	70		70

SECTION No. 34

Congressional Township No. 19, R. 3

SCALE: Forty rods to an inch, or ten rods to a space, Congress Land, which is one mile square for a section.
Number of acres in this section, according to United States Survey, _____



MONTGOMERY COUNTY, INDIANA, 1928

Assessor's Plat-Book for Franklin

Township No. 19

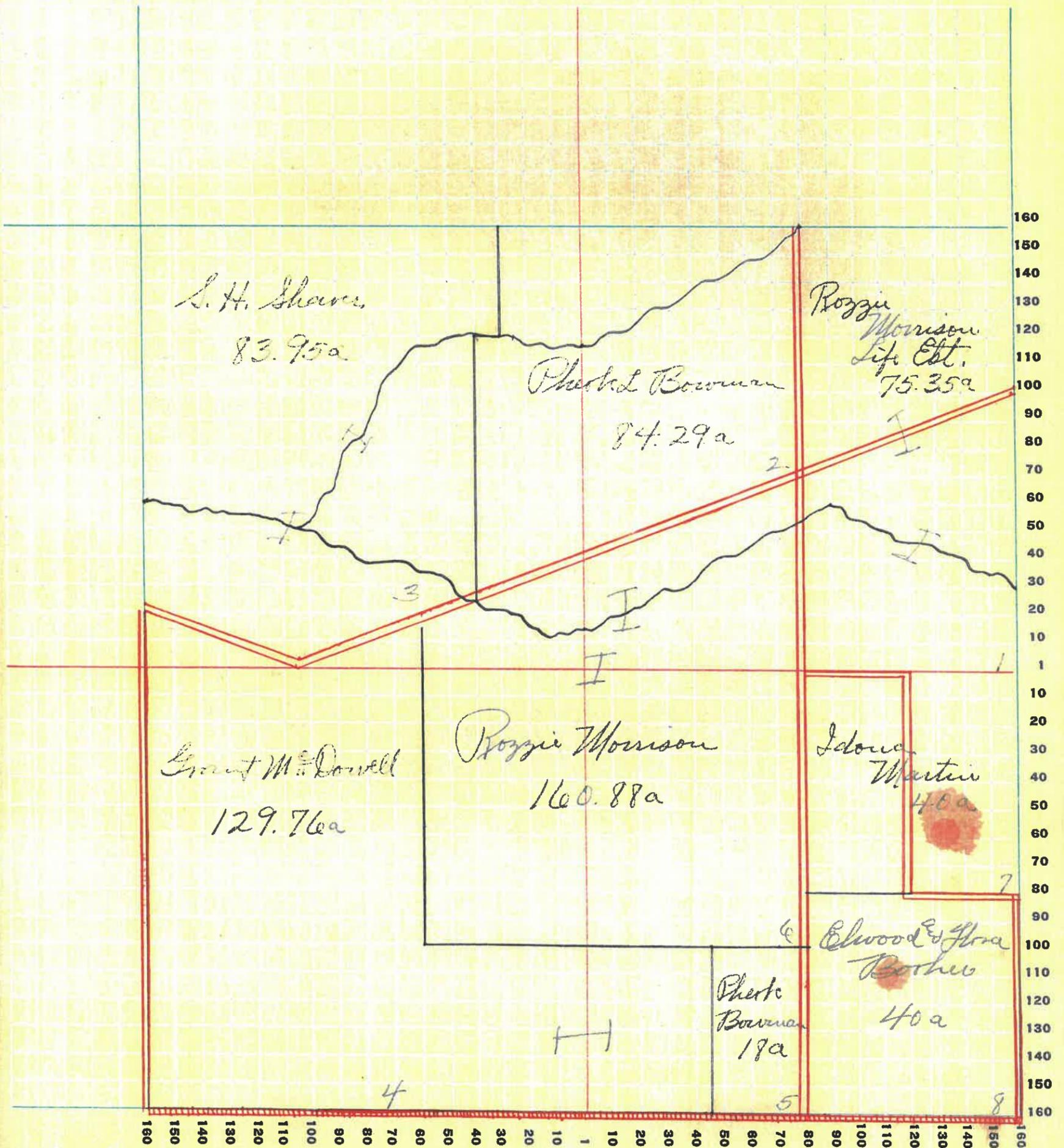
PT. WAYNE PLS. CO. FT. WAYNE, IND.

NAMES OF OWNERS	Number on Plat	DESCRIPTION	Section	Township	Range	Acres	Hundredths	Value of Lands	Value of Improvements	Value of Lands and Improvements
Morrison Roggins Lf. Est.	1	Pt E ² NE ⁴	35	19	3	75	35	5250		5250
Bowman Phock L	2	Pt	35	19	3	74	29	5880	300	6180
Shaver S. H.	3	Pt NW ⁴	35	19	3	83	95	5040		5040
M ^{rs} . Dowell Grant	4	Pt W ²	35	19	3	129	74	9100	1600	10700
Bowman Phock	5	Pt SE ⁴	35	19	3	18		1080		1080
Morrison Roggins	6	Pt	35	19	3	160	77	10465	700	11165
Martin Selena	7	NE ⁴ SE ⁴	35	19	3	40		2000	500	2500
Borher Elwood ²⁰ Flora	8	Pt SE ⁴	35	19	3	40		2400		2400

SECTION No. 35

Congressional Township No. 19, R. 9

SCALE: Forty rods to an inch, or ten rods to a space, Congress Land, which is one mile square for a section.
Number of acres in this section, according to United States Survey, _____



MONTGOMERY COUNTY, INDIANA, 1928

Assessor's Plat-Book for Franklin Township No. 19

PT. WAYNE PLS. OS. PT. WAYNE, IND.

NAMES OF OWNERS	Number on Plat	DESCRIPTION	Section	Township	Range	Acres	Hundredths	Value of Lands	Value of Improvements	Value of Lands and Improvements
Patterson Oscar C.	1	Pt E N. 7 E 4	36	19	3	70	16	4900	900	5800
Cain Jacob E.	2	Pt E 2 N E 4	36	19	3	1	54	120	250	370
Kiplinger Charlotte	3	Pt N E 4	36	19	3	77		5390	600	5990
Hutton Abbie & Olin Knox Mary	4	Pt E 2 N W 4	36	19	3	79		5530	900	6430
Monison Bessie	5	N 2 N W 4	36	19	3	75	93	5320	1000	6320
Hardy-Ryan atchaf Co	6	N 2 S W 4	36	19	3	80		5200		5200
Patterson Thomas L	7	E 2 S W 4	36	19	3	80		4000	700	4700
Fisk Eva J.	8	N 2 S E 4	36	19	3	80		5200	800	6000
Claver Alfred J & Matel	9	E 2 S E 4	36	19	3	80		5600	500	6100
Schick School House	10									
Schick Cemetery	11									

MONTGOMERY COUNTY, INDIANA, 1928

Assessor's Plat-Book for Franklin Township No. 20


W. WAYNE PIER. CO. FT. WAYNE, IND.

NAMES OF OWNERS	Number on Plat	DESCRIPTION	Section	Township	Range	Acres	Hundredths	Value of Lands	Value of Improvements	Value of Lands and Improvements
Coleman Marshall	1	Pt E ² S E ⁴	25	20	3	10		500		500
Woody Elwood Life Estate	2	Pt	25	20	3	2	70	150		150
Hannigan Samuel	3	Pt S ²	25	20	3	23	25	1165		1165

SECTION No. 25

Congressional Township No. 20, R. 8

SCALE: Forty rods to an inch, or ten rods to a space, Congress Land, which is one mile square for a section.
Number of acres in this section, according to United States Survey, _____



MONTGOMERY COUNTY, INDIANA, 1928

Assessor's Plat-Book for Franklin Township No. 20

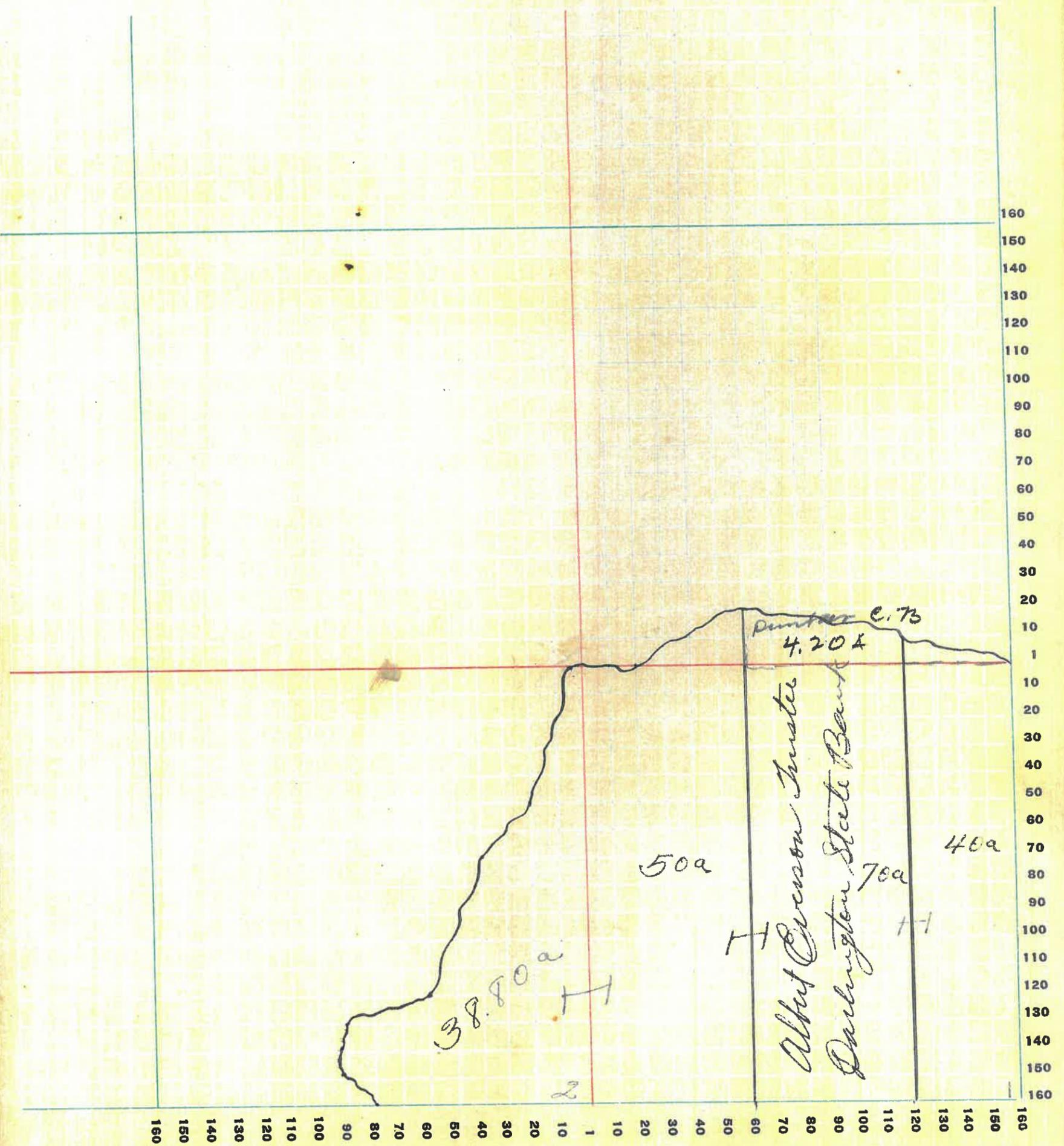
T. WAHREY & CO., FT. WAYNE, IND.

NAMES OF OWNERS	Number on Plat	DESCRIPTION	Section	Township	Range	Acres	Hundredths	Value of Lands	Value of Improvements	Value of Lands and Improvements
Everson Albert Trustee of Darlington State Bank	1	Pt SE 4	34	20	3	40				
		pt N 2	34	20	3	50				
		pt SE 4	34	20	3	70	8000	1200	9200	
Everson Albert Trustee of Darlington State Bank	2	pt SW 4	34	20	3	38	80	1365		1365

SECTION No. 34

Congressional Township No. 20, R. 3

SCALE: Forty rods to an inch, or ten rods to a space, Congress Land, which is one mile square for a section.
Number of acres in this section, according to United States Survey, _____



MONTGOMERY COUNTY, INDIANA, 1928

Assessor's Plat-Book for Franklin

Township No. 20

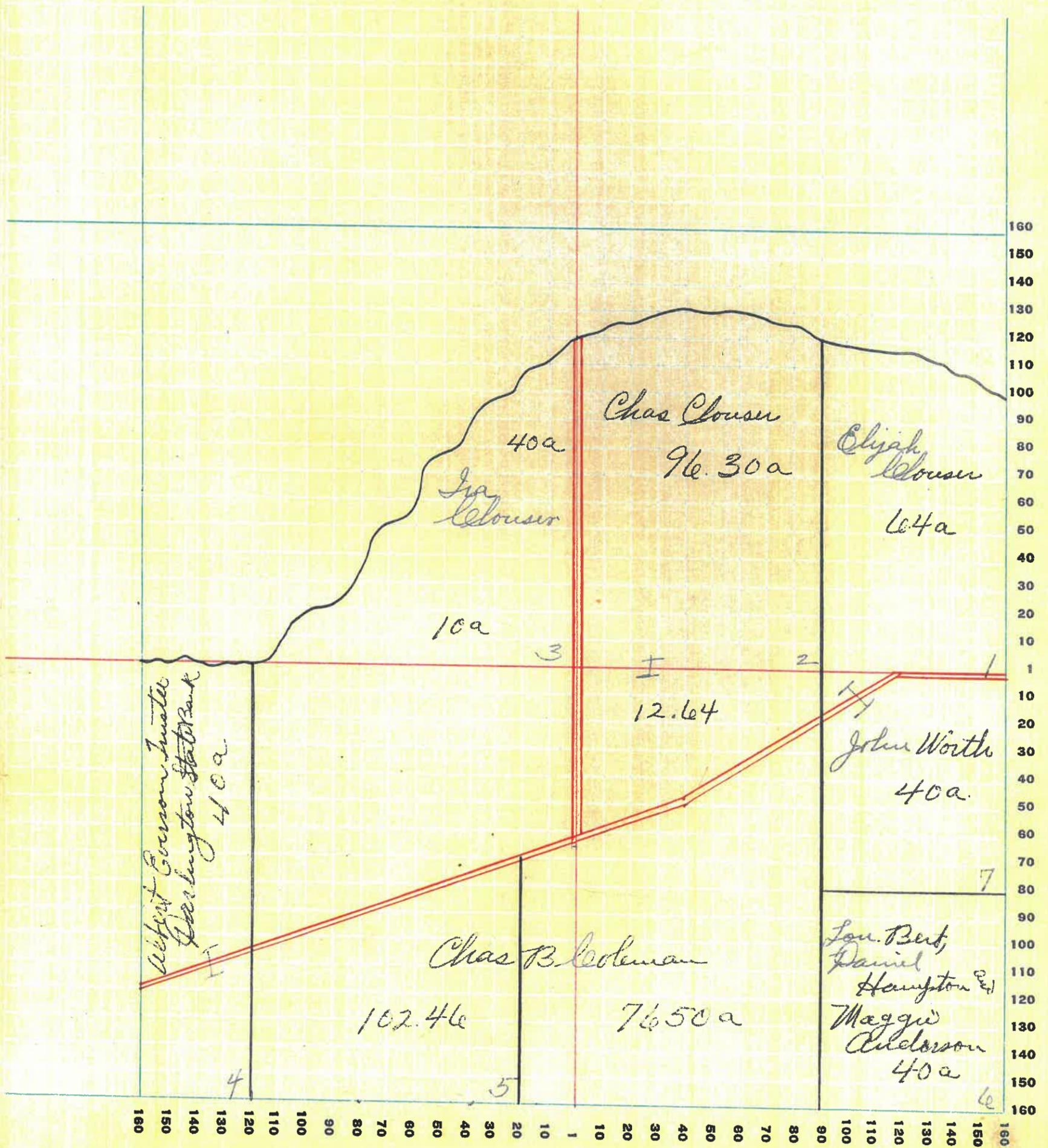
PT. WAHNE PR. CO. PT. WAHNE, IND.

NAMES OF OWNERS	Number on Plat	DESCRIPTION	Section	Township	Range	Acres	Hundredths	Value of Lands	Value of Improvements	Value of Lands and Improvements
Blouser Elijah	1	Pt NE ⁴	35	20	3	64		4160	900	5060
Blouser Chas.	2	Pt S ²	35	20	3	66	54			
		Pt NE ⁴	35	20	3	30		5000	800	5800
Blouser Ira	3	Pt NW ⁴	35	20	3	40		1600		1600
		Pt NW ⁴	35	20	3	10		400		400
Everson Albert Justice Darlington State Bank	4	W ² W ² SW ⁴	35	20	3	40		2400		2400
Coleman Chas B.	5	Pt	35	20	3	162		465000	600	5600
		Pt SE ⁴	35	20	3	76		505600	800	6400
Hampton Len, Dan, Bert Anderson Maggie	6	Pt SE ⁴	35	20	3	39				
		Pt SE ⁴ SE ⁴	35	20	3	1		2800	200	3000
Worth John	7	Pt NE ⁴ SE ⁴	35	20	3	40		3200	1000	4200

SECTION No. 35

Congressional Township No. 20, R. 3

SCALE: Forty rods to an inch, or ten rods to a space, Congress Land, which is one mile square for a section.
Number of acres in this section, according to United States Survey, _____



MONTGOMERY COUNTY, INDIANA, 1928

Assessor's Plat-Book for Franklin Township No. 20

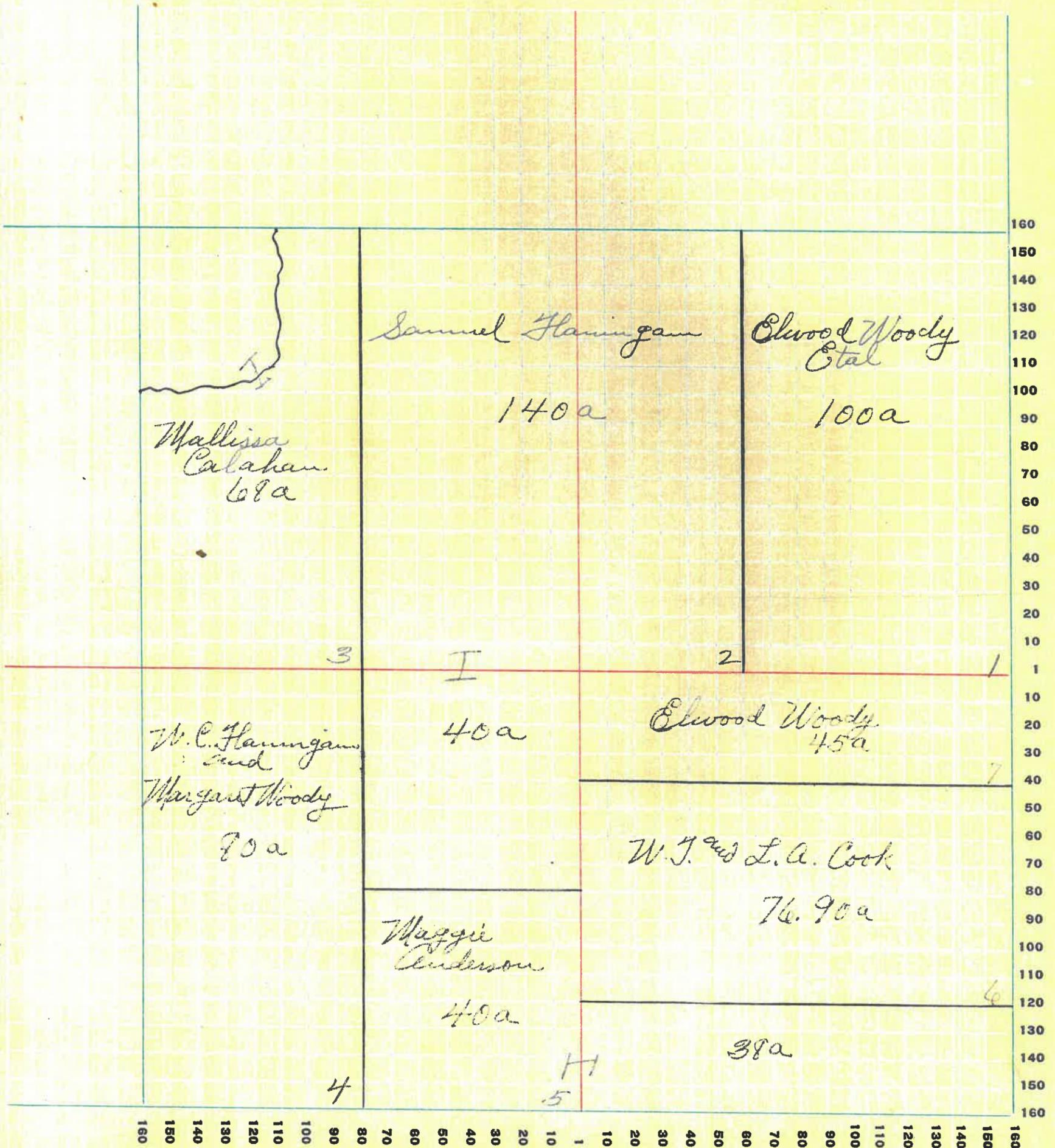
PT. WAYNE CO. PT. WAYNE, IND.

NAMES OF OWNERS	Number of Plat	DESCRIPTION	Section	Township	Range	Acres	Hundredths	Value of Lands	Value of Improvements	Value of Lands and Improvements
Woody Clwood Etal	1	Pt NE ⁴	36	20	3	100		7500	1500	9000
Hanningam Sam	2	Pt	36	20	3	180		13500	1700	15200
Callahan Malissa	3	Pt NW ⁴	36	20	3	68		4560	800	5360
Hanningam W.C. and Woody Margant	4	W ² SW ⁴	36	20	3	80		6000	1000	7000
Anderson Maggie	5	SE ⁴ SW ⁴	36	20	3	40		3200		3200
		Pt SE ⁴	36	20	3	38		3040		3040
Cook WJ ^{and} L.A	6	Pt SE ⁴	36	20	3	76	90	6160	1000	7160
Woody Clwood	7	Pt SE ⁴	36	20	3	45		3600	500	4100

SECTION No. 36

Congressional Township No. 20, R. 3

SCALE: Forty rods to an inch, or ten rods to a space, Congress Land, which is one mile square for a section.
Number of acres in this section, according to United States Survey, _____



MONTGOMERY COUNTY, INDIANA, 1928

Assessor's Plat-Book for Franklin

Township No. 19

PT. MAPS PLS. CO. FT. WAYNE, IND.

NAMES OF OWNERS	Number on Plat	DESCRIPTION	Section	Township	Range	Acres	Hundredths	Value of Lands	Value of Improvements	Value of Lands and Improvements
Riggins Ollie		Lanes add	1							
			2					150	150	300
			29							
			30							
Walton Paul M		Lanes	9					40	200	240
Lewis Chas ^{2d} & Nellie		Lanes pt	3					40	140	180
La. Follette W. K		cars	10					40	320	360
		O.P.	3					40	160	200
		Lanes	27					30		30
Jones Ira		Lanes	3					70	130	200
			26							
Whitesell Alonzo ^{2d} & Evaline		Lane add pt	19					50	50	100
Hunter George			20							
		Op pt	7							
		pt	8					50	200	250
		woods	18					25		25
			9							
K & P #279		Lanes	17					25		25
		Lanes	25					80	80	160
		Lanes	2					40	360	400
White Rebecca		Op.	11							
		Lanes	11					50	175	225
Whitesell Rosa			18							
		Lane	19					40	125	165
Linn Raymond			20							
		Woods	5-6-7					100		100
M ^{rs} Cafferty Edith		Lanes	11-12-13-14-15					40	800	840
			16-17-18					140	80	220
		Woods	21-22					80	200	280
Stockton Charles ^{1st} & Anna		Woods	25					25	40	65
Darrough Chas ^{2d} & Mary		Lanes	8					40	225	265
White Roy ^{2d} & Deloras		Woods	20					40	140	180
Jones Rebecca		Wood pt	25					40	160	200
La. Follette Charles		Sdale pt	25					100	400	500
M ^{rs} Celson Alex		Woods	24					40	100	140

SECTION No. *Shannondale*

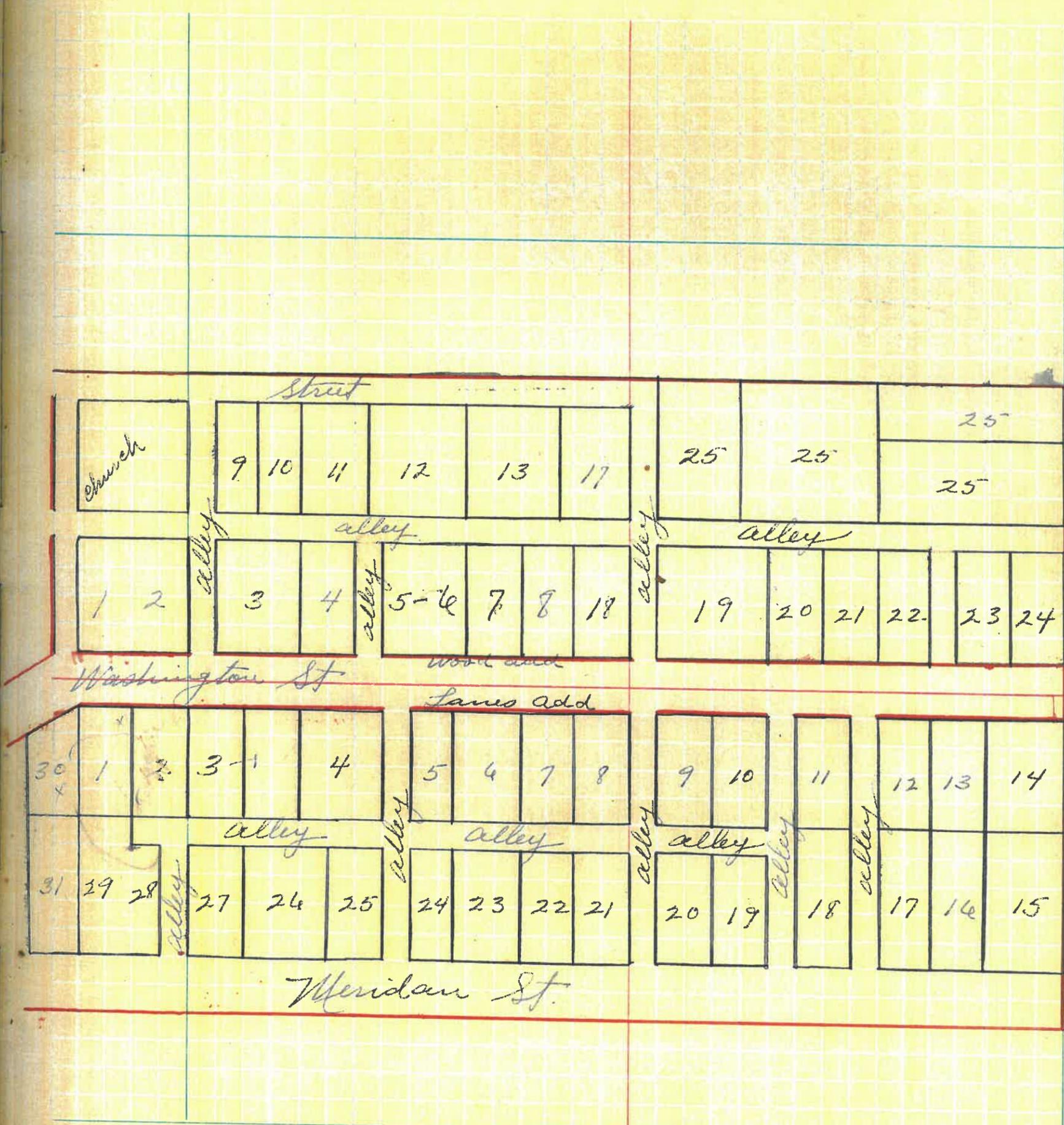
Congressional Township No. 19, R. 3

SCALE: Forty rods to an inch, or ten rods to a space, Congress Land, which is one mile square for a section.
 Number of acres in this section, according to United States Survey, _____

line of
ids and
provements

0
10
20
30
40
50
60
70
80
90
100
110
120
130
140
150
160

160
150
140
130
120
110
100
90
80
70
60
50
40
30
20
10
1
10
20
30
40
50
60
70
80
90
100
110
120
130
140
150
160



MONTGOMERY COUNTY, INDIANA, 1928

Assessor's Plat-Book for Franklin Township No. 19

PT. WAYNE PLS. CO. FT. WAYNE, IND.

NAMES OF OWNERS	Number on Plat	DESCRIPTION	Section	Township	Range	Acres	Hundredths	Value of Lands	Value of Improvements	Value of Lands and Improvements
Izzard Hugh W		Wood	4-10-11-12-13-3					170	330	500
McLafferty C. M.		Woods	2					40	130	170
Ragdale Flora		Woods	1					100	250	350
Young W. Lee		O.P. pt	3-28-29					30 100	200 700	\$25
Johnson W. B. & M. J.		O.P. S'date	21-22-23-24					120	80	200
Raugh Mary A		O.P. S'date	23					40	80	120
Cain Jack E		O.P. S'date	1					40	400	440
Jagrus The E.P. Co.		Lanes	4					60	130	190
Edward Wood Bryant Chester		Lanes	5-6-7					120	225	345
J. O. F.		Woods	1					50	400	450

